

Street	Wd	Prec	Dist l	PWD	Zip	Street	Wd	Prec	Dist	PWD	Zip
<b>*A Street,</b> H.P., Private way, from 33 Fulton Street to 1406 Hyde Park Avenue.	18	18	5	8	02136	Adair Road, Bri., Public way, from 387 Faneuil Street to approximately 528 feet northeasterly.	22	7	9	4	02135
A Street, S.B., Public way, from 347 Congress Street to between 200 and 220 Dorchester Avenue. 1 - 121, 2 - 130	6	1	2	5	02127	Adams Park, W.R. Note; see Irving W. Adams Park.	22	,	,	-	02133
123 - 331, 132 - 330 Abbot Street, Dor., Public way, from 798	6	1	2	5	02210	Adams Place, S.B., Private way, from 346 E Street to northwesterly.	6	3	2	5	02127
Blue Hill Avenue to opposite 214 Harvard Street. 1 - 35	14	9	4	3	02124	Adams Street, Chsn., Public way, from Lowney Way to 61 Winthrop Street. 1 - 27, 2 - 12 14 - 28	2 2	3 1	1 1	1 1	02129 02129
2 - 36 <b>Abbotsford Street,</b> Rox., Public way, from 108 Crawford Street to 340 Walnut Avenue.	14 12	7	4	3	02124	Adams Street, Dor., Public way, from 339 Bowdoin Street at Eaton Square to 500 Gallivan Boulevard and after an interval,					
Abby Road, Bri., Public way, from 64 Waverly Street to approximately 275 feet southwesterly.	22	5	, 9	4	02121	from 429 Gallivan Boulevard to the Boston and Milton Boundary Line. 1 - 55 2 - 80	15 15	3 4	3 3	3 3	02122 02122
<b>Aberdeen Street,</b> B.P., Public way, from 857 Beacon Street to approximately 376 feet southeasterly at the M.B.T.A. Railroad.	21	1	8	1	02215	59 - 195, 84 - 208 199 - 241, 224 - 256 210 - 222 260 - 396	15 15 15 16	9 8 6 2	3 3 3 3	3 3/7 3 7	02122 02122 02122 02122
Acacia Road, W.R., Public way, from Ansonia Road to 2231 Centre Street.	20	5	6	6	02132	261 - 377 379 - 447, 400 - 496 457 - 531 498 - 628	16 16 16 16	1 5 4 7	3 3 3 3	7 7 7 7	02122 02122 02122 02122
*Academic Way, Bri., Private way, from North Harvard Street to Science Drive.	22	1	9	4	02134	537 - 629 630 - 792	16 16	6 9	3 3	7 7	02122 02122
Academy Court, Rox., Public way, from Academy Road to approximately 150 feet northerly.	11	2	7	10	02119	631 - 769 775 - 1001, 852 - 1040 1041 - 1251, 1044 - 1252	16 16 17	8 11 13	3 3 3	7 7 7	02122 02124 02124
Academy Road, Rox., Public way, from opposite 1647 Columbus Avenue to approximately 640 feet southeasterly.	11	2	7	10	02119	*Adams Street, H.P., Private way, from 1426 River Street to southeasterly. Adams Street, Rox., Public way, from	18	19	5	8	02136
Academy Terrace, Rox., Public way, from Academy Road to approximately 150 feet northerly.	11	2	7	10	02119	opposite 19 Forest Street to Keegan Street. 1 - 77, 2 - 40 54 - 70	8 8	3 7	7 7	10 10	02119 02119
Academy Hill Road, Bri., from 344 Wash- ington Street to southwest of William						*Adams Terrace, Dor., Private way, from 393 Adams Street to northwesterly.	16	5	3	7	02122
Jackson Avenue. Public way, from 344 Washington Street to approximately 48 feet southwest of						Adamson Street, Bri., Public way, from 163 Everett Street to 60 Franklin Street.	22	2	9	4	02134
Rushmore Street. *Private way, from the end of the public way to southwest of William Jackson Avenue.						Adanac Terrace, Dor., Public way, from 266 Ashmont Street to approximately 213 feet northwesterly.	16	6	3	7	02124
1 - 23, 2 - 52 64 - 112 65 - 127, 124 - 136	22 21 22	3 13 9	9 9 9	4 4 4	02135 02135 02135	Addington Road, W.R., Public way, from 657 La Grange Street at Vermont Street to approximately 132 feet northwest of Bonair Street.	20	17	6	6	02132
Acadia Street, S.B., Public way, from 853 East First Street to 832 East Second Street.	6	7	2	5	02127	Addison Street, E.B., Public way, from 830 Saratoga Street to William F. McClellan	20	17	0	0	02132
*Achorn Circle, W.R., Private way, from 53 South Street to southwesterly.	19	9	6	2	02130	Highway. Adelaide Street, W.R., Public way, from 27	1	11	1	9	02128
Ackley Place, W.R., Public way, from 3275 Washington Street to approximately 215 feet northwesterly.	11	6	6	2	02130	Boylston Street to 38 Spring Park Avenue. Odd Even	19 19	3 4	6 6	6 6	02130 02130
Acorn Street, B.P., Private way, from 5 West Cedar Street to opposite 9 Willow Street.	5	3	8	1	02108	*Adelaide Terrace, W.R., Private way, from 7 Adelaide Street to approximately 132 feet northwesterly.	19	3	6	6	02130
*Acton Street, H.P., Private way, from 152 Turtle Pond Parkway to opposite 15 Vernon Street.	18	19	5	8	02136	Adella Place, Bri., Private way, from 20 Armington Street at 14 Islington Street to southeasterly.	21	6	9	4	02134
*Ada Street, W.R., Private way, from 195 Cummins Highway to 8 Seymour Street.	19	10	5	6	02131	*Adirondack Place, Dor., Private way, from 2269 Dorchester Avenue to southwesterly.	17	13	3	7	02124

Street	Wd	Prec	Dist 1	PWD	Zip	Street	Wd	Prec	Dist	PWD	Zip
Admiral George Dewey Square, B.P., at the junction of Atlantic Avenue, Federal Street, Purchase Street and Summer Street.	3	6	1	1	02210	Albano Street, W.R., Public way, from 75 Kittredge Street to 80 Roslindale Avenue. 1 - 53, 2 - 54	18	10	5	6	02131
*Adrian Street, Rox., Private way, from 200 Blue Hill Avenue to 108 Dacia Street.	13	1	7	3	02125	55 - 107, 56 - 108 Albany Street, B.P., Rox., Public way, from	20	2	5	6	02131
<b>Agassiz Park</b> , W.R., Public way, from 48 Burroughs Street to approximately 230 feet southwesterly.	19	8	6	6	02130	Eustis Street between Bethune Way and Dearborn Street to 99 Kneeland Street. <b>Note;</b> the portion of Albany Street, from 99 Kneeland Street to a point approximately					
Agassiz Road, B.P., from opposite 60 Fenway to opposite 55 Park Drive. Note; this is a park road, under the care, control and custody of the D.C.R.	4	7	8	1	02215	130 feet northeast of Union Park Street, is under the care, control and custody of the MassDOT. 1 - 199 200 - 310, 201 - 303	3 3	8 8	2 2	1 1	02111 02118
Agawam Street, Dor., Public way, from 77 Neponset Avenue to 30 Train Street.	16	5	3	7	02122	200 - 310, 201 - 303 220 - 636, 489 - 613 311 - 473	8 3	8 1 7	$\frac{2}{2}$	1 1 1	02118 02118 02118
Agganis Way, B.P. Note; see Harry Agganis Way.						615 - 795, 640 - 796 800 - 920, 803 - 885 887 - 965	8 8 8	2 3 4	2 7 7	1 1 1	02118 02119 02119
*Agnes Avenue, H.P., Private way, from 812 River Street to southerly at the M.B.T.A. Railroad.	18	5	5	8	02126	Albany Street Connector, B.P., Rox., Public way, from Frontage Road between West Fourth Street and Widett Circle to approximately 128 feet southeasterly.	8	1	2	1	02118
Agri Street, S.B. Note; see Joseph Agri Street						*Albemarle Court, H.P., Private way, from 9 Albemarle Street to 15 Waterloo Street.	18	20	5	8	02136
Aguadilla Street, B.P., Public way, from 636 Tremont Street to 664 Tremont Street.	9	1	2	1	02118	*Albemarle Street, H.P., Private way, from 151 Neponset Valley Parkway to 88					
Ainsley Street, Dor., Public way, from opposite 18 Rosemont Street to approximately 323 feet southeasterly at the Mary Hemenway Playground.	16	7	3	7	02122	Readville Street. <b>Albemarle Street,</b> Rox., Public way, from 174 St. Botolph Street to approximately	18	20	5	8	02136
<b>Ainsworth Street</b> , W.R., Public way, from 1562 Centre Street to 57 Tyndale Street.						266 feet southeasterly. Albemarle Terrace, Rox., Private way,	4	5	7	1	02115
1 - 3 5 - 67, 2 - 68	20 20	4 7	5 6	6 6	02131 02131	from opposite 13 Albemarle Street to northeasterly.	4	5	7	1	02115
<b>Ainsworth Street Footway,</b> W.R., Public way, from 207 Belgrade Avenue to 60 Tyndale Street.	20	7	6	6	02131	Albert Place, Dor., Private way, from 309 Adams Street to southwesterly.	16	1	3	7	02122
*Akron Place, Rox., Private way, from 30 Akron Street to northeasterly.	12	1	7	10	02119	*Albert Street, Rox., Private way, from Prentiss Street between Mindoro Street and Tremont Street to Ruggles Street between Annunciation Road and Tremont Street.	9	4	7	10	02120
<b>Akron Street,</b> Rox., Public way, from opposite 21 Alpine Street to 29 Regent Street.	12	1	7	10	02119	Alberta Street, W.R., Public way, from 2053 Centre Street to 27 Elgin Street.	20	5	6	6	02132
Alabama Street, Dor., from 170 Almont Street to 634 Cummins Highway. Public way, from 170 Almont Street to 171						Albion Place, Chsn., Public way, from 413 Main Street to approximately 350 feet northeasterly.	2	7	1	1	02129
Messinger Street. *Private way, from 634 Cummins Highway to 171 Messinger Street. 1 - 143, 2 - 144	18	3	5	7	02126	Albion Street, Dor., Public way, from opposite 34 Clifton Street to opposite 535 Dudley Street.	8	5	7	3	02119
147 - 241, 148 - 240	18	21	5	7 7	02120	Albion Street, H.P., Public way, from 41 Beacon Street to 74 Highland Street.	18	16	5	8	02136
Alameda Road, W.R., Public way, from opposite 159 Manthorne Road to 163 Willow Street.	20	20	6	6	02132	Albright Street, W.R., Public way, from opposite 34 Keith Street to 277 Vermont Street.	20	17	6	6	02132
Alaric Street, W.R., Public way, from 2135 Centre Street to 38 Spring Street.	20	5	6	6	02132	Alcorn Street, Bri., Public way, from between and opposite 86 and 120 Ashford					
*Alaric Terrace, W.R., Private way, from 30 Alaric Street to southwesterly.	20	5	6	6	02132	Street to 1055 Commonwealth Avenue. Alcott Street, Bri., Public way, from 59	21	3	9	4	02134
Alaska Street, Rox., Public way, from 125 Blue Hill Avenue to 62 Perrin Street.	12	4	7	10	02119	Franklin Street to 32 Mansfield Street. Alden Road, W.R.	22	2	9	4	02134
Alban Street, Dor., Public way, from 156 Ashmont Street to opposite 74 Welles Avenue at Talbot Avenue.	17	9	3	7	02124	Note; see John Alden Road.					
					-	1					

Street	Wd	Prec	Dist I	PWD	Zip	Street	Wd	Prec 1	Dist	PWD	Zip
*Alder Street, W.R., Private way, from 155 Roslindale Avenue to 106 Walworth Street. Odd Even	20 20	9 2	5 5	6 6	02131 02131	Alleghany Street, Rox., from 34 Calumet Street to 71 Terrace Street. Public way, from 71 Terrace Street to approximately 692 feet northwest of 775					
Aldie Street, Bri., Public way, from between 175 and 201 Everett Street to 80 Franklin Street.	22	2	9	4	02134	Parker Street. *Private way, from the end of the public way to 34 Calumet Street. 1 - 17, 2 - 98	10	5	8	10	02120
Aldo Terrace, H.P., Private way, from 27 Williams Avenue to southwesterly.	18	18	5	8	02136	27 - 97 99 - 199, 100 - 198	10 10	2 3	8 8	10 10 10	02120 02120 02120
Aldrich Street, W.R., Public way, from 200 Belgrade Avenue to between 700 and 716						*Allen Road, Bri., Private way, from 473 Washington Street to northwesterly.	22	10	9	4	02135
West Roxbury Parkway. 1 - 83, 2 - 38 44 - 168, 91 - 171	20 20	2 8	5 5	6 6	02131 02131	*Allen Street, H.P., Private way, from 1503 Hyde Park Avenue to northwesterly.	18	18	5	8	02136
Aldwin Road, W.R., Public way, from opposite 10 Brookway Road to 3920	20	U	5	0	02131	<b>*Allen Street,</b> W.R., Private way, from 93 Brown Avenue to 73 Rowe Street.	19	10	5	6	02131
Washington Street, W.R., Public way, from	19	7	6	2	02131	*Allen's Alley, B.P., Private way, from 219 Tremont Street to westerly.	5	1	2	1	02116
835 Centre Street to opposite 19 Dane Street.	19	8	6	10	02130	Allenwood Street, W.R., Public way, from 100 Anawan Avenue to 34 Pelton Street.	20	11	6	6	02132
Alexander Street, Dor., Public way, from 115 Bird Street to 683 Dudley Street.	12	2	7	2	02125	Allerton Street, Rox., Public way, from 60 Gerard Street to 124 Magazine Street.	8	6	7	10	02119
1 - 25, 2 - 28 29 - 129, 30 - 116	13 13	2 4	7 7	3 3	02125	Alleyne Street, W.R., Public way, from opposite 45 Cowing Street to 41 Vershire	20	10	6	C	02122
Alford Street, Chsn., Public way, from Maffa Way at Sullivan Square to the Boston and Everett Boundary Line.	2	7	1	1	02129	Street. *Alliance Way, Rox., Private way, from	20	10	6	6	02132
Alfred Street, W.R., Public way, from 55 Green Street to 50 Seaverns Avenue.	19	6	6	2	02130	Amory Avenue to Brewery Lane. Allstate Road, Dor., Public way, from 1170 Massachusetts Avenue to Willow Court.	11 7	4	6 2	2	02119 02125
Alger Street, S.B., from 473 Dorchester Avenue to approximately 480 feet westerly and from 474 Dorchester Avenue to southeasterly.						Allston Square, Bri., Private way, from 75 Allston Street to northwesterly at the Stanley A. Ringer Playground.	21	° 7	9	4	02123
Public way, from 473 Dorchester Avenue to approximately 480 feet westerly. Private way, from 474 Dorchester Avenue to	7	_	2	-	00107	Allston Street, Bri., Public way, from 200 Brighton Avenue to 35 Washington Street. 1 - 47, 2 - 48	21	6	9	4	02134
southeasterly. Algonquin Square, Dor., at the junction of Algonquin Street, Bradlee Street and	7	5	2	5	02127	49 - 139, 56 - 128 157 - 197 162 - 196	21 21 21	7 9 8	9 9 9	4 4 4	02134 02134 02134
Washington Street, Dor., Public way, from	17	1	4	3	02124	198 - 260 199 - 259	21 21 21 21	8 9 10	9 9 9	4 4	02146 02146
60 Harvard Street to 389 Washington Street.	17	1	4	3	02124	263 - 319, 264 - 320 Allston Street, Chsn., Public way, from 247 Bunker Hill Street to 306 Medford Street.				4	02146
<b>Alhambra Road,</b> W.R., Public way, from 45 Maple Street to 76 Willow Street.	20	18	6	6	02132	Allston Street, Dor., Public way, from 120 Centre Street to 33 Melville Avenue.	2	5	1	1	02129 02124
Alicia Road, Dor., Public way, from 270 Gallivan Boulevard to 73 Mercier Avenue.	17	4	3	7	02124	Almont Street, Dor., Public way, from 1451 Blue Hill Avenue to 605 Walk Hill Street.	17 18	6	4 5	7 7	02124
Alkyris Road, W.R., Private way, from Amoret Road to south of Altair Road.	20	3	6	6	02132	Almy Street, Bri., from opposite 6 Windom Street to northeasterly.	10	3	5	,	02120
Allandale Street, W.R., Public way, from 1155 Centre Street to the Boston and Brookline Boundary Line.						<b>Note:</b> this street, is under the care, control and custody of the MassDOT.	22	1	9	4	02134
1 - 295 2 - 296	19 20	2 6	6 6	2 2	02130 02130	*Alna Place, E.B., Private way, from 217 Webster Street to southwesterly.	1	1	1	9	02128
						Alpha Road, Dor., Public way, from 388 Park Street to opposite 37 Waldeck Street.	17	3	4	7	02124
						Alpheus Road, W.R., Public way, from 70 Bateman Street to 595 Beech Street.	18	22	5	6	02131
						*Alpine Place, Rox., Private way, from 54 Alpine Street to northeasterly.	12	1	7	10	02119


Street	,,,,,,,,,,,,,,,,,,,,,,,,,,,,,,,,,,,,,,	rrec	Dist r	wD	Zip	Street	Wd	Prec	Dist	PWD	) Zip
*Alpine Street, H.P., Private way, from 679 River Street to approximately 185 feet northwesterly.	18	5	5	8	02126	<b>Amesbury Street,</b> W.R., Public way, from 362 Baker Street to approximately 316 feet southwesterly.	20	17	6	6	02132
Alpine Street, Rox., Public way, from 41 Regent Street to 46 St. James Street.	12	1	7	10	02119	Amherst Street, W.R., Public way, from 40 Belgrade Avenue to 15 Penfield Street.	20	2	5	6	02131
Alpine Way, Dor., Private way, from 5 Caspian Way to 131 Grampian Way.	13	10	3	3	02125	<b>Amoret Road,</b> W.R., Private way, from Alkyris Road to easterly and westerly.	20	3	6	6	02130
Altacrest Road, W.R., Public way, from 27 Ansonia Road to approximately 285 feet southeasterly.	20	16	6	6	02132	<b>Amory Avenue,</b> Rox., Public way, from 75 Amory Street to approximately 393 feet northwesterly.	11	4	6	2	02119
*Altair Road, W.R., Private way, from Alkyris Road to 132 Grove Street.	20	3	6	6	02132	<b>Amory Street,</b> Rox., W.R., Public way, from opposite 225 Centre Street to Williams Street.					
Althea Street, Dor., Public way, from 339 Centre Street to 50 Whitten Street. Odd	16	4	3	7	02122	1 - 169, 2 - 168 170 - 220, 171 - 199 213 - 439, 222 - 446	11 11 11	4 4 6	6 6 6	2 2 2	02119 02130 02130
Even Alther Street, Rox., Public way, from 68 Hampden Street to opposite 68 Reading	16	5	3	7	02122	<b>Amory Street Connector,</b> Rox., Public way, from 34 Amory Street to 1579 Columbus Avenue.	11	4	6	2	02119
Street. Alvah Kittredge Park, Rox., Public way,	8	3	7	10	02119	*Amory Terrace, Rox., Private way, from 85 Amory Street to northwesterly.	11	4	6	2	02119
from 35 Highland Street to opposite 6 Linwood Street. Alvan Terrace, Dor., Public way, from 73	9	5	7	10	02119	<b>Amy Court,</b> B.P., Public way, from 65 Martha Road to approximately 145 feet southwesterly.	3	5	8	1	02114
Sumner Street to approximately 192 feet northwesterly at the Dorchester North Burial Ground.	7	10	7	3	02125	Anawan Avenue, W.R., Public way, from 218 Park Street to approximately 130 feet northeast of 355 Belgrade Avenue at the					
<b>Alvarado Avenue</b> , H.P., Public way, from 5 Fairview Avenue to approximately 383 feet westerly.	18	19	5	8	02136	M.B.T.A. Railroad. 1 - 27, 2 - 48 63 - 131, 70 - 130	20 20	8 11	5 6	6 6	02132 02132
<b>Alveston Street</b> , W.R., Public way, from opposite 29 Greenough Avenue to 33 Seaverns Avenue.	19	6	6	2	02130	Anawan Terrace, W.R., Public way, from opposite 31 Anawan Avenue to approximately 133 feet southeasterly.	20	8	5	6	02132
*Alveston Terrace, W.R., Private way, from 2 Alveston Street to southeasterly.	19	6	6	2	02130	*Anchor Street, S.B., Private way, from Butler Street to D Street.	6	1	2	5	02210
<b>Alward Road,</b> W.R., Public way, from 88 Buchanan Road to 167 Weld Street.	20	6	6	6	02131	Anchor Way, S.B., Private way, from Fid Kennedy Avenue to South Jetty.	6	1	2	5	02210
Alwin Street, H.P., Public way, from Dedham Parkway to 236 Turtle Pond Parkway.	18	19	5	8	02136	<ul> <li>Anderer Lane, W.R., Private way, from 905 La Grange Street to southeasterly.</li> <li>Anderson Place, B.P., Private way, from 22</li> </ul>	20	17	6	6	02132
Al Zwiercan Way, S.B., Public way, from 82 Boston Street to approximately 42 feet	10	.,	U	Ū	02100	Anderson Street, B.P., Public way, from 22 Anderson Street, B.P., Public way, from	5	4	8	1	02114
southeasterly. Amboy Street, Bri., Public way, from 15	7	8	2	5	02127	272 Cambridge Street to 65 Pinckney Street. 1 - 65, 2 - 54	5	4	8	1	02114
Seattle Street to 10 Windom Street. <b>Ambrose Street</b> , Rox., Public way, from	22	1	9	4	02134	58 - 66 Andover Road, W.R., Public way, from 32	5	3	8	1	02114
906 Albany Street to Orchard Park Street at Orchard Park.	8	3	7	10	02119	Buchanan Road to 1401 Centre Street. Andrew Square, S.B., at the junction of	20	6	6	6	02131
American Legion Highway, H.P., W.R., Public way, from 783 Blue Hill Avenue to 800 Hyde Park Avenue. 1 - 249	12	7	7	7	02124	Boston Street, Dorchester Avenue, Dorchester Street, Preble Street and Southampton Street.	7	6/8	2	5	02127
2 - 160 162 - 260, 255 - 261	12 14 14	9 11	7 4 4	7 7 2	02124 02124 02131	Andrew Street, W.R. Note; see John A. Andrew Street.					
264 - 520, 265 - 521 524 - 828, 525 - 845 855 - 865	18 18 18	7 7 8	5 5 5	2 2 2	02131 02131 02131	Andrew P. McArdle Bridge, from 479 Meridian Street (in the City of Boston) to Pearl Street (in the City of Chelsea).	1	8	1	9	02128
Ames Street, Dor., Public way, from Westview Street to approximately 585 feet east of Stratton Street.	14	10	4	7	02124	<b>Andrews Footbridge,</b> E.B. <b>Note;</b> see Charles Ernest Andrews Footbridge.					

Street	Wd	Prec	Dist	PWD	Zip	Street	Wd	Prec	Dist	PWD	Zip
Andria Road, H.P., Public way, from opposite 39 George Street to approximately 200 feet southwesterly.	18	6	5	8	02126	<b>Appian Place,</b> E.B., Private way, from opposite 176 Marion Street to southwesterly.	1	6	1	9	02128
<b>Angell Street,</b> W.R., Public way, from 50 American Legion Highway to 861 Blue Hill Avenue.	14	9	4	7	02124	<b>Appian Way</b> , Bri., Public way, from 118 Franklin Street to opposite 66 Raymond Street.	22	2	9	4	02134
*Angus Place, Bri., Private way, from 386 Washington Street to southwesterly.	22	3	9	4	02135	Appleton Street, B.P., Public way, from 398 Columbus Avenue to 439 Tremont Street. 1 - 67, 2 - 74	5	1	2	1	02116
Anita Terrace, Rox., from 304 Roxbury Street to southeasterly.						69 - 165, 76 - 164 <b>*Aramon Street,</b> E.B., Private way, from	4	1	2 2	1	02110
Public way, from 304 Roxbury Street to approximately 138 feet southwesterly. *Private way, from the end of the public way to southeasterly.	11	1	7	10	02119	200 Everett Street to 337 Maverick Street. Arbella Road, Dor., Public way, from 44	1	1	1	9	02128
<ul> <li>*Ann Street, Dor., Private way, from 38 Minot Street to southeasterly.</li> </ul>	16	10	3	7	02119	Gallivan Boulevard to approximately 210 feet northwesterly.	17	12	3	7	02124
Annabel Street, Dor., Public way, from 641 Columbia Road to 47 Sumner Street.	7	10	3 7	3	02122	<b>Arborcrest Terrace,</b> Dor., Public way, from opposite 50 Gladeside Avenue to 22 Ridgeview Avenue.	18	4	4	7	02126
Annafran Street, H.P., W.R., Public way,	/	10	,	5	02123	Arboretum Road, W.R., Public way, from	10	4	4	7	02120
from 515 Cummins Highway to between and opposite 86 and 92 Roanoke Road. Annapolis Street, Dor., Public way, from 11	18	6	5	6	02131	3895 Washington Street to approximately 358 feet northwesterly at the M.B.T.A Railroad.	19	7	6	2	02131
Bakersfield Street to opposite 63 Sumner Street.	13	6	3	3	02125	<b>Arborfield Road,</b> H.P., W.R., Public way, from opposite 30 Mansur Street to 410 Metropolitan Avenue.	18	9	5	6	02131
Annavoy Street, E.B., Public way, from 190 Bayswater Street to 1197 Saratoga Street.	1	12	1	9	02128	<b>Arborough Road,</b> W.R., Public way, from 29 Conway Street to approximately 873					
<b>Annunciation Road,</b> Rox., Public way, from between 520 and 602 Parker Street to Ruggles Street (at the rear of 520 Parker Street).	4	9	7	10	02120	feet northeasterly at the Arnold Arboretum. <b>Arborview Road,</b> W.R., Public way, from between and opposite 12 and 14 Malcolm	20	4	5	6	02131
<b>Ansel Road,</b> Dor., Public way, from opposite 54 Ashton Street to 1106 Blue Hill Avenue.	14	12	4	7	02124	Road to opposite 66 Malcolm Road at Whitcomb Avenue. Arborway, W.R., from Forest Hills Street at	19	2	6	2	02130
<ul><li>*Anselm Terrace, Bri., Private way, from 26 Glenmont Road to approximately 350</li></ul>	14	12	4	7	02124	the Forest Hills Rotary to 116 Prince Street.					
feet southeasterly. Anson Street, W.R., Public way, from 204	22	8	9	4	02135	<b>Note;</b> this is a park road, under the care, control and custody of the D.C.R. and MassDOT.					
South Street to approximately 275 feet southeasterly.	11	10	6	2	02130	1 - 127 2 - 186 135 - 397	19 19 19	2 9 7	6 5 6	2 2 2	02130 02130 02130
Ansonia Road, W.R., Public way, from 23 Acacia Road to opposite 54 Baker Street.	20	16	ſ	6	02122	194 - 278 286 - 406	11 11	9 10	6 6	2 2	02130 02130
1 - 37, 2 - 70 41 - 69	20 20	16 5	6 6	6 6	02132 02132	401 - 549, 412 - 550 *Arborway Terrace, W.R., Private way,	11	8	6	2	02130
*Anthony J. Grieco Terrace, E.B., Private way, from 92 Chelsea Street to northwesterly.	1	4	1	9	02128	from 869 Centre Street to approximately 207 feet northerly.	19	8	6	2	02130
<b>Anthony "Rip" Valenti Way</b> , B.P., Public way, from Merrimac Street to 88 North Washington Street.						Arbroth Street, Dor., Public way, from opposite 18 Laban Pratt Road to 148 Train Street.	16	7	3	7	02122
1 - 67, 2 - 66 70 - 92, 71 - 95	3 3	6 4	1 1	1 1	02114 02114	Arbutus Street, Dor., Public way, from 1070 Blue Hill Avenue to 19 Irma Street.	14	12	4	7	02124
Antrim Street, E.B., Public way, from 32 Ashley Street to 1024 Bennington Street.	1	13	1	9	02128	Arcadia Park, Dor., Public way, from 32 Arcadia Street to between 15 and 27 Ditson Street.	15	8	3	3	02122
Antwerp Street, Bri., from 130 Lincoln Street to 400 Western Avenue. Public way, from 130 Lincoln Street to 122 Holton Street.						Arcadia Street, Dor., Public way, from 195 Adams Street to 3 Draper Street. 1 - 17	15	9	3	3	02122
*Private way, from 123 Holton Street to 400 Western Avenue. Odd	22	2	9	4	02135	2 - 38, 21 - 29 <b>Arcadia Street,</b> Rox., W.R., Public way, from 20 Atherton Street to 137 School	15	8	3	3	02122
Even	22	5	9	4	02135	Street.	11	4	6	2	02119

Street	Wd	Prec	Dist	PWD	Zip	Street	Wd	Prec	Dist	PWD	Zip
Arcadia Terrace, Dor., Public way, from 16 Arcadia Street to approximately 110 feet southeasterly.	15	8	3	3	02122	Arlington Street, Bri., Public way, from between 330 and 339 Market Street to opposite 245 Faneuil Street at 109 Oakland Street.					
Arch Street, B.P., Public way, from 31 Milk Street to 50 Summer Street.	3	6	1	1	02110	1 - 127, 2 - 36 40 - 52 62 - 126	22 22 22	12 3 12	9 9 9	4 4 4	02135 02135 02135
<ul> <li>Archdale Road, W.R., from 562 South Street to southeasterly.</li> <li>Public way, from 562 South Street to between 105 and 163 Brookway Road.</li> <li>*Private way, from between and opposite 105 and 163 Brookway Road to southeasterly.</li> </ul>						132 - 170, 133 - 157 <b>Arlington Street,</b> H.P., Public way, from 760 Metropolitan Avenue at 121 Pierce Street and 4 Riverside Square to 82 Providence Street.	22	10	9	4	02135
<b>Note;</b> the private portion of this street, is under the care, control and custody of the B.H.A.	19	11	5	2	02131	1 - 87, 2 - 70 74 - 154, 93 - 151 <b>Armandine Street,</b> Dor., Public way, from	18 18	15 14	5 5	8 8	02136 02136
*Archway Street, B.P., Private way, from 65 Richmond Street to northeasterly.	3	1	1	1	02109	72 Milton Avenue to 777 Washington Street.	17	8	4	7	02124
Arcola Street, Rox., Public way, from 71 Day Street to approximately 320 feet northwesterly.	10	8	8	2	02130	Armington Street, Bri., Public way, from 7 Imrie Road to 14 Islington Street. 10 - 26, 25 - 37	21	6 7	9 9	4	02134
<b>Ardale Street,</b> W.R., Public way, from 1438 Centre Street to 44 Walter Street.	20	1	5	6	02131	40 Armory Street, Chsn., Public way, from 421 Main Street to approximately 327 feet	21	·	9	4	02134
Ardee Street, E.B., Public way, from 218 Everett Street to between 347 and 363 Maverick Street.	1	1	1	9	02128	northeasterly. <b>Armstrong Street,</b> Rox., Public way, from 29 Chestnut Avenue to 40 Mozart Street.	2 10	7 7	1	1 10	02129 02130
Arden Street, Bri., Public way, from 26 Coolidge Road to opposite 23 Hooker Street.	22	1	9	4	02134	Arnold Place, H.P., Private way, from 18 Avila Road to southwesterly.	18	12	5	8	02136
Ardent Street, W.R., Public way, from 254 Belgrade Avenue to 23 Colberg Avenue.	20	8	5	6	02131	<b>Arrow Street,</b> Chsn., Public way, from Lynde Street to 46 Rutherford Avenue.	2	1	1	1	02129
Ardmore Road, W.R., Public way, from 17 Sidley Road to 68 Theodore Parker Road. Odd Even	20 20	19 7	6 6	6 6	02132 02132	Arthur Street, Bri., from between 75 and 97 North Beacon Street to Hichborn Street and after an interval, from Guest Street to approximately 312 feet northeasterly. Public way, from between 75 and 97 North					
*Argus Place, Bri., Private way, from 386 Washington Street to southwesterly.	22	3	9	4	02135	Beacon Street to Hichborn Street. *Private way, from Guest Street to approximately 312 feet northeasterly.	22	5	9	4	02135
Argyle Street, Dor., Public way, from 502 Talbot Avenue to 97 Welles Avenue.	16	3	3	7	02124	Arundel Street, B.P., Public way, from 844 Beacon Street to Mountfort Street at 2	21	2	0	1	00015
*Argyle Terrace, Dor., Private way, from 9 Argyle Street to northeasterly at the M.B.T.A. Railroad.	16	3	3	7	02124	Buswell Street. <b>Arvale Road,</b> Dor., Public way, from 9 Harvard Avenue to approximately 180 feet	21	2	8	1	02215
Arion Street, Dor., Public way, from 554 Columbia Road to Davern Avenue.	13	5	7	3	02125	northwesterly. Ascot Street, Bri., Public way, from 18	14	2	4	3	02121
<b>Arklow Street,</b> Rox., Public way, from 25 Round Hill Street at Gay Head Street to 37 Walden Street.	10	6	6	2	02130	Antwerp Street to 19 Litchfield Street. Ash Street, B.P., Public way, from 1 Nassau	22	5	9	4	02135
Arlington Avenue, Chsn., Public way, from 62 Alford Street to the Boston and Somerville Boundary Line.	2	7	1	1	02129	Street to 28 Oak Street. Ashburton Place, B.P., Public way, from 126 Bowdoin Street to Somerset Street.	3	8 6	2	1	02111 02108
Arlington Court, Bri., Private way, from 72 Arlington Street to southerly.	22	12	9	4	02125	Ashcroft Street, W.R., Public way, from 39 Moraine Street to 82 Perkins Street.	19	3	6	2	02130
Arlington Square, B.P., at the junction of Arlington Street, Fayette Street, Herald			2			*Asheville Path, H.P., Private way, from 52 Deforest Street to 347 West Street.	18	22	5	8	02136
Street, Marginal Road and Tremont Street. Arlington Street, B.P., Public way, from	5	1	2	1	02116	Asheville Road, H.P., Public way, from 717 Beechmont Street to 59 Deforest Street.	18	22	5	8	02136
opposite 95 Beacon Street to 425 Tremont Street. 1 - 19, 2 - 20	5	6	8	1	02116	Ashfield Street, W.R., Public way, from 26 Fairview Street to 77 Walter Street.	20	4	5	6	02131
21 - 177, 22 - 172 Public Garden side.	5 5	1 3	2 8	1 1	02116 02116 02116	Ashford Court, Bri., Private way, from opposite 52 Ashford Street to southwesterly.	21	4	9	4	02134
					I						

Street	Wd	Prec	Dist	PWD	Zip	Street	Wd	Prec	Dist	PWD	Zip
Ashford Street, B.P., Bri., Public way, from 300 Babcock Street to 38 Linden Street. 1 - 75, 2 - 68 72 - 120, 77 - 119	21 21	4 3	9 9	4 4	02134 02134	Athens Street, S.B., Public way, from 75 Dorchester Street to West Second Street near Dorchester Avenue. Note; the portion of Athens Street, from a					
*Ashford Terrace, Bri., Private way, from 50 Ashford Street to 15 Wadsworth Street.	21	4	9	4	02134	point approximately 335 feet southeast of A Street to B Street, has been discontinued as a public way.					
*Ashland Avenue, W.R., Private way, from 66 Cass Street to opposite 56 Summer Street.	20	5	6	6	02132	1 - 239, 2 - 228 236 - 330, 245 - 337 336 - 400, 349 - 411	6 6 6	1 3 4	2 2 2	5 5 5	02127 02127 02127
Ashland Street, Dor., Public way, from Bernice Street to 40 Park Street.	16	2	3	7	02122	Atherstone Street, Dor., Public way, from opposite 34 Bailey Street to opposite 64 Fuller Street.	17	11	4	7	02124
Ashley Street, E.B., Public way, from 1072 Bennington Street to 61 Boardman Street.	1	13	1	9	02128	*Atherton Avenue, W.R., Private way, from 45 Albano Street to opposite 4309					
Ashley Street, Rox., Public way, from 22 Armstrong Street to 53 Chestnut Avenue.	10	7	6	9	02130	Washington Street. *Atherton Place, Rox., Private way, from	18	10	5	2	02131
<b>Ashmont Court,</b> Dor., Public way, from 451 Ashmont Street to approximately 175 feet southeasterly.	16	9	3	7	02122	21 Atherton Street to northeasterly. <b>Atherton Street,</b> Rox., W.R., Public way, from opposite 119 Lamartine Street to	11	4	6	2	02119
Ashmont Park, Dor., Public way, from 212 Ashmont Street to approximately 222 feet	1.6		2	-	00104	opposite 3080 Washington Street at Egleston Square.	11	4	7	2	02119
northwesterly. Ashmont Street, Dor., Public way, from	16	6	3	7	02124	Athol Street, Bri., Public way, from 36 Aldie Street to 17 Raymond Street.	22	2	9	4	02134
247 Neponset Avenue to 760 Washington Street. 1 - 103, 2 - 174 105 - 175	17 17	9 11	342	7 7	02124 02124	Atkins Street, Bri., from 675 Washington Street to approximately 128 feet northeast of 33 Justin Road. Public way, from 675 Washington Street to					
195 - 407 208 - 426 428 - 600 433 - 537	16 16 16 16	8 6 7 9	3 3 3 3	7 7 7 7	02124 02124 02124 02122	33 Justin Road. *Private way, from 33 Justin Road to approximately 128 feet northeasterly.	22	13	9	4	02135
549 - 603 *Ashmore Road, W.R., Private way, from 283 Hyde Park Avenue to approximately	16	10	3	7	02122	Atkinson Street, Rox., Public way, from 112 Southampton Street to 75 South Bay Avenue.	8	2	2	10	02118
200 feet northwesterly at the M.B.T.A. Railroad.	19	7	6	2	02130	Atlantic Avenue, B.P., Public way, from 227 Commercial Street to 185 Kneeland Street (opposite the South Station M.B.T.A.					
Ashton Street, Dor., Public way, from 220 Callender Street to 20 Frontenac Street. 1 - 81, 2 - 82 83 - 109, 84 - 110	14 14	12 13	4 4	7 7	02124 02124	Railroad Station). <b>Note;</b> There is still a portion of the original Atlantic Avenue (before it was relocated in "1971"), that runs parallel with the current					
*Ashwood Terrace, W.R., Private way, from 153 Cummins Highway to 9	10	10	E	2	02121	location of Atlantic Avenue, (from Milk Street to 237 State Street), that is still a public way.					
Hawthorne Terrace. <b>Aspen Street,</b> Rox., Public way, from 62 Copeland Street to 25 Montrose Street.	19	10 1	5 7	2 10	02131 02119	<b>Note;</b> see Old Atlantic Avenue. 1 - 145, 2 - 214 153 - 627, 216 - 340 242 - 650	332	1 6	1 1	1 1	02110 02110
Aspinwall Road, Dor., Public way, from 282 Talbot Avenue to 569 Washington Street.						342 - 650 629 - 631 632 - 769	3 3 3	6 8 8	1 2 2	1 1 1	02110 02210 02210
1 - 41, 2 - 44 47 - 55, 48 - 52	17 17	3 5	4 4	7 7	02124 02124	Atlantic Street, S.B., Public way, from 473 East Fourth Street to 22 Thomas Park.	7	1	2	5	02127
Asticou Road, W.R., Public way, from 310 South Street to Washington Street (opposite the Forest Hills M.B.T.A. Railroad						Atlantis Street, W.R., Public way, from 82 Lasell Street to 864 Veterans of Foreign Wars Parkway.	20	17	6	6	02132
Station). <b>Astoria Street,</b> Dor., Public way, from 21 Flint Street to approximately 431 feet conducted Elizabeth Street	19	7	6	2	02130	Atwill Road, W.R., Public way, from 41 Park Street to approximately 620 feet southeast and southwest of 28 Richwood Street.	20	12	6	6	02132
southwest of Elizabeth Street. 1 - 49, 2 - 50 59 - 85, 60 - 86	14 18	5 2	4 4	7 7	02126 02126	*Atwood Square, W.R., Private way, from 71 South Street to southwesterly.	11	9	6	2	02130
Athelwold Street, Dor., Public way, from 200 Norwell Street to opposite 21 School						Au Bon Pain Way, S.B., Private way, from Fid Kennedy Avenue to South Jetty.					
Street.	17	1	4	3	02124	Note; this way, is not for public use.	6	1	2	5	02210

Street	Wd	Prec	Dist l	PWD	Zip	Street	Wd	Prec l	Dist	PWD	Zip
Auburn Place, Chsn., Private way, from 15 Auburn Street to southeasterly.	2	6	1	1	02129	*Autumn Lane, S.B., Private way, from East Service Road to Stillings Street.	6	6	1	5	02201
Auburn Square, Chsn., Private way, from 32 Auburn Street to northwesterly.	2	7	1	1	02129	Autumn Street, W.R., Public way, from 2163 Centre Street to 50 Summer Street.	20	5	6	6	02132
Auburn Street, Chsn., Public way, from 366 Bunker Hill Street to 399 Main Street. Odd Even	2 2	6 7	1 1	1 1	02129 02129	<ul> <li>Avalon Road, W.R., Public way, from near 240 Maple Street to between 608 and 625 Weld Street.</li> <li>Avenue De Lafayette, B.P., Public way,</li> </ul>	20	20	6	6	02132
Auburn Terrace, Chsn., Private way, from 47 Auburn Street to southeasterly.	2	6	1	1	02129	from opposite 88 Kingston Street to opposite 537 Washington Street.	3	8	2	1	02111
Auckland Street, Dor., Public way, from 37 Belfort Street to opposite 9 Dewar Street.	10	0	2	2	00105	Avenue Louis Pasteur, Rox., Public way, from 300 Fenway to 221 Longwood Avenue.	4	10	8	10	02115
1 - 47, 2 - 44 64 - 130, 65 - 97	13 15	9 6	3 3	3 3	02125 02125	*Averbuch Terrace, H.P., Private way, from 17 Madison Street to southwesterly.	18	18	5	8	02136
Audubon Circle, B.P., at the junction of Beacon Street and Park Drive.	21	1/2	8	1	02215	Averton Street, W.R., Public way, from 126 Walworth Street to 4441 Washington Street.	20	9	5	5	02131
Augustus Avenue, W.R., Public way, from 1 Ethel Street to 181 Poplar Street. 1 - 77	18	10	5	6	02131	*Avery Place, B.P., Private way, from 17 Avery Street to northeasterly.	3	8	2	1	02111
2 - 78 100 - 120, 107 - 123	18 18	9 10	5 5	6 6	02131 02131	Avery Street, B.P., Public way, from 172 Tremont Street to opposite 580 Washington Street.	3	8	2	1	02111
Auriga Street, Dor., Public way, from 14 Westglow Street to approximately 234 feet northwest of Garner Road at the Mary Hemenway Playground.	16	7	3	7	02122	<b>Avila Road,</b> H.P., Public way, from 1339 River Street to opposite 15 Valencia Road.	18	12	5	8	02111
*Austin Avenue, E.B., Private way, from 1141 Bennington Street to southwesterly at						*Avon Place, Chsn., Private way, from near and opposite 72 Sullivan Street to southeasterly.	2	5	1	1	02129
the M.B.T.A. Railroad. <b>Austin Street,</b> Chsn., Public way, from 140 Main Street to the John F. Gilmore Bridge.	1 2	12 1	1	9 1	02128 02129	<b>Avon Street,</b> W.R., Public way, from 431 Pond Street to the Boston and Brookline Boundary Line.	19	2	6	2	02130
Austin Street, H.P., from 35 Gordon Avenue to 90 Sherrin Street. Public way, from 35 Gordon Avenue to 134 Windham Road.						Avondale Street, Dor., Public way, from opposite 15 Richmond Street to 28 St. Gregory Street.	17	13	3	7	02124
*Private way, from 134 Windham Road to 90 Sherrin Street. 1 - 137, 2 - 136 119 - 249, 140 - 260	18 18	12 22	5 5	8 8	02136 02136	Ayles Road, H.P., from 99 Safford Street to approximately 124 feet southeast of 34 Edwardson Street. Public way, from 99 Safford Street to 34					
*Austin Street, W.R., Private way, from 156 American Legion Highway to 337 Harvard Street. Odd	14	11	3	7	02124	Edwardson Street. *Private way, from 34 Edwardson Street to approximately 124 feet southeasterly. 1 - 35, 2 - 36 37 - 101, 46 - 102	18 18	8 15	5 5	8 8	02136 02136
Even	14	9	4	7	02124	Ayr Road, Bri., Public way, from 1914 Beacon Street to opposite 27 Orkney Road.	21		9	4	02146



Street	Wd	Prec	Dist	PWI	D Zip	Street	Wd	Prec	Dist	PWD	Zip
<b>B</b> Street, H.P., Public way, from 1416 Hyde Park Avenue to the Neponset River.	18	18	5	8	02136	<b>Baird Street,</b> Dor., Public way, from 1141 Blue Hill Avenue to 652 Morton Street.					
<b>B</b> Street, S.B., Public way, from West Seventh Street at 284 Dorchester Avenue to						Odd Even	14 14	11 14	4 4	7 7	02124 02124
Cypher Street and after an interval, from 390 Congress Street to 145 Seaport Boulevard.						<b>Baker Avenue,</b> Dor., Public way, from 18 Bodwell Street to 266 Quincy Street.	15	1	3	3	02125
Note; the portion of B Street, from 390 Congress Street to 145 Seaport Boulevard						*Baker Court, Dor., Private way, from 85 Willow Court to northeasterly.	7	8	2	3	02125
is under the care, custody and control of the M.D.O.T. <b>Note;</b> the portion of B Street, from Cypher Street to West First Street, is inaccessible for public use. 1 - 249 251 - 399	6	1	2 2	5	02127 02210	<ul> <li>Baker Place, W.R., from 346 Baker Street to southwesterly.</li> <li>Public way, from 346 Baker Street to approximately 385 feet southwesterly.</li> <li>*Private way, from the end of the public way to southwesterly.</li> </ul>	20	17	6	6	02132
<b>B Street Footway,</b> H.P., Public way, from opposite 8 B Street, across the Neponset	0	1	Ζ	3	02210	*Baker Street, H.P., Private way, from a passageway in the Town of Dedham to					
River, to between 39 and 50 Easton Avenue. *Babbitt Street, B.P., Private way, from	18	18	5	8	02136	southeasterly. <b>Note;</b> this street, is within the City of Boston, running contiguous to the Boston and Dedham Boundary Line.	18	23	5	8	02136
110 Cummington Street to 6 St. Mary's Street.	20	2	8	10	02215	Baker Street, W.R., Public way, from 2315 Centre Street to the Boston and Newton					
Babcock Street, B.P., Bri., Public way, from Ashford Street to 1001 Commonwealth Avenue. Odd	21	2	8	4	02215	Boundary Line. 1 - 165, 2 - 166 171 - 367, 180 - 278 290 - 910, 375 - 641	20 20 20	16 5 17	6 6 6	6 6 6	02132 02132 02132
Even <b>Babe Ruth Park Drive,</b> S.B., from Columbia Road to William J. Day	21	3	9	4	02215	<b>Baker's Alley,</b> B.P., Private way, from 192 North Street to northwesterly.	3	1	1	1	02113
Boulevard. Note; this is a park road, under the care,	ć	0	2	-	00107	<b>Bakersfield Street,</b> Dor., Public way, from 110 Stoughton Street to 26 Willis Street.	13	6	3	3	02125
control and custody of the D.C.R. <b>Babson Street,</b> Dor., Public way, from 1366 Blue Hill Avenue to 1556 Blue Hill	6	9	2	5	02127	<b>*Baldwin Place,</b> B.P., Private way, from 116 Salem Street to southwesterly.	3	4	1	1	02113
Avenue. 1 - 11, 2 - 116	18	2	4	7	02126	*Baldwin Place, Bri., Private way, from 374 Washington Street to southwesterly.	22	3	9	4	02135
15 - 45 69 - 117 119 - 135, 120 - 130	18 18 18	3 21 4	5 5 4	7 7 7	02126 02126 02126	<b>Baldwin Street,</b> Chsn., Public way, from 500 Medford Street to 463 Rutherford Avenue.	2	7	1	1	02129
<b>*Back Street,</b> B.P., Private way, from Embankment Road to Charlesgate East and after an interval, from Charlesgate West to Granby Street.						<b>Baldwin Street,</b> H.P., Private way, from 43 Suncrest Road to northwesterly at the M.B.T.A. Railroad.	18	5	5	8	02126
From Clarendon Street to Embankment Road. From Clarendon Street to Exeter	5	6	8	1	02116	<b>Balfour Street,</b> Dor., Public way, from opposite 7 Dalkeith Street to 99 Wayland Street.	13	1	7	3	02125
Street. From Exeter Street to Gloucester	5	7	8	1	02116	Balina Place, Dor., Public way, from 179 Norfolk Street to approximately 184 feet	10	1	,	5	02120
Street. From Charlesgate East to Gloucester Street.	5 5	8 9	8 8	1	02116 02215	northwesterly at the M.B.T.A. Railroad.	17	7	4	7	02124
From Charlesgate West to Granby Street.	5	10	8	1	02215	<b>Ball Street,</b> Rox., Public way, from Shawmut Avenue opposite Hammond Street to opposite 2000 Washington Street.	9	3	7	10	021119
*Badger Place, Chsn., Private way, from 65 Green Street to northwesterly.	2	4	1	1	02129	Ballard Street, W.R., Public way, from 804 Centre Street to 29 Custer Street.	19	9	6	2	02130
<b>Badger Road,</b> H.P., Public way, from 16 Cranmore Road to near 200 Wakefield Avenue.	18	17	5	8	02136	*Ballard Way, W.R., Private way, from 31 Jamaica Street to northeasterly.	11	9	6	2	02130
<b>Bagnal Street,</b> Bri., Public way, from 16 Aldie Street to 48 Holton Street.	22	2	9	4	02130	<b>Ballou Avenue</b> , Dor., Public way, from opposite 95 Willowwood Street to between 52 and 70 Woodrow Avenue.					
<b>Bailey Street,</b> Dor., Public way, from 1931 Dorchester Avenue to 824 Washington Street.	17	11	4	7	02124	1 - 27 2 - 162, 31 - 163	14 14	10 13	4 4	7 7	02124 02124

Street	Wd	Prec	Dist	PW	D Zip	Street	Wd	Prec	Dist	PWD	Zip
*Ballou Place, Dor., Private way, from 14 Ballou Avenue to southeasterly at the M.B.T.A. Railroad. Odd	14	13	4	7	02124	<b>Barnes Street,</b> W.R., Private way, from Durant Street to approximately 95 feet southeast of Berwick Street.	20	17	6	6	02132
Even	14	10	4	7	02124	<b>*Barrett Avenue,</b> S.B., Private way, from 211 M Street to westerly.	7	1	2	5	02127
<b>*Balmoral Park</b> , S.B., Private way, from 667 East Eighth Street to southerly.	7	1	2	5	02127	<b>Barrington Road,</b> Dor., Public way, from 16 Beaumont Street to Elmer Road opposite Rundel Park.	16	8	3	7	02124
<b>Balsam Street,</b> Dor., Public way, from 1090 Blue Hill Avenue to opposite 40 Irma Street.	14	12	4	7	02124	Barrows Street, Bri., Public way, from opposite 40 Armington Street to 514	10	0	5	1	02124
<b>Bancroft Street,</b> Rox., Public way, from 1891 Columbus Avenue to 43 West Walnut Park.	11	4	6	10	02119	Cambridge Street. Barry Park, Dor., Public way, from 12 Borry Street to approximately 152 foot	21	6	9	4	02134
<b>Banfield Avenue,</b> Dor., Public way, from 17 Wooddale Avenue to approximately 413						<ul><li>Barry Street to approximately 152 feet southeasterly.</li><li>Barry Street, Dor., Public way, from 425</li></ul>	15	3	3	3	02125
feet northeasterly.	18	2	4	7	02126	Quincy Street to 42 Richfield Street. 1 - 61, 8 - 64	15	3	3	3	02125
<b>Bangor Road,</b> W.R., Public way, from 26 Bonad Road to 167 Russett Road.	20	19	6	6	02132	69 - 95, 74 - 104 97 - 109	15 15	2 1	4 3	3 3	02125 02125
*Banks Street, W.R., Private way, from 65 Brook Farm Road to 33 Furbush Road.	20	17	6	6	02132	<b>Barry Street</b> , H.P., from 1378 River Street to southeasterly at the M.B.T.A. Railroad.					
<b>Banton Street,</b> Dor., Public way, from 1815 Dorchester Avenue to approximately 332 feet northwesterly at the M.B.T.A. Railroad.	16	3	3	7	02124	Public way, from 1378 River Street to 42 Business Street. *Private way, from 42 Business Street to southeasterly at the M.B.T.A. Railroad.	10	10	_	0	00106
<b>Bantry Way</b> , S.B., Public way, from 734 East Eighth Street to 183 N Street.	7	1	2	5	02127	Odd Even	18 18	19 18	5 5	8 8	02136 02136
<b>Barbara Street,</b> W.R., Public way, from 413 Centre Street to 404 South Huntington						<ul> <li>*Barstow Street, Bri., Private way, from 36 Saunders Street to northwesterly.</li> <li>*Bartlett Avenue, W.R., Private way, from</li> </ul>	21	6	9	4	02134
Avenue. Barclay Road, W.R., Public way, from opposite 537 La Grange Street to approximately 355 feet southwesterly.	19 20	3 13	6 6	2	02130 02132	40 and 41 Billings Street to northeasterly and southwesterly. <b>Note;</b> Bartlett Avenue, goes in two different directions, from 40 Billings Street					
<ul> <li>*Bard Avenue, Rox., Private way, from 235 Dudley Street to southwesterly.</li> </ul>	8	4	7	10	02132	to northeasterly and from 41 Billings Street to southwesterly.	20	16	6	6	02132
<b>Bardwell Street</b> , W.R., Public way, from 20 Ballard Street to 39 South Street.	19	9	6	2	02130	<b>Bartlett Place,</b> B.P., from 98 Salem Street to 18 Cooper Street and 13 Wiget Street. Public way, from 98 Salem Street to					
<b>Barker Street,</b> Bri., Public way, from opposite 80 Goodenough Street to 109 Parsons Street.	22	12	9	4	02135	approximately 50 feet northwesterly. *Private way, from the end of the public way to 18 Cooper Street and 13 Wiget Street.	3	4	1	1	02113
<b>*Barlow Street,</b> W.R., Private way, from 28 and 29 Wachusett Street to southeasterly and northwesterly.						<b>Bartlett Street,</b> Chsn., Public way, from 30 Monument Square to 55 School Street and after an interval, from 18 Pearl Street to 37	5	-	I	1	02115
<b>Note;</b> Barlow Street, goes in two different directions, from 28 Wachusett Street to approximately 206 feet southeasterly and from 29 Wachusett Street to approximately						Walker Street. 1 - 41 2 - 26 30 - 76, 45 - 91	2 2 2	4 3 5	1 1 1	1 1 1	02129 02129 02129
195 feet northwesterly.	19	7	6	2	02130	80 - 122, 97 - 125	2	6	1	1	02129
<b>Barna Road,</b> Dor., Public way, from opposite 27 Galty Avenue to opposite 19 Range Road.	17	4	3	7	02124	<b>Bartlett Street,</b> Rox., Public way, from near 3 Dudley Street at 1 John Eliot Square to 2499 Washington Street.	9	5	7	10	02119
<b>*Barnard Place,</b> S.B., Private way, from 597 East Second Street to southerly.	6	5	2	5	02127	<b>Bartlett Station Drive,</b> Rox., Public way, from Bartlett Street to Washington Street.	9	5	7	10	02119
<b>*Barnard Place,</b> S.B., Private way, from 540 East Third Street to northerly.	6	5	2	5	02127	<b>Basile Street,</b> W.R., Public way, from 14 Lindall Street to 4196 Washington Street.	19	13	5	2	02131
<b>Barnes Avenue,</b> E.B., Public way, from Shawsheen Road to approximately 110 feet southwest of 3 Thurston Street and from 44						<b>Basto Terrace,</b> W.R., Public way, from 835 South Street to approximately 328 feet northeasterly.	20	4	5	2	02131
Barnes Avenue to approximately 85 feet northeasterly at the M.B.T.A. Railroad.	1	12	1	9	02128						

Street	Wd	Prec	Dist	PW	D Zip	Street	Wd	Prec	Dist	PWD	Zip
<b>Batchelder Street,</b> Dor., Public way, from 69 Burrell Street to 68 Clifton Street. 1 - 15, 2 - 30 17 - 71, 34 - 62	8 8	5 6	7 7	3 3	02125 02119	Beach Street, B.P., Public way, from 727 Atlantic Avenue to 684 Washington Street. Note; the portion of Albany Street, from Hudson Street to the John F. Fitzgerald Expressway Surface Road, is closed to					
<b>Bateman Street</b> , H.P., W.R., Public way, from 583 Beech Street to 20 Grassmere Road.						vehicular traffic, it is open to pedestrian traffic only.	3	8	2	1	02111
1 - 89, 2 - 104 91 - 119, 106 - 120	18 18	22 22	5 5	8 8	02131 02136	<b>Beach Street,</b> Dor., Public way, from 193 Freeport Street to 37 Park Street.	16	2	3	7	02122
<b>Bateswell Road,</b> Dor., Public way, from 68 Beaumont Street to opposite 72 Elmer Road.	16	8	3	7	02124	<b>Beacham Street,</b> Chsn., Public way, from 20 Arlington Avenue to Cambridge Street.	2	7	1	1	02129
<b>Battery Street,</b> B.P., Public way, from 441 Hanover Street to approximately 242 feet northeast of 357 Commercial Street.	10	0	5	,	02124	<b>Beach Point Place,</b> Dor., Private way, from Harbor Point Boulevard to Ocean View Drive.	13	3	3	3	02125
1 - 41 2 - 50	3 3	1 2	1 1	1 1	02109 02109	<b>Beachview Road,</b> E.B., Public way, from 63 Montmorenci Avenue at Drumlin Road to 63 Orient Avenue.	1	14	1	9	02128
<ul> <li>Battery Wharf, B.P., Private way, from opposite 390 Commercial Street to northeasterly.</li> <li>Batterymarch Street, B.P., Public way, from 174 High Street to Water Street at 1 Liberty Square.</li> </ul>	3	2	1	1	02109	<b>Beacon Street,</b> B.P., Bri., Public way, from opposite 58 Tremont Street to the Boston and Brookline Boundary Line (at St. Mary's Street) and after an interval (Beacon Street passes through the Town of Brookline), from the Boston and Brookline					
<b>Note;</b> there is a branch to Batterymarch Street, from 42 Batterymarch Street to 75 Broad Street, this branch, is part of the Public way.	3	6	1	1	02109	Boundary Line (at Ayr Road) to the Boston and Newton Boundary Line (at Stone Avenue). <b>Note;</b> the portion of Beacon Street, from 700 Beacon Street to approximately 440					
<b>Baxter Street,</b> S.B., Public way, from opposite 62 C Street to opposite 207 E Street.	6	2	2	5	02127	feet southwest of Mountfort Street, is under the care, control and custody of the MassDOT.					
<b>*Bay Street,</b> B.P., Private way, from 56 Fayette Street to southeasterly.	5	1	2	1	02116	1 - 7, 2 - 22, 9 - 25 27 - 65, 28 - 66 67 - 99, 68 - 98	3 5 5	6 3 5	1 8 8	1 1 1	02108 02108 02108
<b>Bay Street,</b> Dor., Public way, from 1152 Dorchester Avenue to approximately 90 feet southeast of South Sydney Street at the M.B.T.A. Railroad.						100 - 180, 101 - 201 182 - 280, 203 - 297 282 - 400, 299 - 399 401 - 489, 402 - 504	5 5 5 5	6 7 8 9	8 8 8 8	1 1 1 1	02116 02116 02116 02115
1 - 69, 2 - 34 40 - 70	15 13	6 10	3 3	3 3	02125 02125	491 - 535, 504 - 538 541 - 721, 590 - 722	5 5	9 10	8 8	1 10	02215 02215
<b>Bayard Street,</b> Bri., Public way, from 21 Myrick Street to 243 North Harvard Street.	22	1	9	4	02134	776 - 880, 777 - 843 845 - 925, 896 - 930 1862A - 1868, 1914 - 1960	21 21 21	2 14 14	8 9 9	4 4 4	02215 02146 02146
<b>Bayside Street,</b> Dor., Public way, from 183 Savin Hill Avenue to approximately 279 feet southwesterly at the McConnell Park.	13	10	3	3	02125	1927 - 1975 1962 - 2002 1977 - 2193	21 21 21	14 15 16	9 9 9	4 4 4	02146 02146 02146
*Bay State Place, S.B., Private way, from 543 East First Street to southerly.	6	5	2	5	02127	2496 2498 - 2506	21 21	16 16	9 9	4 4	02167 02146
<b>Bay State Road,</b> B.P., Public way, from opposite 583 Beacon Street at Charlesgate West to Granby Street.						<b>Beacon Street,</b> H.P., Public way, from 172 Fairmount Avenue to the Boston and Milton Boundary Line.	18	16	9	4	02136
1 - 217, 2 - 214 225 - 233, 226 - 232	5 21	10 2	8 8	10 10	02215 02215	<b>*Beal Place,</b> H.P., Private way, from 20 Imbaro Road to southeasterly.	18	19	5	8	02136
<b>Bayswater Street</b> , E.B., from 1035 Saratoga Street near Barnes Avenue to southeast of 36 Annavoy Street. Public way, from 1035 Saratoga Street to 36						<b>Beale Street,</b> Dor., Public way, from 1996 Dorchester Avenue to approximately 551 feet northeasterly at the M.B.T.A. Railroad.	16	8	3	7	02124
<ul> <li>Annavoy Street.</li> <li>*Private way, from 36 Annavoy Street to southeasterly.</li> </ul>	1	12	1	9	02128	<b>Bearse Avenue,</b> Dor., Public way, from near 30 Medway Street to approximately 320 feet northeast of Butler Street at the Neponset River Reservation.	17	13	3	7	02124
*Bay View Place, S.B., Private way, from 558 East Eighth Street to northerly.	7	2	2	5	02127	Beatty Circle, Dor. Note; see Dr. Mary Moore Beatty Circle.					
						<b>Beaufield Street,</b> Dor., Public way, from 27 Granite Avenue to approximately 304 feet southwesterly.	16	11	3	7	02124

Street	Wd	Prec	Dist	PWI	D Zip	Street	Wd	Prec I	Dist	PWD	Zip
*Beauford Lane, Dor., Private way, from Dacia Street between Dewey Street and Woodcliff Street to opposite 120 Howard Avenue.	13	1	7	10	02125	<b>Beechmont Street,</b> H.P., Public way, from Beechmont Footway to near 141 Sherrin Street at Goff Street.	18	22	5	6	02136
<b>Beaufort Road,</b> W.R., Public way, from 539 Centre Street to Lakeville Road.	19	5	6	2	02120	<b>Beechmont Terrace</b> , H.P., Public way, from 758 Beechmont Street to approximately 668 feet northeasterly and northwesterly.	18	22	5	6	02136
<b>Beaumont Street,</b> Dor., Public way, from 697 Adams Street to 26 Carruth Street.	16	8	3	7	02124	<b>Beechwood Street,</b> Dor., Private way, from opposite 50 Wilrose Street to					
*Beaver Place, B.P., Private way, from 71 Brimmer Street to David G. Mugar Way.	5	5	8	1	02108	southwesterly. *Beechwood Street, Dor., Private way,	14	1	4	3	02121
<b>Beaver Street,</b> B.P., Public way, from 91 Beacon Street to opposite 25 Beaver Place.	5	5	8	1	02108	from opposite 201 Geneva Avenue to Jeanne Drive.	14	1	4	8	02121
<b>Beaver Street,</b> H.P., from Enneking Parkway to opposite 244 Reservation Road.						<b>Beethoven Street,</b> W.R., Public way, from opposite 4 Arcadia Street to 3099 Washington Street.	11	4	6	6	02119
Public way, from opposite 244 Reservation Road to approximately 525 feet northeast of 45 Cleveland Street.						<b>Belden Square,</b> Dor., Public way, from 15 Belden Street to Ramsey Street.	7	10	7	3	02125
*Private way, from the end of the public way to Enneking Parkway.	18	12	5	8	02136	<b>Belden Street,</b> Dor., Public way, from 764 Dudley Street to 20 Humphreys Street.	7	10	7	3	02125
<b>Beck Street,</b> E.B., Public way, from Bremen Street to between 481 and 570 Chelsea Street.						<b>Belfort Street</b> , Dor., Public way, from 1048 Dorchester Avenue to opposite 75 Saxton Street.					
East side.	1	11	1	9	02128	1 - 43	13	9	3	3	02125
West side.	1	10	1	9	02128	2 - 60	13	8	3	3	02125
<b>Becket Street,</b> Dor., Public way, from 338 Gallivan Boulevard to 3 Van Winkle Street.	16	11	3	7	02124	45 - 53 Belgrade Avenue, W.R., Public way, from 1736 Centre Street to 760 South Street.	13	10	3	3	02125
<b>Beckler Avenue,</b> S.B., Public way, from 292 K Street to approximately 221 feet northeasterly.	6	6	2	5	02127	<b>Note;</b> there is a branch to Belgrade Avenue, from 412 Belgrade Avenue to Beech Street at Kenneth Street.					
<b>*Beckwith Street,</b> Dor., Private way, from Hillsboro Street to 9 Harrow Street and from 24 Harrow Street to approximately 88	_		_	_		1 - 207, 2 - 232 209 - 347, 234 - 338 340 - 370, 349 - 365 392 - 404, 399 - 447	20 20 20 20	2 8 8 7	5 5 5 6	6 6 6	02131 02131 02132 02132
feet northwesterly.	7	10	7	7	02125	408 - 420	20	11	6	6	02132
<b>Bedford Street,</b> B.P., Public way, from 50 Chauncy Street to 125 Summer Street at Church Green.	3	8	2	1	02111	434 - 446 <b>*Belgrade Terrace,</b> W.R., Private way,	20	18	6	6	02132
<b>Beech Street,</b> H.P., W.R., Public way, from Beechmont Footway to 408 Belgrade Avenue at Kenneth Street.						from 361 Belgrade Avenue to approximately 125 feet northeasterly at the M.B.T.A. Railroad.	20	8	5	6	02132
58 - 64	20	7	6	6	02132	Belgravia Place, B.P., Private way, from 19					
59 - 67	20	11	6	6	02132	Charter Street to northeasterly.	3	1	1	1	02113
92 - 184, 93 - 203	20	8	5	6	02131	*Bell Court, S.B., Private way, from 104 D					
186 - 370, 205 - 319	20	9	5	6	02131	Street to 70 Old Colony Avenue.	6	2	2	5	02127
325 - 573 374 - 580	18 18	11 10	5 5	6 6	02131 02121	Bellaire Road, W.R., Public way, from					
577 - 665, 584 - 664 Beechcroft Street, Bri., Public way, from	18	22	5	6	02121	opposite 19 Burnside Avenue to 47 Cerdan Avenue.	20	6	6	6	02131
272 Faneuil Street to 505 Washington Street.	22	10	9	4	02135	Bellamy Street, Bri., from 51 Burton Street to easterly.					
<b>Beecher Street,</b> W.R., Public way, from 50 Boylston Street to 95 Paul Gore Street.	19	1	6	2	02130	Public way, from 51 Burton Street to Matchett Street. *Private way, from Matchett Street to					
<b>Beech Glen Street,</b> Rox., Public way, from 60 Fort Avenue to 165 Highland Street.	11	1	7	10	02119	easterly. Belle Avenue, W.R., Public way, from 84	22	13	9	4	02135
<b>Beechland Circle,</b> W.R., Public way, from Beechland Circle to between and opposite 4555 and 4577 Washington Street. <b>Note;</b> this street, was formerly called Beechland Street.	18	11	5	6	02131	Baker Street to opposite 80 Northdale Road. Bellevue Street, Dor., Public way, from 89 Barry Street to 435 Columbia Road.	20	16	6	6	02132
Beechmont Footway, H.P., Public way,	18	11	5	6	02131	1 - 145, 2 - 20 24 - 34	15 15	1 4 2	3 3 2	3 3 2	02125 02125 02125
from near 665 Beech Street to near 705 Beechmont Street.	18	22	5	6	02136	36 - 80 82 - 104	15 15	3 2	3 4	3 3	02125 02125

Street	Wd	Prec	Dist	PW	D Zip	Street	Wd	Prec	Dist	PWD	Zip
<b>Bellevue Street,</b> W.R., Public way, from 89 Bellevue Hill Road to 1942 Centre Street. 1 - 5, 2 - 6	20	12	6	6	02132	<b>Bentham Road,</b> Dor., Public way, from opposite 50 Draper Street to between 97 and 107 Mt. Ida Road.	15	9	3	3	02122
13 - 223, 68 - 226 14 - 60 225 - 327, 228 - 328	20 20 20	14 11 10	6 6 6	6 6 6	02132 02132 02132	Bentley Street, Bri., Public way, from 35 Henshaw Street to 22 Sparhawk Street.	22	3	9	4	02135
Bellevue Hill Road, W.R., from 87 La Grange Street to 767 West Roxbury Parkway.						Benton Street, Rox., Public way, from 716 Columbus Avenue to 981 Tremont Street.	9	4	7	10	02120
<b>Note;</b> this is a park road, under the care, control and custody of the D.C.R.	20	10	6	6	02132	Beram Avenue, W.R., Public way, from 417 Beech Street to Beechland Circle.	18	11	5	6	02131
<b>Bellflower Street,</b> Dor., Public way, from 134 Boston Street to 769 Dorchester Avenue.	7	8	2	3	02125	Berkeley Street, B.P., Public way, from James J. Storrow Memorial Drive to 505 Tremont Street. Note; the portion of Berkeley Street, from					
<b>Bellingham Place,</b> B.P., Private way, from 85 Revere Street to northwesterly.	5	4	8	1	02114	Beacon Street to the James J. Storrow Memorial Drive, is under the care, control and custody of the D.C.R.					
<b>Bellvista Road,</b> Bri., Public way, from 198 Allston Street to the Boston and Brookline Boundary Line.	21	8	9	4	02146	<b>Note:</b> the portion of Berkeley Street, from a point approximately 55 feet northwest of Cortes Street to approximately 252 feet southeasterly, is under the care, control and					
*Belmont Place, E.B., Private way, from 122 Everett Street to northeasterly.	1	2	1	1	02128	custody of the MassDOT. 1 - 221, 2 - 140 142 - 218	5 4	1 2	2 2	1 1	02116 02116
<b>Belmont Street,</b> Chsn., Public way, from 295 Bunker Hill Street to between 354 and 412 Medford Street.	2	5	1	1	02129	224 - 308, 225 - 307 <b>*Berkshire Street,</b> Dor., Private way, from	5	6	8	1	02116
<b>Belmore Terrace,</b> W.R., Public way, from 14 Boylston Street to 15 Oakview Terrace.	19	1	6	2	02130	79 Beaumont Street to 33 Westmoreland Street.	16	8	3	7	02124
Belnap Road, H.P., Public way, from 6 Eastmont Road to 80 Leighton Road.	18	19	5	8	02136	<b>Bernard Street,</b> Dor., Public way, from 144 Harvard Street to approximately 1,000 feet southeast of 91 Talbot Avenue at the					
<b>Belnel Road,</b> H.P., Public way, from 57 Osceola Street to between 36 Poydras Street and 750 River Street.	18	5	5	8	02126	M.B.T.A. Railroad. 1 - 19 2 - 164, 43 - 93	14 14	2 2	4 4	3 3/7	02124 02124
<b>Belton Street,</b> Dor., Public way, from 629 Gallivan Boulevard to 184 Milton Street.	16	12	3	7	02124	21 - 41 95 - 159	14 14	7 10	4 4	3 7	02124 02124
Belvidere Street, B.P., Rox., Public way, from opposite 120 Huntington Avenue at West Newton Street to 154 Massachusetts						Bernardo O'Higgins Circle, Bri., at the junction of Kilsyth Road and Lanark Road.	21	12	9	4	02146
Avenue. 1 - 71, 2 - 42	4	6	8	1	02115	Bernice Street, Dor., Private way, from 65 Ashland Street to southerly.	16	2	3	7	02122
50 - 108 75 - 123	4 4	2 5	2 7	1 1	02115 02115	*Berry Street, Dor., Private way, from 47 Redfield Street to southeasterly.	16	10	3	7	02122
<b>Bennet Place,</b> E.B., Private way, from 24 White Street to northerly.	1	8	1	9	02128	Bertram Street, Bri., Public way, from 210 North Harvard Street to 9 Travis Street.	22	1	9	4	02134
<b>Bennet Street,</b> B.P., Public way, from between and opposite 150 and 200 Harrison Avenue to approximately 240 feet	3	8	2	1	02111	Bertson Avenue, W.R., Public way, from opposite 180 Dent Street to 632 La Grange Street. Odd	20	17	6	6	02132
northwesterly. Bennett Street, Bri., Public way, from 359 Market Street to 91 Oakland Street.	3	0	2	1	02111	Even Berwick Street, W.R., Public way, from 382	20	12	6	6	02132
1 - 27, 41 - 89 2 - 38, 29 - 37	22 22	12 3	9 9	4	02135 02135	Baker Street, W.R., Public way, from 382 Baker Street, W.R., Public way, from 38	20	17	6	6	02132
<ul><li>42 - 126, 95 - 131</li><li>Bennington Street, E.B., Public way, from 2 Porter Street at Central Square to the Boston and Revere Boundary Line.</li></ul>	22	10	9	4	02135	Aldrich Street to 317 Cornell Street. 1 - 49 2 - 78 57 - 79	20 20 20	9 8 2	5 5 5	6 6 6	02131 02131 02131
1 - 125, 2 - 200 149 - 187 202 - 466, 215 - 465 467 - 619, 468 - 704 621 - 1349, 1170 - 1350 708 - 1154	1 1 1 1 1 1	6 5 10 11 12 13	1 1 1 1 1	9 9 9 9 9	02128 02128 02128 02128 02128 02128 02128	<b>Bethune Way</b> , Rox., Public way, from Eustis Street between 1010 Harriosn Avenue and opposite 36 Dearborn Street to opposite 93 Zeigler Street.	8	4	7	10	02119
<b>Benson Street,</b> Bri., Public way, from 32 Antwerp Street to 35 Litchfield Street.	22	5	9	4	02135						

Street	Wd	Prec	Dist	PWI	) Zip	Street	Wd	Prec	Dist	PWD	Zip
<b>Beverly Street,</b> B.P., from Causeway Street between Haverhill Street and Medford Street to opposite 45 North Washington Street.						<b>*Biosquare Drive,</b> B.P., Private way, from East Concord Street at the rear of 710 Albany Street to Frontage Road (Southbound side).	8	1	2	5	02118
<b>Note;</b> this street, is under the care, control and custody of the MassDOT.	3	4	1	1	02114	*Birch Road, W.R., Private way, from Dana Road at the rear and opposite of 241	20	15	C	ſ	02122
<b>Bexley Road,</b> W.R., Public way, from 122 Florence Street to 4164 Washington Street.	19	13	5	2	02131	Cottage Road to 165 Grove Street. <b>Birch Street,</b> W.R., Public way, from 166	20	15	6	6	02132
<b>Bickford Avenue,</b> Rox., Public way, from 107 Heath Street to 36 Wensley Street. Odd	10	5	8	10	02120	Durnell Avenue to 760 South Street. <b>Birchcroft Road,</b> H.P., Public way, from 40	20	2	5	6	02131
Even	10	6	6	10	02120	Blake Street to approximately 150 feet northwest of 38 Pinewood Street.	18	6	5	8	02126
<b>Bickford Street,</b> Rox., Public way, from between and opposite 288 and 296 Centre Street to opposite 89 Heath Street.						<b>Birchland Avenue,</b> W.R., Public way, from 77 Cass Street to 39 Johnson Street.	20	16	6	6	02132
1 - 21, 2 - 116 31 - 115	10 10	7 6	6 6	10 10	02130 02130	<b>Birchland Terrace,</b> W.R., Public way, from 45 Birchland Avenue to approximately 155 feet northwesterly.	20	16	6	6	02132
<b>Bicknell Street,</b> Dor., Public way, from opposite 31 Bradshaw Street to 165 Harvard Street.						<b>Birchwood Street,</b> W.R., Public way, from 351 Grove Street to 5268 Washington					
Odd Even	14 14	2 7	4 4	3 3	02121 02121	Street. *Bird Place, W.R., Private way, from 1931	20	15	6	6	02132
Bigelow Circle, Bri., Public way, from 129 Bigelow Street to approximately 180 feet						Centre Street to northwesterly.	20	12	6	6	02132
southeasterly. Bigelow Street, Bri., Public way, from 71	22	7	9	4	02135	<b>Bird Street,</b> Dor., Public way, from 21 Hancock Street to 160 Magnolia Street. 1 - 53	13	5	7	3	02125
Brooks Street to opposite 602 Washington Street.						2 - 102, 61 - 103 109 - 137, 110 - 138	15 13	1 4	3 7	3 3	02125 02125
2 - 118 3 - 205 128 - 260	22 22 22	13 7 11	9 9 9	4 4 4	02135 02135 02135	Birmingham Parkway, Bri. Note; see Leo M. Birmingham Parkway.					
<b>*Billings Lane,</b> W.R., Private way, from 251 Pond Street to approximately 608 feet				·	02100	*Biscoe Place, Chsn., Private way, from 56 Russell Street to southwesterly.	2	6	1	1	02129
northerly. Billings Street, W.R., Public way, from 102	19	2	6	6	02130	<b>Bishop Street,</b> W.R., Public way, from 15 Everett Street to 6 Newbern Street.	19	6	6	2	02130
Oakmere Street to 304 Spring Street. Bilodeau Road, Dor., Public way, from 36	20	16	6	6	02132	<b>Bishop Joe L. Smith Way,</b> Dor., Public way, from between 74 and 91 Geneva Avenue to 98 Washington Street.	14	3	4	3	02121
Washington Street to approximately 250 feet northeasterly.	14	3	4	3	02121	*Bismarck Street, Dor., Private way, from 755 Cummins Highway to approximately	14	5	4	5	02121
<b>Biltmore Street,</b> W.R., Public way, from 258 Chestnut Avenue to 291 Lamartine Street.						142 feet southwest of 80 Fairlawn Avenue. Bismarck Street, W.R., Public way, from	18	21	5	8	02126
Odd Even	19 19	4 6	6 6	2 2	02130 02130	173 Boylston Street to Porter Street. Bispham Street, Dor., Public way, from 60	11	6	6	6	02130
<b>Binford Street,</b> S.B., from a point approximately 499 feet northwest of and						Gibson Street to 112 Park Street. Blaban Place, Chsn., Private way, from 92	16	1	3	7	02122
between 200 and 300 A Street to approximately 300 feet southeast of and between 200 and 300 A Street.						Pearl Street to northwesterly. Black Falcon Avenue, S.B., Private way,	2	5	1	1	02129
Public way, from between 200 and 300 A Street to approximately 499 feet						from 1 Design Center Place to easterly.	6	1	2	5	02210
northwesterly. *Private way, from between 200 and 300 A Street to approximately 300 feet						*Blackfan Circle, Rox., Private way, from 283 Longwood Avenue to approximately 373 feet northeasterly.	4	10	8	10	02115
southeasterly. <b>Binney Street,</b> Rox., from near and opposite	6	1	2	5	02210	*Blackfan Street, Rox., Private way, from 300 Longwood Avenue to southwesterly.	4	10	8	10	02115
74 Fenwood Road to northeast of 333 Longwood Avenue. Public way, from near and opposite 74 Fenwood Road to 333 Longwood Avenue.						<b>Blackinton Street,</b> E.B., Public way, from between 1072 and 1088 Bennington Street at Ashley Street to opposite 202 Leyden Street.	1	13	1	9	02128
*Private way, from 333 Longwood Avenue to northeasterly.	4	10	8	10	02115	<b>Blackstone Street,</b> B.P., Public way, from North Street opposite Clinton Street to Sudbury Street at Haymarket Square.	3	6	1	1	02109

Street	Wd	Prec	Dist	PWI	D Zip	Street	Wd	Prec	Dist	PWD	Zip
Blackwell Street, Dor., Public way, from near 4 Bowman Street to 321 Neponset						<b>Bluefield Terrace,</b> Dor., Public way, from 75 Gladeside Avenue to 34 Ridgeview					
Avenue.	16	10	3	7	02122	Avenue.	18	4	4	7	02126
<b>Blackwood Street,</b> B.P., Public way, from 158 St. Botolph Street to approximately 266 feet southeasterly at the M.B.T.A. Railroad.	4	5	7	1	02115	Blue Hill Avenue, Dor., Rox., W.R., Public way, from 409 Dudley Street to 530 River Street at Mattapan Square. Note; the bridge crossing over the					
<b>Blagden Street,</b> B.P., Public way, from 90 Exeter Street to 1 Huntington Avenue.	4	2	2	10	02116	M.B.T.A. Railroad, near Woodhaven Street, is under the care, control and custody of the MassDOT.					
Blaine Street, Bri., Public way, from 120 Braintree Street to approximately 405 feet southwesterly.	22	2	9	4	02134	Franklin Park side. 1 - 65, 35 - 130 2 - 34	12 8 8	7 7 5	3 7 7	3/10 3/10	02121 02119 02119
Blake Street, Dor., H.P., Public way, from 146 Greenfield Road to 811 River Street.						67 - 249 134 - 218, 230 - 292 253 - 279 281 - 345	12 13 12 12	4 1 6 6	7 7 7 7	3/10	02119 02119 02119 02121
1 - 47 2 - 150, 49 - 153	18 18	5 6	5 5	8 8	02126 02126	294 - 310 312 - 428	13 14	1 1	7 4	3/10	02121 02121
Blakemore Street, W.R., Public way, from opposite 225 Florence Street to 435 Hyde Park Avenue. From Florence Street to the M.B.T.A.						347 - 451 430 - 476 453 - 577 478 - 658	12 14 12 14	2 1 7 3	7 4 7 4	3/10 3/10 3/10 3/10	02121 02121 02121 02121
Railroad, Odd. From Florence Street to the M.B.T.A.	19	13	5	2	02131	660 - 680 682 - 760	14 14	6 7	4 4	3 3	02121 02121
Railroad, Even. From Hyde Park Avenue to the	19	10	5	2	02131	762 - 788 783 - 939, 798 - 870	14 14	7 9	4 4	3 7	02124 02124
M.B.T.A. Railroad, Odd. From Hyde Park Avenue to the	19	12	6	2	02131	890 - 966 947 - 1141	14 14	10 11	4 4	7 7	02124 02124
M.B.T.A. Railroad, Even.	18	7	5	2	02131	968 - 1138 1140 - 1170	14 14	12 13	4 4	7 7	02124 02124
<b>Blakeville Street,</b> Dor., Public way, from 150 Bowdoin Street to 58 Olney Street.	15	2	4	3	02121	1143 - 1175 1177 - 1305 1178 - 1246	14 14 14	14 14 5	4 4 4	7 7 7	02124 02126 02126
<b>Blanchard Street,</b> Rox., Public way, from 64 Bartlett Street to 40 Norfolk Street.	9	5	7	3	02119	1248 - 1282 1284 - 1376	14 18	14 2	4 4	7 7	02126 02126
Blanche Street, Dor., Public way, from opposite 55 Everdean Street to 116 Victory Road.	16	2	3	7	02122	1323 - 1357 1379 - 1473, 1410 - 1468 1489 - 1537, 1510 - 1520 1526 - 1680, 1539 - 1671	14 18 18 18	8 3 21 4	4 5 5 4	7 7 7 7	02126 02126 02126 02126
<b>Blandford Street Steps</b> , B.P., Public way, from near 700 Beacon Street at the bridge crossing over the Massachusetts Turnpike to Blandford Street (Now Discontinued).	5	10	8	1	02215	<b>Blue Hills Parkway,</b> Dor., from near 530 River Street at Mattapan Square to the Boston and Milton Boundary Line. <b>Note;</b> this is a park road, under the care,					
<b>Blanvon Road,</b> W.R., Public way, from 299 Hyde Park Avenue to approximately 208 feet northwesterly at the M.B.T.A.						control and custody of the D.C.R. *Blue Jay Circle, W.R., Private way, from	18	4	4	7	02126
Railroad. Odd	19	7	6	2	02130	West Main Street to West Main Street. *Blue Ledge Drive, W.R., Private way,	14	9	4	7	02124
Even	19	12	6	$\frac{2}{2}$	02130	from East Boundary Road to opposite 4607 Washington Street.	18	11	5	6	02131
<b>Blenford Road,</b> Bri., Public way, from 125 Colborne Road at 24 Melton Road to the rear of 28 Priscilla Road.						Blue Ledge Terrace, W.R., Private way, from Blue Ledge Drive to southeasterly.	18	11	5	6	02131
28 - 52 33 - 41	21 21	11 13	9 9	4 4	02135 02135	Blue Star Memorial Highway, W.R., from 320 Spring Street to the Boston and					
<b>Bloomfield Street,</b> Dor., Public way, from 451 Geneva Avenue to 50 Greenbrier		_				Dedham Boundary Line. <b>Note;</b> this was a portion of the Veterans of					
Street. Bloomington Street, Dor., Public way, from	17	2	4	3	02124	Foreign Wars Parkway, that was re-named, under Chapter 435 of the Acts of 1947. <b>Note;</b> this highway, is under the care,					
32 Tolman Street to 985 William T. Morrissey Boulevard.	16	10	3	7	02122	control and custody of the MassDOT. *Blueview Circle, W.R., Private way, from	20	16	6	6	02132
<b>Blossom Court,</b> B.P., Public way, from Blossom Street between Emerson Place and William Cardinal O'Connell Way to	~	_	C		0.011	<ul> <li>5 Blueview Road to approximately 330 feet southerly.</li> <li>*Blueview Road, W.R., Private way, from</li> </ul>	20	3	6	6	02132
approximately 270 feet northeasterly. Blossom Street, B.P., Public way, from	3	5	8	1	02114	West Boundary Road to 74 Woodley Avenue.	20	3	6	6	02132
opposite 236 Cambridge Street to near 275 Charles Street.	3	5	8	1	02114	<b>Board Alley,</b> B.P., Public way, from 237 Hanover to southeasterly.	3	3	1	1	02113

S	Street	Wd I	Prec	Dist	PWI	) Zip	Street	Wd	Prec l	Dist 1	PWD	Zip
Ford Street at 970	.B., Public way, from 2 Saratoga Street to near William F. McClellan	1	13	1	9	02128	<b>Boston Wharf Road,</b> S.B., Public way, from Seaport Boulevard to approximately 300 feet southwest of 381 Congress Street at West Service Road.	3	6	1	5	02210
	R., Public way, from 40 o opposite 45 Pheasant	20	10	6	6	02132	<b>Bostonia Avenue,</b> Bri., Public way, from 54 Breck Avenue to approximately 285 feet southeast of 12 Regal Street.	22	4	9	4	02135
Bodwell Street, Dor Bird Street to 410 C	., Public way, from 92 olumbia Road.	15	1	3	3	02125	<b>*Boswell Lane,</b> Chsn., Private way, from 146 Bunker Hill Street to Concord Avenue.	2	4	1	1	02129
	V.R., Public way, from to approximately 785	20	5	6	6	02132	<b>Bosworth Street,</b> B.P., from 45 Province Street to 100 Tremont Street. Public way, from 100 Tremont Street to Chapman Place.					
	x., Public way, from t Street to 10 Wyman	10	9	6	2	02130	*Private way, from Chapman Place to 45 Province Street.	3	6	1	1	02108
*Bolton Place, Chs 133 High Street to n	sn., Private way, from ortheasterly.	2	6	1	1	02129	<b>Bothwell Road,</b> Bri., Public way, from 237 Faneuil Street to 19 Hobson Street.	22	10	9	4	02135
Dorchester Street to Second Street at A S							<b>Boulevard Terrace,</b> Bri., Public way, from opposite 196 Allston Street to 1462 Commonwealth Avenue.	21	9	9	4	02134
point approximatel opposite 100 West Street to a point a northwest of oppos	f Bolton Street, from a ly 325 southeast of t Second Street at A pproximately 127 feet site 135 B Street, has						Bourne Street, W.R., Public way, from Neponset Avenue opposite 628 Canterbury Street to 89 Walk Hill Street. 1 - 21. 2 - 216 25 - 215	19 19	7 12	6 6	2 2	02130 02130
been discontinued as 1 - 149, 2 - 144 153 - 245, 156 202 - 314, 253	- 194	6 6 6	1 3 4	2 2 2	5 5 5	02127 02127 02127	<b>Bournedale Road,</b> W.R., Public way, from Northbourne Road opposite 40 Bourne Street to opposite 259 Wachusett Street.	19	12	6	2	02130
from Lower East S Dedham) to a point	am, W.R., Private way, Street (in the Town of t near the rear of 5341 in the City of Boston).	20	15	6	6	02026	<b>Bourneside Street,</b> Dor., Public way, from 114 Melville Avenue to 228 Park Street. 1 - 31. 2 - 40 43	16 17	1	3	7 7	02124 02124
Weld Street to the	Public way, from 443 Boston and Brookline	20	10	<i>,</i>		00120	<b>Boutwell Street,</b> Dor., Public way, from 215 Neponset Avenue to 142 Train Street.	16	7	3	7	02122
	, Public way, from 51 41 Veterans of Foreign	20	19	6	6	02132	<b>Bow Street,</b> H.P., Public way, from opposite 232 Dana Avenue to Garfield Avenue.	18	17	5	8	02136
Wars Parkway.	., Private way, from	20	17	6	6	02132	<b>Bowditch Road,</b> W.R., Public way, from 31 Moss Hill Road to approximately 824 feet northwesterly.	19	2	6	2	02130
Courthouse Way to I	Marina Park Drive.	6	1	2	5	02210	Bowdoin Avenue, Dor., Public way, from	1)	2	0	2	02150
Hanson Street to 2A		3	7	2	1	02118	the junction of 2 Bowdoin Street and 352 Washington Street to 25 Eldon Street.	14	4	4	3	02121
Border Street, E.B. Condor Street to 60 60 - 178, 61 - 1 180 - 270, 219	.77	1 1	4 6	1 1	9 9	02128 02128	<b>Bowdoin Park</b> , Dor., Public way, from 240 Bowdoin Street to approximately 212 feet northwesterly.	15	2	4	3	02122
180 - 270, 219 273 - 399, 274 401 - 447, 402	- 400	1 1 1	7 8	1 1 1	9 9 9	02128 02128 02128	<b>Bowdoin Street</b> , B.P., Public way, from 23 Beacon Street to 106 Cambridge Street.					
716 Columbia Roa Square to opposite at Andrew Square.	S.B., Public way, from ad at Edward Everett 598 Dorchester Avenue						1 - 49, 86 - 88 2 - 72 100 - 156 State House.	3 3 3 5	6 6 3	1 1 1 8	1 1 1 1	02114 02114 02108 02133
1 - 45 2 - 174, 79 - 21 176 - 274, 221		7 7 7	6 8 9	2 2 2	5 3 3	02127 02125 02125	<b>Bowdoin Street,</b> Dor., Public way, from 151 Hancock Street to 352 Washington Street. 1 - 11	17	1	4	3	02124
<b>Boston Fish Pier</b> , S 212 Northern Avenu	B.B., Private way, from to northeasterly.	6	1	2	5	02110	2 - 124 13 - 91	14 15	4 5	4 4	3 3	02124 02124
<b>Boston University</b> Commonwealth Av Boston) to Memoria Cambridge.	<b>Bridge,</b> from 785 renue (in the City of al Drive (in the City of under the care, control						93 - 121 123 -153 130 - 244, 157 - 245 247 - 281 248 - 316, 283 - 329	15 15 15 15 15	5 5 2 7 3	4 4 3 3	3 3 3 3 3	02122 02124 02122 02122 02122 02122
and custody of the D		21	2	8	4	02215	320 - 434, 331 - 431	15	4	3	3	02122

Street	Wd	Prec	Dist	PWI	D Zip	Street	Wd	Prec	Dist	PWD	Zip
<b>Bowen Street,</b> S.B., Public way, from 183 D Street to 157 Dorchester Street. 141 - 192, 148 - 196	6	2	2	5	02127	<b>Boylston Street,</b> W.R., Public way, from 456 Centre Street to 3161 Washington Street.	10	2		2	02120
199 - 243, 201 - 242 252 - 298, 257 - 293	6 7	3 4	2 2	5 5	02127 02127	1 - 27 2 - 56A	19 19	3 1	6 6	2 2	02130 02130
·	/	4	2	5	02127	31 - 107, 58 - 106	19	4	6	$\frac{2}{2}$	02130
<b>Bower Street,</b> Rox., Public way, from 150 Walnut Avenue to 158 Walnut Avenue.	12	5	7	3	02119	119 - 219 120 - 220	11 11	6 4	6 6	2 2	02130 02130
<b>Bowker Street,</b> B.P., Public way, from opposite 24 New Chardon Street to Sudbury Street.	3	6	1	1	02114	<b>Boynton Street,</b> W.R., Public way, from 103 McBride Street to 136 South Street.	11	10	6	2	02130
<b>Bowman Street,</b> Dor., Public way, from 12 Blackwell Street to 35 Chickatawbut Street.	16	10	3	7	02122	<b>Brackett Street, Bri.</b> , Public way, from opposite 357 Faneuil Street to 583 Washington Street.	22	7	9	4	02135
<b>Boxford Terrace,</b> W.R., Public way, from 235 Park Street to approximately 230 feet southwesterly.	20	11	6	6	02132	Bradbury Street, Bri., Public way, from 81 Franklin Street to 52 Mansfield Street. Odd	22	2	9	4	02134
•	20	11	0	0	02152	Even	22	1	8	4	02134
<b>Boyd Street,</b> Dor., Public way, from 106 Dakota Street to 101 Westville Street.	15	5	4	3	02124	<b>Braddock Park</b> , B.P., Public way, from Carleton Street to 437 Columbus Avenue.	4	3	2	1	02116
<ul><li>Boyden Street, Dor., Public way, from 68 Callender Street to 71 Woodrow Avenue.</li><li>Boyle Street, Chsn., Public way, from 29</li></ul>	14	10	4	7	02124	<b>Bradeen Street,</b> W.R., Public way, from 4050 Washington Street to approximately 960 feet southeasterly.	19	11	5	2	02131
Cordis Street, Chan, Table Way, Hold 25 Boyle Way, S.B.	2	3	1	1	02129	Bradeen Street Footway, W.R., Public way, from 60 Bradeen Street to Brookway	10	11	E	2	02121
Note; see Mary Boyle Way.						Terrace.	19	11	5	2	02131
<b>*Boylston Place,</b> B.P., Private way, from 124 Boylston Street to southeasterly.	5	1	2	1	02116	<b>Bradfield Avenue,</b> W.R., Public way, from 1540 Centre Street to 963 South Street.	20	7	6	2	02131
<b>Boylston Place,</b> W.R., Public way, from 156 Boylston Street to approximately 254 feet northeasterly.	11	4	6	2	02130	<b>*Bradford Circle,</b> W.R., Private way, from between 979 and 987 South Street to approximately 175 feet northerly.	20	7	6	2	02131
<b>*Boylston Square,</b> B.P., Private way, from 32 Boylston Street to opposite 660 Washington Street.	3	8	2	1	02116	<b>Bradford Road,</b> Dor., Private way, from 150 River Street to the rear of 168 River Street.	18	1	4	7	02126
<b>Boylston Street,</b> B.P., Rox., Public way, from 200 Brookline Avenue near Park Drive to opposoite 636 Washington Street.						<b>Bradford Street,</b> B.P., Public way, from 254 Shawmut Avenue to opposite 50 Waltham Street.	3	7	2	1	02118
<b>Note;</b> from Dalton Street to the southwesterly line of Massachusetts Avenue, is under the care, control and custody of the MassDOT.						<b>Bradlee Court,</b> H.P., Public way, from 81 Bradlee Street to approximately 240 feet northeasterly.	18	8	5	8	02136
<b>Note;</b> from Hemenway Street and Ipswich Street to Ipswich Street at 1241 Boylston Street opposite Park Drive, is under the						<b>Bradlee Lane,</b> H.P., Public way, from 61 Bradlee Street to approximately 235 feet northeasterly.	18	8	5	8	02136
care, control and custody of the D.C.R. <b>Note;</b> from a point approximately 240 feet northeast of Brookline Avenue to Brookline Avenue, is under the care,						<b>Bradlee Park</b> , H.P., Public way, from 49 Bradlee Street to approximately 235 feet northeasterly.	18	8	5	8	02136
control and custody of the D.C.R. Boston Common and Public Garden. 1 - 63, 2 - 64	5 3	3 8	8 2	1 1	02116 02116	<b>Bradlee Street,</b> Dor., Public way, from 39 School Street to between 389 and 407 Washington Street at Algonquin Square.	17	1	4	3	02124
72 - 426 351 - 535 452 - 980	5 5 4	1 6 2	2 8 2	1 1 1	02116 02116 02116	<b>Bradlee Street,</b> H.P., Public way, from Meacham Street at 138 Bradlee Street near American Legion Highway to 54 Safford					
537 - 691 693 - 889 891 - 999 998 - 1130	5 5 5 4	7 8 9 6	8 8 8 8	1 1 1 1	02116 02116 02115 02115	Street. Bradshaw Street, Dor., Public way, from 56 Esmond Street to opposite 128 Glenway	18	8	5	8	02136
1005 - 1113	5	10	8	1	02115	Street.	14	(	4	2	00101
1115 - 1361 1134 - 1154	5 4	2 7	8 8	1 1	02215 02215	1 - 27 2 - 24	14 14	6 2	4 4	3 3	02121 02121
1240 - 1352 1365 - 1399 1385 - 1400	5 21 21	2 1 1	8 8 8	1 1 1	02215 02215 02215 02215	28 - 70, 29 - 65	14	7	4	3	02121


Street	Wd	Prec	Dist	PWD	) Zip	Street	Wd	Prec	Dist	PWD	Zip
<b>Bradston Street,</b> Rox., from opposite 99 Atkinson Street to the junction of 850 Massachusetts Avenue and 70 Southampton Street.						<b>Bray Street,</b> Rox., Public way, from 1900 Columbus Avenue to 3025 Washington Street.	11	4	6	10	02119
<b>Note;</b> this street, is under the care, control and custody of the MassDOT.	8	2	2	3	02118	Brayton Road, Bri., Public way, from 119 Kenrick Street to the Boston and Newton Boundary Line.	22	4	9	4	02135
<b>*Bradstreet Avenue,</b> W.R., Private way, from 65 Mt. Hope Street to southwesterly.	18	7	5	2	02131	<b>Breck Avenue,</b> Bri., Public way, from opposite 60 Brayton Road to 610					
<b>Bradwood Street,</b> W.R., Public way, from 316 Belgrade Avenue to opposite 64 Colberg Avenue.	20	8	5	6	02131	Washington Street. 1 - 151, 32 - 154 2 - 26	22 22	4 7	9 9	4 4	02135 02135
<b>Braeburn Road,</b> H.P., Public way, from 75 Myopia Road to approximately 140 feet southwest of Chestnut Street.	18	12	5	8	02136	<b>Breed Square,</b> E.B., at the junction of Bennington Street, Breed Street and Saratoga Street.	1	12/13	1	9	02128
Braemore Road, Bri., Public way, from 14 Chiswick Road to opposite 1867						<b>Breed Street,</b> E.B., Public way, from 1010 Bennington Street to 176 Gladstone Street.	1	13	1	9	02128
Commonwealth Avenue. Odd Even	21 21	16 15	9 9	4 4	02146 02146	<b>Bremen Street,</b> E.B., Public way, from Curtis Street to between 230 and 239 Sumner Street.					
Braewood Street, H.P., Public way, from 58 Austin Street to 38 Braeburn Road.	18	12	5	8	02136	1 - 161. 2 - 86 100 - 162 165 - 311, 172 - 312	1 1 1	3 4 5	1 1 1	9 9 9	02128 02128 02128 02128
<b>Bragdon Street,</b> Rox., Public way, from 114 Amory Street to 3003 Washington Street.	11	4	6	10	02119	319 - 545, 320 - 550 551 - 659, 552 - 664	1 1	10 11	1 1	9 9	02128 02128
Brahms Street, W.R., from 4597 Washington Street to northwest of 41 Nikisch Avenue. Public way, from 4597 Washington Street to						<b>Bremen Terrace,</b> W.R., Public way, from 50 Orchardhill Road to approximately 180 feet northeasterly.	11	8	6	2	02130
41 Nikisch Avenue. *Private way, from 41 Nikisch Avenue to northwesterly.	20	9	5	6	02131	<b>Brent Street,</b> Dor., Public way, from opposite 28 Melbourne Street to 660 Washington Street. 1 - 49, 2 - 46	17	6	4	7	02124
<b>Brainard Street</b> , H.P., Public way, from opposite 61 Cleveland Street to 253 Reservation Road.	18	12	5	8	02136	64 - 82, 65 - 101 <b>Brenton Street,</b> Dor., Public way, from 172 Glenway Street to opposite 124	16	3	3	7	02124
<b>Brainerd Road,</b> Bri., Public way, from 227 Harvard Avenue to 244 Kelton Street.						Greenwood Street. Brentwood Street, Bri., Public way, from	14	3	4	3	02121
1 - 75, 2 - 12 42 - 132, 83 - 123	21 21	5 8	9 9	8 8	02134 02134	231 Everett Street to 116 Franklin Street.	22	2	9	4	02134
<b>Braintree Street,</b> Bri., Public way, from 95 Everett Street to 20 Franklin Street.	22	2	9	4	02134	Brewer Street, W.R., Public way, from 20 Burroughs Street to 21 Eliot Street.	19	8	6	2	02130
<b>Branch Street,</b> B.P., Public way, from 17 Charles Street to 2 Spruce Street.	5	3	8	1	02108	*Brewery Lane, Rox., Private way, from Alliance Way to Amory Street.	11	4	6	2	02119
<b>Branchfield Street,</b> Dor., Public way, from Butler Street at the M.B.T.A. Railroad to 24 Medway Street.	17	13	3	7	02124	Brewster Street, S.B., Public way, from 526 East Eighth Street to 501 East Seventh Street.	7	2	2	5	02127
<b>*Brandywyne Drive,</b> E.B., Private way, from 864 Saratoga Street to 910 Saratoga Street.	1	13	1	9	02128	<b>Briarcliff Terrace,</b> Dor., Public way, from 9 Gladeside Avenue to opposite 7 Ridgeview Avenue.	18	4	4	7	02126
Brannon-Harris Way, B.P., Private way, from 589 Shawmut Avenue to	1	15	1	,	02120	<b>Brier Road,</b> W.R., Public way, from 200 La Grange Street to between 140 and 185 St. Theresa Avenue.	•	_			
northwesterly. <b>Note;</b> this way, is under the care, control and custody of the B.H.A.	9	3	7	1	02118	Odd Even	20 20	5 10	6 6	6 6	02132 02132
Branton Street, Dor., Public way, from 586 Gallivan Boulevard to 134 Minot Street.	16	9	3	7	02122	<ul> <li>*Briggs Place, B.P., Private way, from 242 Shawmut Avenue to southeasterly.</li> <li>Brigham Circle, Rox.</li> </ul>	3	7	2	1	02118
<b>Brattle Way</b> , B.P., Public way, from 65 Cambridge Street to 40 Hawkins Street.						Note; see Francis G. Hanlon Square.					
Note; this way, is a public footway. Braves Field Way, B.P., Private way, from Babcock Street at the rear of 1001	3	6	1	1	02114	<b>Brigham Street,</b> E.B., Public way, from Ruth Street at the rear of 210 Marginal Street to 177 Webster Street.	1	1	1	9	02128
Commonwealth Avenue to 8 Harry Agganis Way.	21	2	8	4	02215						

Commonwealth Åvenue. $1 - 5, 2 - 80$ 21 $3$ $9$ $4$ $02134$ $5 - 261$ 21 $6$ $9$ $4$ $02134$ $34 - 188$ 21 $5$ $9$ $4$ $02134$ $190 - 264$ 21 $6$ $9$ $4$ $02134$ <b>Briphton Square</b> , Bri, at the junction of Academy Hill Road and Chestmut Hill Avenue. $1 - 29$ $20$ $5$ $6$ $2$ $0$ <b>Brighton Street</b> , Chan., from 89 Cambridge Street to Perkins Street to Maffa Way. $22$ $3/9$ $9$ $4$ $02135$ $1 - 61, 2 - 62$ $8$ $5$ $7$ $3$ $6$ <b>Brighton Street</b> , Chan., from 89 Cambridge Street to approximately 301 feet southeast of Caldwell Street to Maffa Way. $7$ $7$ $3$ $6$ $1$ $02129$ <b>Brinner</b> Street to 112 Pinckney Street. approximately 292 feet northerly. $22$ $7$ $1$ $02129$ $7$ $7$ $3$ $02121$ <b>Brinner</b> Street to 122 Pickney Street. approximately 75 feet southeast of Codman Park. Philic way, from 126 Columbia V75 feet southeast of Codman Park. Philic way, from 2856 Washington Street to 3pproximately 165 feet southeast of Codman Park. Philic way, from 2856 Washington Street to approximately 75 feet southeast of Codman Park. Philic way, from 2856 Washington Street to $1 - 37$ $3$ $6$ $1$ $02109$ <b>Brook Street</b> , B.P., Public way, from the John F. Fitzgerald Expressival Surface Road to 142 Weatheast of Street to $30$ $3$ $3$ $7$ $3$ $02$ <b>Brook Street</b> , B.P.,	Zip
1-50, 2-80 $21$ $3$ $9$ $4$ $02134$ $9$ $4$ $02134$ $100 - 264$ $120 - 5$ $6$ $2$ $20 - 63 - 37$ $13 - 1$ $2$ $7$ $3$ $3$ $2$ $7$ $3$ $3$ $2$ $7$ $3$ $3$ $2$ $7$ $3$ $3$ $2$ $7$ $3$ $3$ $2$ $7$ $3$ $3$ $2$ $7$ $3$ $3$ $2$ $7$ $3$ $3$ $2$ $7$ $3$ $3$ $2$ $7$ $3$ $3$ $2$ $7$ $3$ $3$ $2$ $7$ $3$ $3$ $2$ $7$ $3$ $3$ $2$ $1$ $3$ </td <td>02130</td>	02130
Brighton Square, Bri, at the junction of Academy Hill Road and Chestnut Hill Avenue.Note; also know as George A. Wilson Square.22 $3/9$ 9 4 02135Brook Avenue, Dor, Public way, from 493 Dudley Street to 571 Dudley Street.Brighton Street, Chsn., from 89 Cambridge Street to Maffa Way.22 $3/9$ 9 4 02135Brook Avenue, Dor, Public way, from 76 (64 - 136, 89 - 135)Brook Street, NR., Private way, from 76 Mt. Hope Street to approximately 201 feet southeast of Caldwell Street to Maffa Way.Brook Street, W.R., Private way, from 76 Mt. Hope Street, NR., Public way, from 151 Columbia Road to 142 Washington Street.Brook Street, NR., Public way, from 10 5 2 2 (0Brinner Street, Bor, Public way, from 151 Columbia Road to 142 Washington Street to approximately 105 feet southeast of Codman Park to approximately 90 feet sout	)2132 )2132
Brighton Street, Chsn., from 89 Cambridge Street to Maffa Way.131736Public way, from 89 Cambridge Street to Perkins Street and after an interval, from a point approximately 310 feet southeast of 	)2132 )2119 )2125
Public way, from 89 Cambridge Street to Perkins Street and after an interval, from a point approximately 310 feet southeast of Caldwell Street to Maffa Way.Image: Calculation of the street to approximately approximately 22 feet northerly.Image: Calculation of the street to approximately 22 feet northerly.Image: Calculation of the street to approximately 22 feet northerly.Image: Calculation of the street to approximately 22 feet northerly.Image: Calculation of the street to approximately 22 feet northerly.Image: Calculation of the street to approximately 22 feet northerly.Image: Calculation of the street to approximately 22 feet northerly.Image: Calculation of the street to approximately 22 feet northerly.Image: Calculation of the street to approximately 22 feet northerly.Image: Calculation of the street to approximately 22 feet northerly.Image: Calculation of the street to approximately 22 feet northerly.Image: Calculation of the street to approximately 22 feet northerly.Image: Calculation of the street to approximately 23 feet northerly.Image: Calculation of the street to approximately 23 feet northerly.Image: Calculation of the street to approximately 23 feet northerly.Image: Calculation of the street to approximately 24 feet northerly.Image: Calculation of the street to approximately 24 feet northerly.Image: Calculation of the street to approximately 24 feet northerly.Image: Calculation of the street to approximately 24 feet northerly.Image: Calculation of the street to approximately 26 feet northerly.Image: Calculation of the street to approximately 26 feet northerly.Image: Calculation of the street to approximately 26 feet northerly.Image: Calculation of the street to approximately 26 feet northerly.Image: Calculation of the street to approximately 26 feet northerly.	)2125
1 - 2319135201 - 231913520Brinsley Street, Dor., Public way, from 151 Columbia Road to 142 Washington Street.1444302108Brokk Farm Road, W.R., Public way, from near 585 Baker Street to 330 Corey Street.1913520Brokk Farm Road, W.R., Public way, from near 585 Baker Street to 330 Corey Street.2017660Brokk Farm Road, W.R., Public way, from near 585 Baker Street to 330 Corey Street.2017660Brokkfield Street, W.R., Public way, from 204520Brokkfield Street, Dor., Rox., Public way, from 830 South Street to 49 South Fairview Street.Private way, from a point approximately 75 feet southeast of Codman Park.Private way, from a point approximately 75 feet southeast of Codman Park to approximately 90 feet southeasterly.1137302119Broad Street, B.P., Public way, from the John F. Fitzgerald Expressway Surface Road to 113 State Street.361102109 36102109 36102109 31317302119Brookley Road, W.R., Public way, from 2-70361102109 3317302119It a 61102109 336102109 313<	)2131
Brinner Street, B.P., Public way, from 151 Columbia Road to 142 Washington Street.558102108 $2 - 60, 29 - 59$ 1910520Brinsley Street, Dor., Public way, from 151 Columbia Road to 142 Washington Street.1444302121Brook Farm Road, W.R., Public way, from near 585 Baker Street to 330 Corey Street.2017660Brinton Street, Rox., from 2856 Washington Street to approximately 165 feet southeast of Codman Park.1137302119Brookfield Street, Dor., Rox., Public way, from near 188 Blue Hill Avenue to 77 Howard Avenue.204520Broad Street, B.P., Public way, from the John F. Fitzgerald Expressway Surface Road to 113 State Street.1137302119Brookledge Street, Rox., Public way, from near and opposite 118 Elm Hill Avenue to 268 Humboldt Avenue.1277100Brookley Road, W.R., Public way, from $2 - 70$ 3611021093521 and 3553 Washington118620	)2131
Brinder Gold of 142 Washington Street.1444302121Brinton Street, Rox., from 2856 Washington Street to approximately 165 feet southeast of Codman Park.1444302121Public way, from 2856 Washington Street to approximately 75 feet southeast of Codman Park.201766Private way, from a point approximately r55 feet southeast of Codman Park.204520Broad Street, B.P., Public way, from the John F. Fitzgerald Expressway Surface Road to 113 State Street.1137302119Broad Street, B.P., Public way, from the John F. Fitzgerald Expressway Surface Road to 113 State Street.1137302119Brookley Road, W.R., Public way, from 2 - 7036110210920109118620I - 77 2 - 7036110210936110210933511862	)2131
Washington Street to approximately 165 feet southeast of Codman Park.204520Public way, from 2856 Washington Street to approximately 75 feet southeast of Codman Park.830 South Street to 49 South Fairview Street.204520Broad Street, B.P., Public way, from the John F. Fitzgerald Expressway Surface Road to 113 State Street.11373021193611021092703611021093511881186201-773611021093521186201-77361102109521186201-86201186200 </td <td>02132</td>	02132
approximately 75 feet southeast of Codman Park.Brookford Street, Dor., Rox., Public Way, from 188 Blue Hill Avenue to 77 Howard Avenue.*Private way, from a point approximately 75 feet southeast of Codman Park to approximately 90 feet southeasterly.1137302119Broad Street, B.P., Public way, from the John F. Fitzgerald Expressway Surface Road to 113 State Street. 1 - 77 2 - 701102109 361102109 02109361102109 35521 and 3553 Washington	)2131
75 feet southeast of Codman Park to approximately 90 feet southeasterly.1137302119Broad Street, B.P., Public way, from the John F. Fitzgerald Expressway Surface Road to 113 State Street.11373021191 - 77 2 - 703611021092 - 703611021093611021093611021091862	)2125
John F. Fitzgerald Expressway Surface Road to 113 State Street. 1 - 77 2 - 70 3 6 1 1 02109 3 6 1 1 02109 3 6 2 1 02109 3 6 1 1 02109 5 treet 11 8 6 2 (1)	)2121
2-70 3 6 1 1 02109 Street 11 8 6 2 (	/2121
	02130
72 - 112, 79 - 149       3       6       1       02110         *Broadlawn Park, W.R., Private way, from a point approximately 620 feet south of the Boston and Newton Boundary Line to the Boston and Newton Boundary Line.       3       6       1       02110         Broadlawn Park, W.R., Private way, from a point approximately 620 feet south of the Boston and Newton Boundary Line.       8       8       8       8       8       8       8       9 <td< td=""><td></td></td<>	
Broadway, B.P., S.B., Public way, from 8Note; from a point approximately 300 feet northeast of Park Drive to a point approximately 180 feet southwest of Riverway (this the portion of Brookline Avenue that goes across Park Drive), is under the care, control and custody of the	
50 - 100512502116D.C.R.Broadway, from Albany Street toNote; the bridge and its approaches over	
Dorchester Avenue.     6     1     2     5     02127       Brock Street, Bri., Public way, from 94     6     1     2     5     02127	
Oakland Street to 487 Washington Street.         22         10         9         4         02135         M.D.O.T.	00015
Highway to northeasterly.       48 - 126       5       2       8       10       0         Public way, from 770 Cummins Highway to approximately 206 feet northeast of Messinger Street.       51 - 239, 140 - 240       21       1       8       10       0         Private way, from the end of the public way to northeasterly.       6       10       4       8       10       0	)2215 )2215 )2215 )2215 )2215 )2215
1 - 37, 6 - 38     18     21     5     7     02126       41 - 47, 42 - 52     18     3     5     7     02126	
Bromfield Street, B.P., Public way, from 102 Tremont Street to 369 Washington Street. 3 6 1 1 02108	

<b>Brook Marshall Road,</b> Rox., Public way, from Melnea Cass Boulevard to Raynor Circle.										
<b>Note;</b> the portion of Brook Marshall Road at Melnea Cass Boulevard has pedestrian		-	10	02120	Browning Avenue, Dor., Public way, from between 37 and 45 Bernard Street to 116 Wales Street. Odd Even	14 14	7 2	4 4	3 3	02124 02124
access only.       9         Brooks Street, Bri., Public way, from 307         Faneuil Street to near 460 North Beacon         Street.	4	7	10	02120	<b>Brownson Terrace,</b> W.R., Public way, from 16 Allandale Street to approximately 500 feet southerly and northwesterly.	20	6	6	2	02130
<b>Note:</b> the portion of Brooks Street, from near 460 North Beacon Street to the Massachusetts Turnpike, is under the care,					<b>Bruce Street,</b> Dor., Public way, from 324 Ashmont Street to 61 Wrentham Street.	16	6	3	7	02124
control and custody of the D.C.R. 1 - 71, 2 - 58 22 62 - 144, 87 - 147 22	11 7	9 9	4 4	02135 02135	<b>Brucewood Street,</b> W.R., Public way, from 10 Rickerhill Road to 530 Veterans of Wars Parkway.					
Brooks Street, E.B., Public way, from 282 Bremen Street to between 97 and 121	,	-	·	02100	1 - 27 2 - 76, 31 - 75	20 20	19 20	6 6	6 6	02132 02132
Condor Street.       1         1 - 69, 2 - 70       1         71 - 113, 74 - 112       1         116 - 200, 141 - 155       1         125 - 139       1         157 - 231, 202 - 246       1	5 6 7 9 8	1 1 1 1	9 9 9 9	02128 02128 02128 02128 02128 02128	<b>Brunswick Street,</b> Dor., Rox., Public way, from 244 Columbia Road to approximately 316 feet northwesterly and after an interval, from between 43 and 61 Normandy Street to approximately 270 feet northwest of 575 Warren Street. 1 - 67, 20 - 68	12	2	7	3/10	02121
<b>Brooksdale Road,</b> Bri., Public way, from 228 Parsons Street to 17 Ranelegh Road. 22	11	9	4	02135	77 - 211, 78 - 210	14	1			02121
<ul> <li>Brookside Avenue, W.R., from opposite 186</li> <li>Boylston Street to southwesterly.</li> <li>Public way, from opposite 186 Boylston</li> <li>Street to 157 Green Street.</li> <li>*Private way, from 157 Green Street to</li> </ul>					<ul> <li>Brush Hill Terrace, H.P., from between 232 and 256 Dana Avenue to the Boston and Milton Boundary Line.</li> <li>Public way, from between 232 and 256 Dana Avenue to 128 Neponset Avenue.</li> <li>*Private way, from 128 Neponset Avenue to</li> </ul>					
southwesterly. 11 Brookstone Street, W.R., Private way, from	6	6	2	02130	the Boston and Milton Boundary Line.	18	17	5	8	02136
3968 Washington Street to southeasterly.19Brookvale Street, Dor., Public way, from	11	5	2	02131	<b>*Brushwood Circle,</b> H.P., Private way, from 965 Metropolitan Avenue to approximately 305 feet southwesterly.	18	16	5	8	02136
	11	3	7	02124	<b>Bryant Road,</b> W.R., Public way, from 139 Stimson Street to approximately 270 feet northeasterly.	20	15	6	6	02132
<b>Brookview Street,</b> Dor., Public way, from 1059 Blue Hill Avenue to between 436 and 468 Harvard Street. 14	11	4	7	02124	Bryon Road, Newton, W.R., Private way, from between 200 and 300 La Grange	20	15	U	0	02152
Brookway Footpath, W.R., Public way, from Brookway Terrace to 335 Hyde Park Avenue. 19	11	5	2	02131	Street to between 200 and 300 La Grange Street, with a branch extending southwesterly.					
<b>Brookway Road,</b> W.R., from Brookway Terrace near 173 Brookway Road to 3904 Washington Street. Public way, from Brookway Terrace near 173 Brookway Road to a point approximately 95 feet southwest of Aldwin					<b>Note;</b> the portion of Bryon Road, from between 200 and 300 La Grange Street to between 200 and 300 La Grange Street, is within the City of Newton and the portion of Bryon Road, from 62 Bryon Road extending southwesterly, is within the City of Boston.	20	20	6	6	02167
Road. *Private way, from 3904 Washington Street to approximately 95 feet southwest of					<b>Buchanan Road,</b> W.R., Public way, from 1369 Centre Street to 25 Morey Road.	20	6	6	6	02107
Aldwin Road. 1 - 39, 61 - 173 40 - 60 19	11 7	5 6	2 2	02131 02131	<b>Buckingham Street,</b> H.P., Public way, from 161 Neponset Valley Parkway to 104 Readville Street.	18	20	5	8	02136
Brookway Terrace, W.R., Public way, from Brookway Footpath to 173 Brookway Road. 19	11	5	2	02131	<b>*Buckley Avenue,</b> Rox., Private way, from 2 Johnson Avenue to northeasterly and southwesterly.	10	7	7	10	02130
Brown Avenue, W.R., Public way, from near 229 Florence Street at Ridge Street to 292 Poplar Street.19	10	5	2	02131	Bucknam Street, Rox., Public way, from 90 Fisher Avenue to 11 Lawn Street. 1 - 17. 2 - 22	10	6	6	10	02120
<b>*Brown Terrace,</b> W.R., Private way, from 11 Seaverns Avenue to southwesterly. 19	6	6	2	02130	19 - 23	10	5	8	10	02120
Brown Way, Dor. Note; see Louis D. Brown Way.					<b>*Buick Street,</b> B.P., Private way, from 881 Commonwealth Avenue to approximately 471 feet northeasterly.	21	3	9	1	02215

Street	Wd	Prec	Dist	PWI	D Zip	Street	Wd	Prec	Dist	PWD	Zip
<b>Bulfinch Place,</b> B.P., Public way, from 15 New Chardon Street to opposite 15 Sudbury Street.	2				00114	<b>Burlington Avenue,</b> B.P., Public way, from 121 Brookline Avenue to approximately 506 feet northwesterly.	21	1	8	1	02215
<ul><li>Note; this street, is a public footway only.</li><li>Bullard Street, Dor., Public way, from 52 Bowdoin Avenue to opposite 105 Bowdoin</li></ul>	3	6	1	1	02114	<b>Burmah Street,</b> Dor., Public way, from 95 Edgewater Drive to approximately 341 feet northwesterly.	18	4	4	8	02126
Street.	14	4	4	3	02121	Burnett Street, W.R., from 3553 Washington Street to 3585 Washington					
*Bullock Street, S.B., Private way, from Butler Street to D Street.	6	1	2	5	02210	Street. Public way, from 3553 Washington Street to					
*Bumstead Court, B.P., Private way, from opposite 2 Boylston Street to northwesterly.	3	8	2	1	02116	3585 Washington Street. *Private way, from 59 Burnett Street to southwesterly.	11	8	6	2	02130
<b>*Bungalow Road,</b> W.R., Private way, from opposite 25 Camp Road to near 85 Overlook Road.	20	15	6	6	02132	<b>Burney Street,</b> Rox., from 1502 Tremont Street to southwesterly. Public way, from between 59 and 73 Delle Avenue to 1502 Tremont Street.					
<b>Bunker Street,</b> H.P., Private way, from Neponset Valley Parkway near 1724 River Street to southeast of Manila Avenue.						Private way, from 56 Delle Avenue to southwesterly.	10	2	8	10	02120
Odd Even	18 18	19 20	5 5	8 8	02136 02136	<b>Burnham Place,</b> S.B., Public way, from 476 East Third Street to approximately 153 feet northerly.	6	5	2	5	02127
Bunker Hill Court, Chsn., Public way, from between 314 and 322 Bunker Hill Street to approximately 163 feet	_	_				<b>Burnside Avenue,</b> W.R., Public way, from 27 Peak Hill Road to 234 Weld Street.	20	6	6	6	02131
southwesterly. Bunker Hill Street, Chsn., Public way, from Lowney Way to opposite 525 Main	2	5	1	1	02129	<b>Burr Street,</b> W.R., Public way, from 37 Boylston Street to opposite 55 Spring Park Avenue.	19	4	6	6	02130
Street at Medford Street. 1 - 105, 2 - 112	2	2	1	1	02129	<b>*Burrage Street,</b> W.R., Private way, from 572 Centre Street to northeasterly.	19	5	6	2	02130
113 - 219, 118 - 210 212 - 330, 223 - 325 327 - 452, 370 - 460	2 2 2	4 5 7	1 1 1	1 1 1	02129 02129 02129	<b>Burrell Street,</b> Dor., Public way, from 524 Dudley Street to between 202 and 273 Norfolk Avenue.					
332 - 366 <b>Bunker Hill Industrial Park</b> , Chsn., Public	2	6	1	1	02129	1 - 35 2 - 106, 39 - 105	8 8	5 6	7 7	3 3	02119 02119
way, from 420 Rutherford Avenue to approximately 1,825 feet southwesterly and northwesterly.	2	2	1	1	02129	*Burrill Place, S.B., Private way, from 165 I Steet to westerly.	7	2	2	5	02127
<b>Burard Street,</b> W.R., Public way, from opposite 152 Dent Street to 580 La Grange	20	10	ć		00100	Burroughs Street, W.R., Public way, from 697 Centre Street to 100 Pond Street. Odd	19	5	6	2	02130
Street. Burbank Street, Rox., Public way, from	20	12	6	6	02132	Even Burrwood Road, W.R., Public way, from 11	19	8	6	2	02130
Edgerly Road between Norway Street and Westland Avenue to 64 Hemenway Street.		_	-	10	00115	Gretter Road to 18 Morey Road. Burt Street, Dor., Public way, from 101	20	6	6	6	02131
1 - 41 2 - 82	4 4	5 7	7 8	10 10	02115 02115	Ashmont Street to 800 Washington Street. Odd	17	9	3	7	02124
49 - 75 <b>Burgess Street,</b> Dor., Public way, from 630	4	6	8	10	02115	Even	17	11	4	, 7	02124
Dudley Street to 37 Leyland Street.	8	5	7	3	02125	*Burton Avenue, Rox., Private way, from 27 Copeland Street to southeasterly.	12	4	7	10	02119
<b>Burgoyne Street</b> , Dor., Public way, from 365 Ashmont Street to 104 Beaumont Street.	16	8	3	7	02124	<b>Burton Street,</b> Bri., from 725 Washington Street to northeasterly. Public way, from 725 Washington Street to					
<b>Burke Street,</b> Rox., Public way, from between 716 and 748 Columbus Avenue to 1011 Tremont Street.	9	4	7	10	02120	approximately 225 feet northeast of Bellamy Street. Private way, from the end of the public way					
Burke Street, S.B. Note; see Reverend Richard A. Burke	,	4	7	10	02120	to northeasterly. <b>Burwell Road,</b> W.R., Public way, from 108 Church Street to 115 Theodore Parker	22	13	9	4	02135
Street.						Road.	20	19	6	6	02132
Burke's Court, E.B., Private way, from 84 Everett Street to northeasterly.	1	2	1	9	02128	<b>Bushnell Street,</b> Dor., Public way, from 1894 Dorchester Avenue to 25 Weyanoke Street.		-	-		
<b>Burley Street,</b> W.R., Public way, from 76 Dale Street to 355 Metropolitan Avenue.	18	9	5	8	02131	1 - 83, 2 - 82 84 - 100, 85 - 99	16 16	8 11	3 3	7 7	02124 02124

Street	Wd	Prec	Dist	PW	D Zip	Street	Wd	Prec	Dist	PWD	Zip
<b>Business Street,</b> H.P., Public way, from 1318 River Street opposite Gordon Avenue to 1502 River Street opposite Hillis Road. 1 - 35, 2 - 40 20 - 122 44 - 126	18 18	18 19	5	8	02136 02136	<b>*Butler Street,</b> S.B., Private way, from Cypher Street between D Street and E Street to Fargo Street between D Street and E Street.	6	1	2	5	02210
<ul><li>39 - 133, 44 - 136</li><li>*Business Terrace, H.P., Private way, from 68 Business Street to southeasterly.</li></ul>	18	19	5	8	02136	<b>Butler Street Walkway</b> , Dor., Public way, from 68 Butler Street across the M.B.T.A. Railroad to Branchfield Street.	17	13	3	7	02124
<b>Bussey Street,</b> W.R., Public way, from between 380 and 563 South Street to Walter Street between 1200 Centre Street and 2 Weld Street.						<b>*Buttonwood Court,</b> Dor., Private way, from 45 Buttonwood Street to northeasterly.	13	7	3	3	02125
Note; this street, passes through the Arnold Arboretum. Buswell Street, B.P., Public way, from 64	19	2	6	2	02131	<b>Buttonwood Street,</b> Dor., Public way, from 10 Crescent Avenue to 19 Locust Street. 1 - 51, 7 - 50 72 - 162, 87 - 161	13 7	7 8	32	3	02125 02125
Mountfort Street at 15 Arundel Street to 74 St. Mary's Street (in the Town of Brookline).						Bynner Street, Rox., W.R., Public way, from 20 Creighton Street to 218 Jamaicaway.	,	0	2	5	02125
1 - 17, 2 - 24 21 - 55, 32 - 52	21 21	2 1	8 8	1 1	02215 02215	1 - 25, 91 - 121 2 - 124, 29 - 75	10 10	8 9	8 6	10 10	02130 02130
<b>*Butland Court,</b> S.B., Private way, from 141 O Street to westerly.	6	8	2	5	02127	<b>Byrd Avenue</b> , W.R., Public way, from 79 Neponset Avenue to opposite 22 Starbird	10		0	10	02100
<b>*Butler Row</b> , B.P., Private way, from Butler Square to 100 State Street.	3	6	1	1	02109	Avenue. *Byron Street, B.P., Private way, from 70	18	7	5	2	02131
<b>Butler Square,</b> B.P., Public way, from Butler Row to 55 Chatham Street.	3	6	1	1	02109	Brimmer Street to 16 River Street.	5	5	8	1	02108
<b>Butler Street,</b> Dor., Public way, from opposite 98 Richmond Street to the Butler Street Walkway and from the Butler Street Walkway to 46 Ventura Street.	17	13	3	7	02124	Byron Street, E.B., Public way, from 138 Coleridge Street to near 121 William F. McClellan Highway. 41 - 114, 45 - 205 140 - 210	1 1	11 12	1 1	9 9	02128 02128



Street	Wd	Prec	Dist	PWI	D Zip	Street	Wd	Prec	Dist	PWD	Zip
C Street, S.B., Public way, from 54 Old Colony Avenue to 51 West Seventh Street and after an interval, from 230 West Broadway to New Cypher Street. 1 - 325 2 - 330	6 6	2 1	2 2	5 5	02127 02127	Cambridge Street, B.P., Public way, from Somerset Street and Sudbury Street to 100 West Cedar Street at Charles Circle. 1 - 135, 155 - 191, 218 141 - 151, 199 - 363 222 - 342	3 3 5	6 5 4	1 8 8	1 1 1	02114 02114 02114
<b>Cabot Street,</b> Rox., Public way, from 1004 Tremont Street near 110 Hammond Street to approximately 163 feet southwesterly and after an interval, from opposite 83 Ruggles Street to Whittier Street. 1 - 195, 84 - 154 2 - 76 156 - 266, 197 - 291	9 9 9	4 3 5	7 7 7	10 10 10	02120 02120 02120	350 - 362 <b>Cambridge Street,</b> Bri., Public way, from the Boston and Cambridge Boundary Line to 288 Washington Street. <b>Note;</b> the portion of Cambridge Street, from Lincoln Street to Soldiers Field Road, is under the care, control and custody of the MassDOT.	5	5	1	1	02114
Caddy Road, Dor., Public way, from 17 Monson Street to between 46 and 58 Sanford Street.	,	14	3	7	02120	1 - 295, 2 - 330 303 - 491 334 - 450 460 - 616, 501 - 667	22 22 21 21	1 2 4 6	9 9 9 9	4 4 4 4	02134 02134 02134 02134
*Cahners Place, B.P., Private way, from 219 Columbus Avenue to opposite 35 Stanhope Street.	4	2	2	1	02116	624 - 630 632 - 780 697 - 717 731 - 779	21 21 22 22	9 9 6 3	9 9 9 9	4 4 4 4	02134 02135 02135 02135
Calder Street, W.R., Public way, from 24 American Legion Highway to 829 Blue Hill Avenue. Caldwell Street, Chsn., Public way, from	14	9	4	7	02124	<b>Cambridge Street</b> , Chsn., Public way, from Maffa Way at Sullivan Square near 572 Rutherford Avenue to the Boston and Somerville Boundary Line.	2	7	1	1	02129
Maffa Way to 71 Perkins Street. Caledonian Avenue, W.R., from 1440 Veterans of Foreign Wars Parkway to	2	7	1	1	02129	*Cambridge Street Avenue, B.P., Private way from 309 Cambridge Street to Charles Street at Charles Circle.	3	5	8	1	02114
southeast of 3 Laurie Avenue. Public way, from 1440 Veterans of Foreign Wars Parkway to 3 Laurie Avenue. *Private way, from 3 Laurie Avenue to	20	16	G	C	02122	*Cambridge Terrace, Bri., Private way, from 542 Cambridge Street to 12 Imrie Road.	21	6	9	4	02134
southeasterly. Call Street, W.R., Public way, from 142 Carolina Avenue opposite Williams Street to near 116 McBride Street.	20 11	16 9	6 6	6 2	02132 02130	<b>Camden Street,</b> B.P., Public way, from 561 Shawmut Avenue to approximately 398 feet northwest of 627 Columbus Avenue at the M.B.T.A. Railroad. 1 - 239, 2 - 138	9	3	7	1	02118
<b>Callahan Tunnel</b> , B.P., E.B., from Cross Street to Porter Street. <b>Note;</b> this tunnel, is under the care, control and custody of the MassDOT.						140 - 240 *Camelia Road, H.P., Private way, from 25 Birchcroft Road to Trelawney Street	9	4	7	1	02118
<b>Callender Street,</b> Dor., Public way, from 1000 Blue Hill Avenue to Tucker Street.	14	10	4	7	02124	between Blake Street and Laurel Avenue. <b>Camelot Court,</b> Bri., Public way, from 79 Gordon Street to 110 Warren Street.	18 21	6 9	5 9	8	02126 02135
1 - 207, 2 - 176 178 - 250, 211 - 263 <b>Caltha Road,</b> Bri., Public way, from opposite 25 Undine Road to approximately	14 14	10 12	4 4	7	02124 02124	<b>Cameron Street,</b> Dor., Public way, from 141 Hancock Street to approximately 165 feet southwest of Tovar Street.	15	4	3	3	02125
<ul><li>350 feet southerly.</li><li>Calumet Street, Rox., Public way, from 260 Parker Hill Avenue to 724 Huntington</li></ul>	22	8	9	4	02135	*Camp Road, W.R., Private way, from near and opposite 221 Cottage Road to near 25 Spring Road at the rear and opposite 71 Stimson Street.	20	15	6	6	02132
Avenue opposite 1643 Tremont Street. 1 - 131, 2 - 136 133 - 213, 140 - 234	10 10	3 5	8 8	10 10	02120 02120	*Canaan Street, Dor., Private way, from 102 Livermore Street to southeast of 182 Savannah Street.		21	5	7	02126
*Calvin Place, S.B., Private way, from 44 Stillings Street to 47 Thomson Street.	6	1	2	5	02210	Canal Street, B.P., Public way, from 125 Causeway Street to New Chardon Street.	3	6	1	1	02114
Calvin Road, W.R., Public way, from 84 Louder's Lane to 93 Westchester Road.	19	2	6	2	02130	*Candor Place, W.R., Private way, from 305 Chestnut Avenue to northwesterly.	19	6	6	2	02130
<b>Cambria Street,</b> Rox., Public way, from 1044 Boylston Street at 134 Massachusetts Avenue to beneath the Dalton Street Bridge.	4	6	8	1	02115	<b>Canterbury Lane,</b> W.R., Public way, from Canterbury Street to Morton Street.	18	7	5	2	0213

					-	
Canterbury Street, W.R., Public way, from opposite 500 Morton Street to 1 Grew Avenue opposite 363 Poplar Street. Franklin Park side only, from American Legion Highway to Morton Street. 300 - 478 301 - 625 570 - 924, 631 - 925 930 - 1004, 937 - 1001 1008 - 1100 1011 - 1099	12 14 19 18 18 18 18	7 8 7 7 8 9 10	7 4 7 5 5 5 5	2 2 2 2 2 2 2 2 2 2	02131 02131 02131 02131 02131 02131 02131	*Carmody Co Columbia Road Old Harbor St between Merce Street opposite C Note; this cour Development. Odd Even *Carney Cour Medford Stree
Capen Place, Dor., Public way, from 31 Capen Street to approximately 185 feet southwesterly.	17	10	4	2 7	02124	and Polk Stree Monument Stree <b>Note;</b> this cour Development.
Capen Street, Dor., Public way, from opposite 253 Norfolk Street to 12 Wilmington Avenue. 1 - 121, 60 - 118 2 - 50	17 17	10 7	4	7 7	02124 02124	Carol Avenue, Allston Street Summit Avenu Avenue.
120 - 158, 123 - 157	17	12	3	7 7	02124	Carol Circle, W Washington S
<ul> <li>Capital Street, W.R., from 488 Baker Street to between 952 and 1100 Veterans of Foreign Wars Parkway.</li> <li>Public way, from 488 Baker Street to approximately 342 feet southwesterly.</li> <li>*Private way, from the end of the public way to between 952 and 1100 Veterans of Foreign Wars Parkway.</li> </ul>	20	17	6	6	02132	feet northweste Carolina Aven Call Street at Street to 62 So 1 - 137 2 - 142 *Carolina Plac
<b>Capstan Way</b> , S.B., Private way, from Fid Kennedy Avenue to South Jetty. <b>Note;</b> this way, is not for public use.	6	1	1	5	02210	111 Carolina A *Carolina Squ 7 Carolina Ave
<b>Cardington Street,</b> Rox., Public way, from 5 Cobden Street to approximately 218 feet northeasterly at Fenner Street.	11	3	7	3	02119	Carpenter Street.
<b>Carleton Street,</b> B.P., Private way, 223 West Newton Street to 36 Yarmouth Street.	4	3	2	1	02116	Carroll Street, Vermont Street
<b>Carlford Road,</b> W.R., Public way, from 311 Hyde Park Avenue to approximately 210 feet northwesterly at the M.B.T.A. Railroad.	19	12	6	2	02130	Wars Parkway. Carrolton Road Schiller Road Boundary Line
<b>Carlisle Street,</b> Rox., Public way, from 504 Warren Street to approximately 406 feet northeasterly.	12	6	7	10	02121	<b>Carruth Street</b> Ashmont Stree 1 - 41, 2 -
<b>Carlos Street,</b> Dor., Public way, from 156 Callender Street to opposite 146 Woodrow Avenue.	14	10	4	7	02124	43 - 81, 4 Carson Street, Crescent Avenu
<b>Carlotta Street</b> , Dor., Public way, from 355 Centre Street to approximately 221 feet southeasterly.	16	5	3	7	02122	Crescent Avenue Carter Street, C Cambridge Str
<b>Carlson Circle,</b> W.R., Public way, from opposite 174 Church Street to opposite 350 Weld Street.	20	19	6	6	02132	Street. Carver Street, Boylston Stree
<b>Carlson Road,</b> H.P., Public way, from the Boston and Milton Boundary Line to approximately 75 feet southwesterly.	18	16	5	8	02136	southerly. *Cary Place, C High Street
<b>Carmel Street,</b> Rox., Public way, from near 73 Delle Avenue to 1528 Tremont Street.	10	2	8	10	02120	southeasterly.
<b>Carmela Lane,</b> Dor., Public way, from 54 Bailey Street to 14 Burt Street.	17	11	4	7	02124	Cary Street, W. Hills Avenue to
<b>Carmen Street,</b> Dor., Public way, from 48 Norwell Street to 25 Vassar Street.	14	2	4	3	02121	Caryll Street, opposite 53 Morton Street.
						1

Street	Wd	Prec	Dist 1	PWD	Zip
*Carmody Court, S.B., Private way, from Columbia Road between Mercer Street and Old Harbor Street to East Eighth Street between Mercer Street and Old Harbor Street opposite Gates Street. Note; this court, passes through a Housing					
Development. Odd Even	7 7	6 7	2 2	5 5	02127 02127
*Carney Court, Chsn., Private way, from Medford Street between Monument Street and Polk Street to O'Reilly Way between Monument Street and Polk Street. Note; this court, passes through a Housing Development.	2	4	1	1	02129
<b>Carol Avenue,</b> Bri., Public way, from Allston Street between Melvin Avenue and Summit Avenue to 1526 Commonwealth Avenue.	21	10	9	4	02146
<b>Carol Circle,</b> W.R., Public way, from 4959 Washington Street to approximately 460 feet northwesterly.	20	10	6	6	02132
<b>Carolina Avenue</b> , W.R., Public way, from Call Street at Everett Street and Williams Street to 62 South Street.	11	0	ſ	2	02120
1 - 137 2 - 142	11 19	9 6	6 6	2 2	02130 02130
*Carolina Place, W.R., Private way, from 111 Carolina Avenue to southeasterly.	11	9	6	2	02130
*Carolina Square, W.R., Private way, from 7 Carolina Avenue to southeasterly.	11	9	6	2	02130
<b>Carpenter Street,</b> S.B., Public way, from 10 General William H. Devine Way to 15 Preble Street.	7	6	2	5	02127
<b>Carroll Street</b> , W.R., Public way, from 293 Vermont Street to 886 Veterans of Foreign Wars Parkway.	20	17	6	6	02132
<b>Carrolton Road,</b> W.R., Public way, from 30 Schiller Road to the Boston and Dedham Boundary Line.	20	15	6	6	02132
<b>Carruth Street</b> , Dor., Public way, from 235 Ashmont Street to 410 Gallivan Boulevard.	20	15	0	U	02152
1 - 41, 2 - 40 43 - 81, 46 - 84	16 16	8 11	3 3	7 7	02124 02124
<b>Carson Street,</b> Dor., Public way, from 44 Crescent Avenue to Sydney Street between Crescent Avenue and Moseley Street.	13	7	3	3	02125
<b>Carter Street,</b> Chsn., Public way, from 108 Cambridge Street to opposite 40 Roland Street.	2	7	1	1	02129
<b>Carver Street,</b> B.P., Public way, from 162 Boylston Street to approximately 100 feet southerly.	5	1	2	1	02116
*Cary Place, Chsn., Private way, from 127 High Street to northeasterly and	2	6	1	1	
southeasterly. Cary Street, W.R., Private way, from Forest Hills Avenue to 16 Yale Terrace.	11	о 8	6	1	02129 02130
Caryll Street, Dor., Public way, from	11	0	0	2	02130
opposite 53 Maryknoll Street to 1087 Morton Street.	17	14	3	7	02126

Street	Wd	Prec	Dist	PWD	) Zip	Street	Wd	Prec	Dist	PWD	Zip
Casey Highway, W.R. Note; see Monsignor William J. Casey Highway.						Causeway Street, B.P., Public way, from 164 Prince Street to 150 Staniford Street at Lomasney Way. 1 - 141	3	6	1	1	02114
<b>Caspar Street,</b> W.R., Public way, from 30 Addington Road to 790 Veterans of Foreign Wars Parkway.	20	17	6	6	02132	2 - 250 147 - 293 294 - 298	3 3 3 3	5 4 2	1 8 1 1	1 1 1	02114 02114 02114 02114
<b>Caspian Way</b> , Dor., Public way, from 176 Savin Hill Avenue to approximately 56 feet northeast of 20 Rockmere Street at Savin Hill Park.	13	10	3	3	02125	<b>Cawfield Street,</b> Dor., Public way, from opposite 10 Eastman Street to opposite 23 Elder Street.	7	10	7	3	02125
Cass Street, W.R., from 2205 Centre Street to 92 Spring Street. Public way, from 2205 Centre Street to 20	15	10	5	5	02125	<b>Cazenove Street,</b> B.P., Public way, from 77 Chandler Street to approximately 275 feet northwesterly at the M.B.T.A. Railroad.	5	1	2	1	02116
<ul> <li>Powell Street.</li> <li>*Private way, from opposite 20 Powell Street to 92 Spring Street.</li> </ul>						<b>Cedar Avenue,</b> Dor., Private way, from 126 Bowdoin Avenue at 303 Geneva Avenue to 120 Olney Street.	14	4	4	3	02124
1 - 93 2 - 110, 95 - 111 <b>Cassnet Street,</b> Dor., Public way, from 52	20 20	16 5	6 6	6 6	02132 02132	*Cedar Park, Rox., Private way, from 114 Cedar Street to 40 Highland Park Street. Note; there is a branch to Cedar Park, from			_	10	
Dickens Street to approximately 160 feet northerly. Castle Court, B.P., Public way, from East	15	8	3	3	02122	3 Cedar Park to northwesterly. Cedar Place, Dor., Public way, from 61 Bird Street and 69 Monadnock Street to the	11	1	7	10	02119
Berkeley Street between Shawmut Avenue and Tremont Street to Emerald Court. *Castle Court, E.B., Private way, from 166	5	1	7	1	02118	M.B.T.A. Railroad. Odd Even	13 15	5 1	7 7	3 3	02125 02125
Everett Street to southeasterly. Castlegate Road, Dor., Public way, from	1	1	1	9	02128	*Cedar Road, W.R., Private way, from 51 Chestnut Road to opposite 119 Dana Road.	20	15	6	6	02132
490 Blue Hill Avenue to opposite 190 Normandy Street at 53 Washington Street.	14	3	4	3	02121	<b>Cedar Square,</b> Rox., Private way, from between and opposite 7 and 21 Juniper Street to opposite 45 Thornton Street.	9	5	7	10	02119
<b>Castle Rock Street,</b> Dor., Public way, from 10 Caspian Way to 9 Grampian Way.	13	10	3	3	02125	Cedar Street, Chsn., Public way, from 6 Bartlett Street to 27 High Street.	2	3	1	1	02129
<b>Castleton Street,</b> W.R., Public way, from 234 Jamaicaway to 351 South Huntington Avenue.	10	9	6	2	02130	Cedar Street, Dor., Public way, from opposite 197 Manchester Street to 101 River Street.	17	14	3	7	02126
<ul> <li>Cataumet Street, W.R., from 215 Pond Street at 5 Arborway to approximately 460 feet northeasterly.</li> <li>Public way, from 215 Pond Street at 5 Arborway to approximately 270 feet</li> </ul>						<b>Cedar Street,</b> Rox., Public way, from 100 Terrace Street to 2665 Washington Street. 1 - 69, 2 - 26 28 - 102, 71 - 95 99 - 177, 104 - 178	9 11 11	5 2 1	7 7 7	10 10 10	02119 02119 02119
northeasterly. *Private way, from the end of the public way to approximately 190 feet northeasterly.	19	2	6	2	02130	*Cedarcrest Circle, W.R., Private way, from opposite 22 Cedarcrest Road to approximately 540 feet southwesterly.	20	3	6	6	02132
<b>Catawba Street,</b> Rox., Public way, from Charlame Street to 10 Laurel Street.	12	5	7	3	02119	*Cedarcrest Lane, W.R., Private way, from 41 Cedarcrest Road to West Boundary Road.	20	3	6	6	02132
<ul> <li>*Catbird Court, W.R., Private way, from West Main Street to West Main Street.</li> <li>*Catenaccia Way, W.R., Private way, from</li> </ul>	14	9	4	7	02124	*Cedarcrest Road, W.R., Private way, from West Boundary Road to 82 Woodley					
opposite and near 113 Morton Street to northwesterly.	11	8	6	2	02130	Avenue. *Cedarcrest Terrace, W.R., Private way, from 70 Cedarcrest Road to approximately	20	3	6	6	02132
<b>Cathedral Square,</b> B.P., at the junction of Union Park Street and Washington Street.	3/8	1/7	2	1	02118	240 feet southwesterly. Cedar Grove Street, Dor., Public way, from	20	3	6	6	02132
<b>Catherine Street,</b> W.R., Public way, from 133 Bourne Street to opposite 70 Florian Street.	19	12	6	2	02131	1 Hill Top Street at Hallet-Davis Street to 23 Whitridge Street.	16	12	3	7	02124
Caton Street, H.P., Public way, from 144 Hollingsworth Street to 645 River Street.	18	5	5	8	02126	Cedar Lane Way, B.P., Public way, from 59 Chestnut Street to approximately 170 feet northwest of 115 Pinckney Street. Note; from 115 Pinckney Street to approximately 170 feet northwesterly, is a					
						public footway only.	5	5	8	1	02108

Street	Wd	Prec	Dist	PWI	D Zip	Street	Wd	Prec	Dist	PWD	Zip
<b>Cedarwood Road,</b> W.R., Public way, from 19 Hillcroft Road to 10 Moss Hill Road.	19	2	6	2	02130	Centre Court, Dor., Public way, from 386 Centre Street to approximately 220 feet	16	F	2	7	02122
Cedric Street, Rox., Public way, from opposite 63 Langdon Street to opposite 60 Magazine Street. Odd	8	5	7	10	02119	<ul> <li>northerly.</li> <li>*Centre Lane, W.R., Private way, from 2330 Centre Street to approximately 379 feet southeasterly.</li> </ul>	16 20	5 5	3 6	7 6	02122 02132
Even	8	6	7	10	02119	*Centre Place, Dor., Private way, from 218 Centre Street to northwesterly.	16	3	3	7	02122
<b>Cedrus Avenue,</b> W.R., Public way, from 174 Walworth Street to approximately 628 feet southeast of Washington Street. 1 - 15, 2 - 20 22 - 70, 25 - 67	20 18	9 10	5 5	6 6	02131 02131	<ul> <li>*Centre Place, Rox., Private way, from 61 Centre Street to northwesterly.</li> <li>Centre Street, Dor., Public way, from 411</li> </ul>	11	1	7	10	02112
*Cefalo Road, W.R., Private way, from 1689 Centre Street to approximately 423 feet northwesterly.	20	7	6	6	02132	Adams Street to opposite 607 Washington Street at Codman Square and to opposite 369 Talbot Avenue at Codman Square. 1 - 91, 2 - 170	17	6	4	7	02124
Celia Road, W.R., Public way, from 200 Bellevue Street to approximately 210 feet northeasterly.	20	14	6	6	02132	107 - 249, 192 - 260 265 - 321, 272 - 356 339 - 399, 364 - 404	16 16 16	3 4 5	3 3 3	7 7 7	02124 02122 02122
*Cemetery Lane, Dor., Private way, from 984 Washington Street to the Dorchester South Cemetery.	17	4	3	7	02126	<b>Centre Street,</b> Rox., W.R., Public way, from 50 John Eliot Square opposite 205 Roxbury Street to Columbus Avenue at Heath Street and after an interval, from 1542 Columbus Avenue to the Boston and					
<b>Cemetery Road,</b> W.R., Public way, from opposite 297 Forest Hills Street to Morton Street (southeast of the Forest Hills Rotary).	11	8	5	2	02130	Dedham Boundary Line. Note: the portion of Centre Street, from the Arborway to the Veterans of Foreign Wars Parkway, is under the care, control and					
Cenacle Road, Bri., Public way, from 185 Lake Street to 31 Willoughby Street.	22	8	9	4	02135	custody of the D.C.R. 1 - 45, 2 - 68	9	5	7	10	02119
<b>Centervale Park</b> , Dor., Public way, from 31 Bourneside Street to between 5 and 13 Upland Avenue.						47 - 249, 80 - 250 251 - 309, 252 - 316 315 - 339 324 - 360, 341 - 399	11 10 10 10	1 7 6 9	7 6 6 6	10 10 2 2	02119 02130 02130 02130
1 - 17 2 - 18	17 16	3 1	4 3	7 7	02124 02124	364 - 456 401 - 515, 462 - 502	19 19	1 3	6 6	2 2	02130 02130
<b>Centola Street,</b> Bri., Public way, from 60A Leo M. Birmingham Parkway to approximately 150 feet easterly.	22	5	9	4	02135	512 - 534 535 - 697, 542 - 620 622 - 670, 674 - 754 701 - 881	19 19 19 19	4 5 6 8	6 6 6	2 2 2 2	02130 02130 02130 02130
<b>Central Avenue,</b> Dor., Public way, from 70 River Street to the Boston and Milton Boundary Line.	17	14	3	7	02126	762 - 880, 887 - 895 902 - 1198, 911 - 1161 1171 - 1449, 1509 - 1633 1200 - 1518, 1453 - 1507	19 19 20 20	9 2 6 1	6 6 5	2 2 6 6	02130 02130 02131 02131
Central Avenue, H.P., Public way, from 655 Metropolitan Avenue and 71 Westminster Street to 1185 River Street. 1 - 17, 2 - 18	18	18	5	8	02136	1520 - 1736, 1651 - 1735 1741 - 1889, 1744 - 1884 1886 - 1954, 1891 - 1965 1964 - 2084	20 20 20 20	7 18 12 14	6 6 6	6 6 6	02132 02132 02132 02132
19 - 89, 20 - 90	18	13	5	8	02136	1977 - 2257, 2088 - 2384	20	5	6	6	02132
94 - 150, 97 - 117 121 - 149	18 18	14 15	5 5	8 8	02136 02136	2261 - 2423 2388 - 2680, 2425 - 2679	20 20	16 5	6 6	6 6	02132 02132
<b>Central Square,</b> E.B., at the junction of Bennington Street, Border Street, Liverpool Street, Meridian Street, Porter Street and Saratoga Street.						*Centre Street Terrace, Rox., Private way, from opposite 137 Centre Street to 147 Marcella Street.	11	1	7	10	02119
<b>Note;</b> this square, is also called, William C. Kelly Square.	1	4/6	1	9	02128	<b>Centre Terrace,</b> W.R., Public way, from 2268 Centre Street to approximately 604 feet southeasterly.	20	5	6	6	02132
<b>Central Street,</b> B.P., Public way, from Atlantic Avenue (the remaining portion of Atlantic Avenue, at it's original location, before it was relocated, in "1971") between						<b>Cerdan Avenue,</b> W.R., Public way, from 178 Weld Street to approximately 170 feet southwest of 2 Peak Hill Road.	20	6	6	6	02131
Milk Street and State Street to 36 Broad Street.	3	6	1	1	02109	<b>Cerina Road,</b> W.R., Public way, from 298 Lamartine Street to between 9 and 13 Oakdale Street.	19	6	6	2	02130
Central Wharf, B.P., Private way, from 248 Atlantic Avenue to Boston Harbor.	3	6	1	1	02110	<b>Ceylon Street,</b> Dor., Public way, from near 126 Bird Street to 310 Columbia Road.	10	4	7	2	02125
<b>Centre Avenue,</b> Dor., Public way, from 197 Centre Street to 1683 Dorchester Avenue.	16	3	3	7	02124	1 - 31, 2 - 32 33 - 105, 34 - 106	13 14	4 1	7 4	3 3	02125 02125

Street	Wd	Prec	Dist	PWI	) Zip	Street	We	l Prec	Dist	PWD	Zip
<b>Chamberlain Street,</b> Dor., Public way, from 25 Algonquin Street to 30 Harvard Street.	17	1	4	3	02124	Charles Street, B.P., Public way, from opposite 200 Boylston Street to Leverett Circle.					
<b>Chamblet Street,</b> Dor., Public way, from 38 Hartford Street to opposite 90 Magnolia Street.	13	4	7	3	02125	<b>Note</b> ; from a point approximately 30 feet south of the southerly line of Silver Place to Leverett Circle, is under the care, control and custody of the D.C.R.					
<b>Champlain Circle,</b> Dor., Public way, from opposite 21 School Street to approximately 150 feet southeasterly.	17	1	4	3	02124	3 - 29 2 - 176, 31 - 175 183 - 401 From Beacon Street to Boylston Street.	5 5 3 5	3 5 5 3	8 8 8 8	1 1 1	02114 02114 02114 02114
<b>Champney Place,</b> B.P., Private way, from 43 Anderson Street to westerly.	5	4	8	1	02114	<b>Charles Street</b> , Chsn., Public way, from opposite 411 Bunker Hill Street to between	5	5	0	1	02114
<b>Champney Street,</b> Bri., Public way, from 431 Faneuil Street to 28 Justin Road.	22	13	9	4	02135	and opposite 472 and 504 Main Street.	2	7	1	1	02129
Chandler Street, B.P., Public way, from 312 Columbus Avenue to approximately						Charles Street, Dor., Public way, from 1461 Dorchester Avenue to 462 Geneva Avenue.	15	8	3	3	02122
400 feet northeast of Berkeley Street. 1 - 87, 2 - 98 101 - 139, 100 - 152	5 4	1 1	2 2	1 1	02116 02116	Charles Street, H.P., Public way, from 18 Roxana Street to Town Street.	18	19	5	8	02136
<b>Channel Street</b> , S.B., Private way, from Harbor Street to Northern Avenue.	6	1	2	5	02210	Charles Street Footway, Dor., Public way, from 23 Charles Street to 7 Toledo Terrace. Note; this footway, goes around the Grover					
*Channel Center Street, S.B., Private way,		-				Cleveland School. *Charles Street Place, Chsn., Private way,	15	8	3	3	02122
from Binford Street to Iron Street. <b>Chapel Place,</b> B.P., Private way, from 165	6	1	2	5	02210 02114	from 461 Main Street to approximately 280 feet northeasterly.	2	7	1	1	02129
Friend Street to northeasterly. Chapel Road, H.P., Public way, from 64 Farrar Avenue to opposite 125 Safford	3	6	1	-		Charles Street South, B.P., Public way, from 200 Boylston Street to 333 Tremont Street.	5	1	2	1	02116
Street. <b>Chapin Avenue,</b> W.R., from opposite 458 La Grange Street to 20 Mt. Vernon Street. Public way, from 20 Mt. Vernon Street to Preston Road.	18	8	5	8	02136	Charlesbank Road, B.P., from 170 Charles Street to David G. Mugar Way. Note; this is a park road, is under the care, control and custody of the D.C.R. From Charles Street to the					
*Private way, from opposite 458 La Grange Street to Preston Road.	20	13	6	6	02132	Longfellow Bridge. From the Longfellow Bridge to	3	5	8	1	02114
Chapman Place, B.P., Public way, from Bosworth Street to 52 School Street.	3	6	1	1	02108	Embankment Road. Charles Ernest Andrews Footbridge, E.B.,	5	5	8	1	02114
Chappie Street, Chsn., Public way, from 385 Bunker Hill Street to 478 Medford Street.	2	7	1	1	02129	Public way, from 158 Wordsworth Street to 175 Wordsworth Street.	1	11/12	1	9	02128
Charbonnier Street, Chsn., Public way, from 436 Main Street to 472 Main Street.	2	, 7	1	1	02129	<b>Charlesgate</b> , B.P., Rox., the portion of the Parkway, southwest of Massachusetts Avenue, from the Charles River to the Back Bay Fens.					
<b>Charlame Place,</b> Rox., Public way, from opposite 140 Charlame Street to approximately 172 feet southwesterly.	12	5	7	10	02119	<b>Note;</b> this is a park road, is under the care, control and custody of the D.C.R.	5	2/9/10	8	10	02215
<b>Charlame Street,</b> Rox., Public way, from 12 Catawba Street to opposite 27 Laurel Street.	12	5	, 7	10	02119	<b>Charlesgate East</b> , B.P., Rox., from 1111 Boylston Street to near 30 Ipswich Street and after an interval, from near 425 Newbury Street to Charlesgate.					
Charlemont Street, Dor., Public way, from near 51 Delmont Street to 113 Minot		-				<b>Note;</b> this is a park road, is under the care, control and custody of the D.C.R.	5	9	8	10	02215
Street. Charles Circle, B.P., at the junction of Cambridge Street, Charles Street, Embankment Road and the Longfellow	16	9	3	7	02122	<ul> <li>Charlesgate West, B.P., Rox., from James J. Storrow Memorial Drive at Charlesgate to near 523 Newbury Street.</li> <li>Note; this is a park road, is under the care, control and custody of the D.C.R.</li> </ul>	5	10	8	10	02215
Bridge. <b>Note;</b> this circle, is under the care, control and custody of the D.C.R.	3	5	8	1	02114	<b>Charles Park Road,</b> W.R., Public way, from 99 Rivermoor Street at Gardner Street	20	5	5	6	02122
*Charles Road, Dor., Private way, from 183 Norfolk Street to northwesterly.	17	7	4	7	02124	to 1249 Veterans of Foreign Wars Parkway. <b>Charles River Avenue,</b> Chsn., Public way, from near 75 Constitution Road to approximately 375 feet southeasterly.	20 2		5	6 1	02132 02129
						Charles River Dam, B.P., Cambridge, from Charles Street at Leverett Circle (in the	2	-	•	-	/

Street	Wd	Prec	Dist	PWI	D Zip	Street	Wd	Prec	Dist	PWD	Zip
City of Boaton) to Land Boulevard (in the City of Cambridge). <b>Note;</b> this dam, is under the care, control and custody of the D.C.R.	3	5	8	1	02114	2 - 118, 55 - 119 120 - 316, 121 - 291 297 - 547, 318 - 464 466 - 630	1 1 1	4 5 10 9	1 1 1	9 9 9 9	02128 02128 02128 02128 02128
*Charles River Square, B.P., Private way, from Embankment Road between 32 Embankment Road and 141 Revere Street to approximately 200 feet easterly.						549 - 597 *Chelsea Terrace, E.B., Private way, from 138 Chelsea Street to northwesterly.	1	11 5	1	9 9	02128 02128
<b>Note;</b> there is a branch to Charles River Square, from 16 Charles River Square to between 117 and 141 Revere Street.	5	5	8	1	02114	<b>Cheney Street,</b> Rox., Public way, from 487 Blue Hill Avenue to 74 Elm Hill Avenue. 1 - 55, 2 - 98	12	7	7	10	02121
Charlesview Street, Bri., Public way, from 110 Bigelow Street to between 54 and 120 Newton Street.						57 - 97 <b>*Cheriton Road,</b> W.R., Private way, from 5 Education Product 258 Course Structure	12	2	7	10	02121
Odd Even	22 22	11 13	9 9	4 4	02135 02135	Edgemere Road to 258 Grove Street. Cherokee Street, Rox., Public way, from 35 Hillside Street to 44 Pontiac Street.	20 10	3	6 8	6 10	02132 02120
Charlotte Street, Dor., Public way, from 706 Blue Hill Avenue to opposite 50 Bradshaw Street.	14	7	4	3	02121	*Cherry Road, W.R., Private way, from near and opposite 3 Cedar Road to Cottage					
<b>Charme Avenue,</b> W.R., Public way, from 61 Neponset Avenue to opposite 60 Starbird Avenue.	18	7	5	6	02131	Road. Cheryl Lane, H.P., Public way, from 51 Stouchill Boad to approximately 275 foot	20	15	6	6	02132
Charter Street, B.P., Public way, from 556 Commercial Street to 392 Hanover Street.	10	,	5	0	02131	Stonehill Road to approximately 375 feet westerly and northerly. Chesbrough Road, W.R., Public way, from	18	19	5	8	02136
1 - 23, 2 - 24 23 - 115, 26 - 114	3 3	1 2	1 1	1 1	02113 02113	409 Baker Street to Tarleton Road. 1 - 29, 2 - 90 33 - 123	20 20	5 13	6 6	6 6	02132 02132
Chase Street, Dor., Public way, from opposite 226 East Cottage Street to 17 Willis Street.	12	<i>.</i>	2	2	00105	94 - 116 Cheshire Street, W.R., Public way, from 74	20	17	6	6	02132
Odd Even <b>Chatham Row</b> , B.P., Public way, from	13 7	6 9	3 2	3 3	02125 02125	Green Street to approximately 461 feet northeasterly.	19	6	6	6	02130
between 55 and 61 Chatham Street to 148 State Street.	3	6	1	1	02109	*Chester Park, Dor., Private way, from 1519 Blue Hill Avenue to 76 Regis Road.	18	21	5	7	02126
Chatham Street, B.P., Public way, from 8 Commercial Street to 21 Merchants Row.	3	6	1	1	02109	<ul> <li>*Chester Place, W.R., Private way, from 56 Maple Street to southwesterly.</li> <li>Chester Street, Bri., Public way, from 35</li> </ul>	20	18	6	6	02132
Chaucer Street, E.B., Public way, from 28 Moore Street to William F. McClellan Highway.	1	11	1	9	02128	Ashford Street to 1177 Commonwealth Avenue. 1 - 83, 2 - 50	21	3	9	4	02134
<b>Chauncy Street,</b> B.P., Public way, from 50 Essex Street to 55 Summer Street.	3	8	2	1	02111	62 - 110, 89 - 103 <b>Chesterfield Street,</b> H.P., Public way, from	21	4	9	4	02134
*Cheever Court, E.B., Private way, from 357 Summer Street to southwesterly.	1	1	1	9	02128	Neponset Valley Parkway between Buckingham Street and Milton Street to 91 Vallaro Road.					
Chellman Street, W.R., Public way, from 56 Addington Road to 760 Veterans of Foreign Wars Parkway.	20	17	6	6	02132	1 - 61, 2 - 114 65 - 111	18 18	20 19	5 5	8 8	02136 02136
<b>Chelmsford Street,</b> Dor., Public way, from 722 Adams Street to opposite 19 Charlemont Street.	16	9	3	7	02122	Chesterton Street, Rox., Public way, from Allerton Street between Gerard Street and Pompeii Street to 911 Massachusetts					
Chelsea Court, E.B., Private way, from 154 Chelsea Street to northwesterly.	1	5	1	9	02128	Avenue. Chestnut Avenue, Rox., W.R., Public way, from 278 Contro Street at Wirmon Blace to	8	6	7	10	02119
<b>Chelsea Street,</b> Chsn., Public way, from New Rutherford Avenue at City Square to Terminal Street.						from 278 Centre Street at Wyman Place to 58 Green Street. 1 - 77, 2 - 74	10	7	6	2	02130
1 - 97. 2 - 102	2	1	1	1	02129	80 - 260, 165 - 269 81 - 107	19 10	4 9	6 6	2 2	02130 02130
104 - 108	2 2	3 2	1	1	02129	111 - 161	19	1	6	$\frac{2}{2}$	02130
109 - 193, 112 - 192	2	2	1	1	02129	268 - 312, 271 - 311 <b>Chestnut Place,</b> Bri., Private way, from 48	19	6	6	2	02130
Chelsea Street, E.B., Public way, from 50 Maverick Square to the Chelsea Street						<ul> <li>Winship Street to southeasterly.</li> <li>*Chestnut Place, W.R., Private way, from</li> </ul>	22	3	9	2	02135
Bridge. 1 - 53	1	3	1	9	02128	221 Chestnut Avenue to westerly.	19	4	6	2	02130

Street	Wd	Prec	Dist	PWI	) Zip	Street	Wd	Prec	Dist	PWD	Zip
*Chestnut Road, W.R., Private way, from 48 Linden Road to Oak Road between Cottage Road and Pond Road.	20	15	6	6	02132	<b>Child Street,</b> W.R., Public way, from 89 Call Street to 90 South Street.	11	9	6	2	02130
Chestnut Square, W.R., from 202 Chestnut	20	15	0	0	02132	*Children's Way, Rox., Private way, from 43 Binney Street to Shattuck Street.	4	10	8	10	02115
Avenue to 226 Chestnut Avenue. Public way, from 202 Chestnut Avenue to approximately 283 feet southwest of 5 Glenvale Terrace. *Private way, from the end of the public way to 226 Chestnut Avenue.	19	4	6	2	02130	Chilton Road, W.R., from 678 Veterans of Foreign Wars Parkway to 625 Weld Street. Public way, from Maple Street between Avalon Road and Corey Street to 625 Weld Street.					
<b>Chestnut Street,</b> B.P., Public way, from David G. Mugar Way to 21 Walnut Street. 1 - 57, 2 - 78	5	3	8	1	02108	*Private way, from Maple Street between Avalon Road and Corey Street to 678 Veterans of Foreign Wars Parkway.	20	20	6	6	02132
57A - 115, 80 - 144	5	5	8	1	02108	Chipman Street, Dor., Public way, from 68 Norfolk Street to opposite 62 Torrey Street.	17	8	4	7	02124
Chestnut Street, Chsn., Public way, from Lowney Way at 28 Adams Street to 7 Monument Square.	2	1	1	1	02120	*Chisholm Lane, W.R., Private way, from 35 Chisholm Road to 30 Highfield Road.	18	10	5	6	02131
1 - 21, 2 - 20 22 - 72, 25 - 73	$\frac{2}{2}$	1 3	1 1	1 1	02129 02129	Chisholm Road, W.R., Public way, from 15 Cornell Street to opposite 438 Poplar					
<b>Chestnut Street,</b> H.P., Public way, from 40 Austin Street to 62 Braeburn Road.	18	12	3	8	02136	Street. Chisholm Terrace, W.R., Public way, from	18	10	5	6	02131
Chestnut Street, W.R., from 203 Perkins Street to the Boston and Brookline Boundary Line.						31 Chisholm Road to approximately 143 feet northwesterly.	18	10	5	6	02131
Note; this is a park road, under the care, control and custody of the D.C.R. Odd Even	19 10	3	6 6	2 2	02130 02130	<b>Chiswick Road,</b> Bri., Public way, from opposite 122 Englewood Avenue to approximately 94 feet northwest of Chiswick Terrace.					
	10	7	0	2	02130	1 - 61, 20 - 98	21	15	9	4	02146
*Chestnut Terrace, W.R., Private way, from 235 Lamartine Street to						2 - 14	21	16	9	4	02146
northwesterly.	19	4	6	2	02130	63 - 153 100 - 150	21 21	13 15	9 9	4 4	02146 02135
•						157 - 205, 158 - 204	22	9	9	4	02135
<b>Chestnut Hill Avenue,</b> Bri., Public way, from 360 Washington Street to the Boston and Brookline Boundary Line. 1 - 31, 2 - 56	22	3	9	4	02135	Chiswick Terrace, Bri., Public way, from 197 Chiswick Road to 45 Portina Road.	22	9	9	4	02135
35 41 - 81, 66 - 184	22 21	9 13	9 9	4 4	02135 02135	Chittick Road, H.P., Public way, from 842 Truman Parkway to approximately 435 feet					
83 - 225	22	9	9	4	02135	southeast of 96 Washington Street.					
190 - 210	21	15	9	4	02135	6 - 40, 15 - 49	18	18	5	8	02136
229 - 348	21	16	9	4	02135	68 - 138, 71 - 139	18	17	5	8	02136
230 - 340 350 - 374	21 21	16 15	9 9	4 4	02135 02146	Chmielinski Square, S.B.					
351 - 381	21	16	9	4	02140	Note; see Reverend John M. Chmielinski					
392 - 402	21	14	9	4	02146	Square.					
<b>Chestnut Hill Driveway</b> , Bri., from Beacon Street, going around the Chestnut Hill Reservoir to 1950 Commonwealth Avenue.						Choice Way, Rox., Public way, from Ruggles Street to Whittier Street.	9	4	7	10	02120
<b>Note;</b> this is a park road, under the care, control and custody of the D.C.R.	21	16	9	4	02135	<b>Chopin Plaza,</b> Rox., Public way, at the junction of Huntington Avenue and Massachusetts Avenue.					
Cheverus Road, Dor., Public way, from near 1709 Dorchester Avenue to						Note; in front of Symphony Hall.	4	8	8	10	02115
approximately 378 feet southwesterly. *Chickamauga Park, Rox., Private way,	6	3	3	7	02124	Christopher Street, Dor., from 1534 Dorchester Avenue to northeast of 12 Sturtevant Street.					
from 153 Highland Street to approximately 180 feet northwesterly.	11	2	7	10	02119	Public way, from 1534 Dorchester Avenue to approximately 286 feet northeasterly and					
<b>Chickatawbut Street,</b> Dor., Public way, from 40 Glide Street to 361 Neponset Avenue.	1.6	10	2	-	00100	after an interval, from opposite 309 Adams Street to 11 Sturtevant Street. Private way, from 12 Sturtevant Street to northeasterly.					
1 - 47, 2 - 30 32 - 82 1/2, 49 - 81	16 16	10 9	3 3	7 7	02122 02122	1 - 21, 2 - 20 70 - 84, 71 - 85	16 16	1 2	3 3	7 7	02122 02122
<b>Chilcott Place,</b> W.R., Public way, from 3160 Washington Street to approximately 477 feet southeasterly.	11	5	7	2	02130	*Christy Lane, H.P., Private way, from 110 Turtle Pond Parkway northwesterly.	18	19	5	8	02122
Child Street, H.P., Public way, from 12						*Church Avenue, S.B., Private way, from		-	-	_	00.00
Chestnut Street to 215 Reservation Road.	18	12	5	8	02136	357 West Broadway to southwesterly.	6	3	2	5	02127

Street	Wd	Prec	Dist	PW	D Zip	Street	Wd	Prec	Dist	PWD	Zip
*Church Court, Chsn., Private way, from 109 Warren Street to northeasterly.	2	3	1	1	02129	<b>Claremont Park</b> , B.P., Public way, from Claremont Street to 535 Columbus Avenue.	4	4	7	1	02118
<b>Church Green,</b> B.P., at the junction of Bedford Street, Lincoln Street and Summer Street.	3	6	1	1	02111	<b>Claremont Street,</b> B.P., Private way, from Private Alley No. 505 to 84 West Rutland Square.	4	4	7	1	02118
<b>Church Street,</b> B.P., Public way, from opposite 27 Columbus Avenue to 351 Tremont Street.	5	1	2	1	02116	Clarence Street, Rox., Public way, from 436 Dudley Street to 113 George Street.	8	5	7	3	02119
Church Street, Dor., Public way, from Adams Street at 339 Bowdoin Street at	15		2	2	00100	*Clarendon Park, W.R., Private way, from 178 Metropolitan Avenue to 77 Whitford Street.	18	9	5	6	02131
Eaton Square to 23 East Street. Church Street, H.P., from 1557 River Street	15	4	3	3	02122	<b>Clarendon Square,</b> B.P., at the junction of Clarendon Street and Columbus Avenue.	4/5	1	2	1	02116
to 66 Sunnyside Street. Public way, from 1557 River Street to 48 Hillis Road. *Private way, from 63 Hillis Road to 66 Sunnyside Street.	18	19	5	8	02136	Clarendon Street, B.P., Public way, from James J. Storrow Memorial Drive to 557 Tremont Street. Note; the portion of Clarendon Street, from 180 Beacon Street to James J. Storrow					
Church Street, W.R., Public way, from opposite 1646 Centre Street to the Boston and Brookline Boundary Line. 1 - 61	20	6	6	6	02132	Memorial Drive, is under the care, control and custody of the D.C.R. 1 - 79 2 - 80	5 4	1 1	2 2	1 1	02116 02116
2 - 50 84 - 220, 95 - 229	20 20	7 19	6 6	6 6	02132 02132	125 - 209, 130 - 208 211 - 285	4 5	2 6	2 8	1 1	02116 02116
<b>Churchill Road,</b> W.R., Public way, from 64 St. Theresa Avenue to approximately 444 feet northeasterly.	20	14	6	6	02132	212 - 280 Claridge Terrace, Dor., Public way, from 17 Wentworth Street to approximately 199	5	7	8	1	02116
Ciao Footway, E.B. Note; see Reverend Anthony Ciao Footway.						northwesterly. Clark Street, B.P., Public way, from near 300 Commercial Street to 391 Hanover	17	8	4	7	02124
*Circuit Avenue, H.P., Private way, from Commonwealth Road to Ruskin Road.	18	8	5	8	02136	Street. Clarken Court, Chsn., Public way, from 314A Bunker Hill Street to approximately	3	1	1	1	02109
<b>Circuit Square,</b> Rox., Private way, from 34 Circuit Street to opposite 47A Circuit Street.	12	1	7	3	02119	155 feet southwesterly. Clarkson Street, Dor., Public way, from 80	2	5	1	1	02129
<b>Circuit Street,</b> Rox., Public way, from 39 Walnut Avenue to opposite 2591 Washington Street.						Barry Street to opposite 27 Hendry Street. 1 - 21, 2 - 20 25 - 85, 28 - 88	15 15	43	3	33	02125 02125
1 - 23, 45 - 103 2 - 48, 25 - 41	12 12	1 3	7 7	3 3	02119 02119	87 - 195, 90 - 116 <b>Clarkwood Street,</b> Dor., Public way, from	15	2	4	3	02125
50 - 100 City Square, Chsn., bounded by Chelsea	9	5	7	3	02119	1268 Blue Hill Avenue to 495 Norfolk Street.	14	14	4	7	02126
Street, Harvard Street, Main Street, New Rutherford Avenue and Park Street.	2	1	1	1	02129	<b>Claron Street, W.R.</b> , Public way, from 531 Beech Street to opposite 32 Hautevale Street.	18	11	5	6	02131
<b>City Hall Avenue,</b> B.P., Public way, from Court Square (at the rear of 45 School Street at Pie Alley) to 31 School Street.	3	6	1	1	02108	Claxton Street, W.R., Public way, from Brookway Road between Aldwin Road and	10		U	0	02101
*City Point Court, S.B., Private way, from near 881 East First Street to southerly.	6	7	2	5	02127	Elven Road to 3936 Washington Street. Odd Even	19 19	11 7	5 6	2 2	02131 02131
*City View Road, Bri., Private way, from opposite 269 Summit Avenue to approximately 298 feet southwesterly.	21	10	9	4	02146	*Clay Street, H.P., Private way, from 56 Harvard Avenue to 1188 Hyde Park Avenue.	18		5	8	02136
<b>Clancy Road,</b> Dor., Public way, from 14 Pleasant Hill Avenue to 935 Washington Street.	17	4	3	7	02124	<b>Claybourne Street,</b> Dor., Public way, from 11 Bowdoin Street to Park Street between Greenbrier Street and Washington Street.	10	15	5	0	02150
Clapp Street, Dor., Public way, from 221 Boston Street to 1200 Massachusetts Avenue.						1 - 105, 34 - 60 2 - 22 74 - 110	17 15 17	1 5 3	4 4 4	3 3 3	02124 02124 02124
Odd Even	7 7	8 9	2 2	3 3	02125 02125	<b>Claymont Terrace,</b> Dor., Public way, from 145 Neponset Avenue to 21 Queen Street.	16	5	3	7	02122
<b>Clare Avenue,</b> H.P., W.R., Public way, from opposite 969 Canterbury Street at Navarre Street to opposite 21 Collins Street.	18	8	5	8	02131	<b>Claymoss Road,</b> Bri., Public way, from 1619 Commonwealth Avenue to opposite 23 Monastery Road.	10	J	2		

Street	Wd	Prec	Dist	PW	D Zip	Street	Wd	Prec	Dist	PWD	Zip
1 - 27 2 - 86, 31 - 91 <b>Clayton Place,</b> Dor., Private way, from 54 Clayton Street to southeasterly.	21 21	10 11	9 9	4 4	02135 02135	Public way, from between 1002 and 1022 Canterbury Street to approximately 1,183 feet southwesterly, *Private way, from the end of the public	10	0	_	0	02121
1 - 3 2	15 15	6 8	3 3	3 3	02122 02122	way to 60 Grew Avenue. Clifford Street, H.P., Public way, from 223 Neponset Valley Parkway to approximately	18	9	5	8	02131
<b>Clayton Street,</b> Dor., Public way, from 67 Greenwich Street to 51 Park Street.	15	ſ	2	2	02122	250 feet southwest of 59 Millstone Road. Clifford Street, Rox., Public way, from 165	18	20	5	8	02136
1 - 39, 2 - 48 41 - 89, 50 - 90 91 - 131, 92 - 132	15 15 16	6 8 2	3 3 3	3 3 3	02122 02122 02122	Blue Hill Avenue to 300 Warren Street. Clifton Street, Dor., Rox., Public way, from	12	4	7	10	02119
Clearwater Drive, Dor., Public way, from opposite 77 Maryknoll Street to 1111 Morton Street.	17	14	3	7	02126	51 Shirley Street to 71 Clifton Street at Batchelder Street and from a point approximately 350 feet east and south of 71 Clifton Street at Batchelder Street to opposite 675 Dudley Street at the Uphams					
Clearway Street, Rox., from Belvidere Street to 200 Massachusetts Avenue. Public way, from 200 Massachusetts Avenue to Dalton Street.						Corner M.B.T.A. Railroad Station. 1 - 15, 21 - 121, 38 - 100 2 - 36, 17 - 19	8 8	5 6	7 7	3 3	02119 02119
*Private way, from Dalton Street to Belvidere Street.	4	6	8	10	02115	Cliftondale Street, W.R., Public way, from 35 Kittredge Street to 24 Rosecliff Street.	18	10	5	6	02131
Cleary Square, H.P., at the junction of Hyde Park Avenue and River Street.	18	12/18	5	8	02136	*Clinton Place, Chsn., Private way, from near 83 Cambridge Street to 40 Perkins Street.					
*Cleaves Street, W.R., Private way, from 2037 Columbus Avenue to 4 School Street Place.	11	5	7	10	02119	<b>Note;</b> vehicular access from 40 Perkins Street only.	2	7	1	1	02129
<b>Clematis Street,</b> Dor., Public way, from 291 Centre Street to opposite 29 Whitten Street.	16	4	3	7	02122	<b>Clinton Street,</b> B.P., Public way, from the John F. Fitzgerald Expressway to opposite 20 North Street.					
<b>Clement Avenue,</b> W.R., from 152 Park Street to 641 West Roxbury Parkway. Public way, from 152 Park Street to 73						Odd Even <b>Clipper Ship Lane,</b> E.B., Public way, from	3 3	6 1	1 1	1 1	02109 02109
<ul> <li>Anawan Avenue.</li> <li>*Private way, from 74 Anawan Avenue to 641 West Roxbury Parkway.</li> </ul>	20	11	6	6	02132	Monsignor Albert A. Jacobbe Road to opposite 156 Sumner Street.	1	3	1	9	02128
<b>Clementine Park</b> , Dor., Public way, from near 168 Centre Stree to opposite 3 Dayton		11	0	0		<b>Clive Street,</b> W.R., Public way, from 47 Boylston Street to opposite 69 Spring Park Avenue.	19	4	6	2	02130
Street. Clermont Street, Dor., Public way, from 51	17	6	4	7	02124	<b>Clover Street,</b> Dor., Public way, from 756 Gallivan Boulevard to 24 Minot Street.	16	10	3	7	02122
Bailey Street to opposite 38 Fuller Street. Cleveland Circle, Bri., at the junction of	17	11	4	7	02124	<b>Cobden Street,</b> Rox., Public way, from 291 Walnut Avenue to opposite 2989	11	3	7	3	02119
Beacon Street, Chestnut Hill Avenue and Sutherland Road.	21	16	9	4	02146	Washington Street. Cocoanut Grove Lane, B.P., Private way,	11	3	/	3	02119
*Cleveland Park, Rox., Private way, from 4 Cleveland Street to southeasterly.	12	1	7	10	02119	from opposite 18 Piedmont Street to Shawmut Street.	5	1	2	1	02116
Cleveland Place, B.P., Public way, from 16 Margaret Street to 17 Snow Hill Street.	3	3	1	1	02113	<b>Codman Park,</b> Rox., Public way, from 11 Brinton Street to approximately 61 feet southwest of 15 Townsend Street.	11	3	7	10	02119
Cleveland Street, H.P., Public way, from 37 Brainard Street to 1385 River Street.	18	12	5	8	02136	<b>Codman Square,</b> Dor., at the junction of Centre Street, Norfolk Street, Talbot Avenue and Washington Street.	17	5	4	7	02124
<b>Cleveland Street,</b> Rox., Public way, from 28 Moreland Street to 37 Winthrop Street.	12	1	7	10	02119	Codman Street, Dor., Public way, from 88 Gallivan Boulevard to Nevada Street	17	5	4	/	02124
<b>Clevemont Avenue,</b> Bri., Public way, from 19 Everett Street to approximately 202 feet southeasterly.	22	2	9	4	02134	between and opposite Driscoll Drive and Fendale Avenue.	17	4	3	7	02124
						<b>Codman Hill Avenue,</b> Dor., Public way, from opposite 165 Milton Avenue to 905 Washington Street.	17	4	3	7	02124
						<b>Coffey Street,</b> Dor., Public way, from 283A Neponset Avenue to 14 Newhall Street.	16	10	3	7	02122
Cliffmont Street, W.R., from between 1002 and 1022 Canterbury Street to 60 Grew Avenue.						<b>Cohasset Street,</b> W.R., Public way, from 73 Albano Street to 27 Corinth Street.	20	2	5	6	02131

Street	Wd	Prec	Dist	PW	D Zip	Street	Wd	Prec	Dist	PWD	) Zip
<b>Colberg Avenue</b> , W.R., Public way, from 234 Belgrade Avenue to between 684 and 700 West Roxbury Parkway. 1 - 153, 84 - 158 2 - 64	20 20	8 2	5 5	6 6	02131 02131	Colorado Street, Dor., from 654 Cummins Highway to 90 Mattapan Street. Public way, from 90 Mattapan Street to 55 Monterey Avenue and after an interval, from 88 Messinger Street to approximately					
<b>Colbert Street,</b> W.R., Public way, from 1680 Centre Street to 87 Guernsey Street.	20	7	6	6	02132	480 feet southwesterly. *Private way, from 56 Monterey Avenue to near 83 Messinger Street and from a point					
<b>Colborne Path</b> , Bri., Public way, from 68 Colborne Road to 111 Nottinghill Road.	21	11	9	4	02135	approximately 480 feet southwest of 88 Messinger Street to 654 Cummins					
<b>Colborne Road,</b> Bri., Public way, from 52 Blenford Road to 1677 Commonwealth Avenue.	21	11	9	4	02135	Highway. 1 - 157, 20 - 158 161 - 273, 162 - 274	18 18	3 21	7 5	7 7	02126 02126
<b>Colburn Street,</b> Rox., Private way, from 872 Huntington Avenue to approximately 125 feet southeasterly and from 40 South Huntington Avenue to approximately 168 feet northeasterly.	10	8	8	10	02130	Columbia Road, Dor., S.B., Public way, from 612 Blue Hill Avenue to Marine Park at Farragut Road and William J. Day Boulevard. Note; from Edward Everett Square (the junction of Boston Street, Columbia Road, East Contract Street, Columbia Road,					
<b>Colby Road,</b> W.R., Public way, from 1453 Centre Street to 160 Weld Street. 1 - 21, 22 - 26 2 - 20	$20 \\ 20$	6 1	6 5	6 6	02131 02131	East Cottage Street and Massachusetts Avenue) to Old Colony Avenue, is under the care, control and custody of the MassDOT.					
<b>Colchester Street,</b> H.P., Public way, from 237 Neponset Valley Parkway to approximately 240 feet southwest of 67 Millstone Road.	_ •	20	5	8	02136	1 - 15, 2 - 164 21 - 111 115 - 163 165 - 295, 166 - 310 317 - 499, 320 - 490	14 14 14 14 15	3 6 4 1 1	4 4 4 3	3 3 3 3 3 3	02121 02121 02121 02121 02125
<b>Colebrook Street,</b> S.B., Public way, from 151 H Street to approximately 223 feet westerly.	7	3	2	5	02127	500 - 588, 505 - 589 592 - 700, 595 - 701 703 - 801, 708 - 800 802 - 898	13 7 7 7	5 10 9 8	7 7 2 2	3 3 3 3	02125 02125 02125 02125 02125
<b>Coleman Street,</b> Dor., Public way, from 118 Hamilton Street to 12 Hendry Street. 1 - 19, 2 - 20 23 - 99, 24 - 96	15 15	4	3 3	3 3	02125 02125	809 - 875 900 - 916 928 - 1180, 939 - 1297 1188 - 1238	13 7 7 7	7 8 7 6	3 2 2 2	3 3 5 5	02125 02127 02127 02127
<b>Coleridge Street,</b> E.B., from 1 Short Street to approximately 200 feet northeast of 186 Wordsworth Street. 1 - 139, 2 - 138	1	11	1	9	02128	1240 - 1326 1299 - 1519, 1328 - 1478 1482 - 1518 1522 - 1812, 1523 - 1849 1824 - 1890, 1851 - 1889	7 7 7 7 6	4 3 2 1 9	2 2 2 2 2 2	5 5 5 5 5	02127 02127 02127 02127 02127 02127
141 - 183, 146 - 184 <b>Coleus Park</b> , Dor., Public way, from	1	12	1	9	02128	Columbia Square, Dor., at the junction of Columbia Road, Dudley Street and	Ũ	-	-	U	02127
opposite 119 Intervale Street to 99 Lawrence Avenue.	14	1	4	3	02121	Stoughton Street. Columbia Street, H.P., Private way, from	7/13	5/10	7	3	02125
<b>Colgate Road,</b> W.R., Public way, from 3969 Washington Street to approximately 461 feet northwesterly at the M.B.T.A.						opposite 980 American Legion Highway to 104 Navarre Street. *Columbia Terrace, Dor., Private way,	18	8	5	8	02136
Railroad. <b>Collins Street,</b> H.P., Public way, from 870 Hyde Park Avenue to approximately 330		11		2	02131	from 2 Richfield Street and 315 Columbia Road to southeasterly.	15	1	3	3	02125
feet northeast of 115 Bradlee Street. <b>Colliston Road,</b> Bri., Public way, from 78 Kilsyth Road to 27 Lanark Road.	18 21	8 12	5 9	8	02136 02146						
Colonel Michael J. McDonough Way, S.B., Private way, from General Lawrence J. Logan Way between Monsignor Dennis F. O'Callaghan Way and Old Colony Avenue to Old Colony Avenue between General William H. Devine Way and General Lawrence J. Logan Way. Note; this street, passes through a Housing											
Development. Colonial Avenue, Dor., Public way, from New England Avenue between Mallard Avenue and Southern Avenue to 287 Talbot Avenue.	7 17	7 5	2	5	02127 02124	<b>Columbus Avenue,</b> B.P., Rox., Public way, from near 20 Park Plaza at Park Square to Melnea Cass Boulevard and after an interval, from Malcolm X Boulevard at Tremont Street to 377 Walnut Avenue.					

Street	Wd	Prec	Dist	PW	D Zip	Street	Wd	Prec	Dist	PWD	Zip
1 - 187, 2 - 262	5	1	2	1	02116	Note; the portion of Commonwealth					
195 - 389	4	2	2	1	02116	Avenue, from Charlesgate East to					
280 - 380	4	1	2	1	02116	Charlesgate West, is under the care, control					
399 - 475, 400 - 450	4	3	2	1	02116	and custody of the D.C.R.					
474 - 560, 479 - 559	4	4	7	1	02118	Note; the bridge crossing over the Muddy					
561 - 575, 564 - 574	9	2	7	1	02118	River, is under the care, control and					
576 - 622, 577 - 629	9	3	7	10	02118	custody of the MassDOT. <b>Note;</b> the portion of Commonwealth					
630 - 734, 631 - 731	9	4	7	10	02118	Avenue, from Essex Street to					
733 - 841, 736 - 834	9 11	4 1	7 7	10 10	02120 02120	approximately 403 feet northwesterly, is					
1167 - 1499, 1206 - 1430 1432 - 1500	11	1	7	10	02120	under the care, control and custody of the					
1501 - 1573, 1502 - 1572	11	1	7	10	02120	MassDOT.					
1574 - 1850	11	2	7	10	02119	Note; the portion of Commonwealth					
1575 - 1963, 1852 - 1948	11	4	6	10	02119	Avenue, from between 11 and 15 Arlington					
1952 - 2080, 1965 - 2079	11	5	7	10	02119	Street to Kenmore Street, is part of, the Boston Park Road System.					
Columbus Square, B.P., at the junction of						1 - 89, 2 - 90	5	6	8	1	02116
Columbus Avenue and Warren Avenue.	4	3	2	1	02118	91 - 193, 92 - 192	5	7	8	1	02116
Colwell Avenue, Bri., Public way, from 36						194 - 280, 195 - 277	5	8	8	1	02116
Portina Road to approximately 300 feet						281 - 387, 282 - 366	5	9	8	1	02116
southeasterly.	22	9	9	4	02135	370 - 390, 425 - 661	5	10	8	1/4	02215
•				•	02100	389 - 419	5	9	8	1	02115
Comet Place, B.P., Public way, from 137						392 - 596	5 21	10	8	1/4	02159
Northampton Street to opposite 537	_		_			612 - 728, 671 - 1005 732 - 1054, Town of Brookline.	21 21	2 2	8 8	4 4	02215 02215
Shawmut Avenue.	9	3	7	1	02118	1007 - 1123	21	23	8 9	4	02215
Commercial Court, B.P., Private way, from						1007 - 1125 1056 - 1122	21	3	9	4	02215
488 Commercial Street to southwesterly.	3	2	1	1	02109	1124 - 1222	21	3	9	4	02213
-	U	-	•	•	02107	1125 - 1197	21	3	9	4	02134
Commercial Street, B.P., Public way, from						1201 - 1269, 1226 - 1322	21	5	9	4	02134
near 164 Prince Street to Clinton Street and						1277 - 1400	21	7	9	4	02134
after an interval, from near 64 Chatham						1330 - 1386	21	8	9	4	02134
Street to 160 State Street. 1 - 47, 2 - 28	2	6	1	1	02109	1396 - 1400	21	9	9	4	02134
38 - 376, 49 - 371	3 3	6 1	1 1	1 1	02109	1401 - 1427	21	7	9	4	02135
377 - 601, 440 - 594	3	2	1	1	02109	1402 - 1504	21	9	9	4	02135
384 - 420	3	$\frac{2}{2}$	1	1	02109	1429 - 1597	21	9	9	4	02135
426 - 438	3	1	1	1	02109	1516 - 1576, 1607 - 1619	21	10	9	4	02135
598 - 610	3	3	1	1	02109	1578 - 1700	21	12	9	4	02135
570 010	5	5	1	1	0210)	1625 - 1725	21	11	9	4	02135
Commercial Wharf East, B.P., Private						1706 - 1782, 1729 - 1799	21	13	9	4	02135
way, from 104 Atlantic Avenue to						1784 - 1860, 1807 - 1857	21	15	9	4	02135
southeasterly.	3	1	1	1	02110	1863 - 1965, 1866 - 2200	21	16	9	4	02135
Commercial Wharf West, B.P., Private						1995 - 2025	22	9 8	9 9	4	02135
way, from 79 Atlantic Avenue to 145						2029 - 2299	22	8	9	4	02135
Commercial Street.	3	1	1	1	02110	Commonwealth Court, Bri., Public way,					
						from 1488 Commonwealth Avenue to					
*Commodore Terrace, H.P., Private way,						approximately 128 feet southeasterly.	21	9	9	4	02135
from 20 Perkins Avenue to approximately	10	12	5	8	02136	Commence 14 Dec 1 UD Driverte anno					
170 feet southwesterly.	10	12	5	0	02150	<b>Commonwealth Road,</b> H.P., Private way, from near 980 American Legion Highway					
Commodore Winslow Square, Rox., at the						to 121 Ruskin Road.	18	8	5	8	02136
junction of Dudley Street and Warren							10	0	5	0	02150
Street.	9/12	1/5	1	10	02119	Commonwealth Terrace, Bri., Public way,					
Common Street, Chsn., Public way, from						from opposite 208 Allston Street to 1474		-	-		
14 Adams Street to 37 Winthrop Street.	2	1	1	1	02129	Commonwealth Avenue.	21	9	9	4	02146
14 Adams Succe to 57 windhop Succe.	2	1	1	1	02129	Como Road, H.P., Public way, from 11					
						Ernest Avenue to 137 Readville Street.	18	20	5	8	02136
						*Concord Avenue, Chsn., Private way,					
						from Jefferson Avenue at the rear of 9					
						Trenton Street to southeast of 3 Lexington Street.	2	4	1	1	02129
						Stiect.	2	4	1	1	02129
						Concord Place, B.P., Private way, from 4					
						Concord Square to 109 Worcester Street.					
						Note; there is a branch to Concord Place,					
						from the rear of 4 Concord Square to Private					
						Alley No. 517 (at the rear of 42 Concord	A	А	7	1	02110
Commonwealth Avenue, B.P., Bri., Rox.,						Square).	4	4	7	1	02118
Public way, from between 11 and 15						<b>Concord Square,</b> B.P., Public way, from 510 Columbus Avenue to 719 Tremont					
Arlington Street to the Boston and Newton						Street.	4	4	7	1	02118

Public way, from between 11 and 15 Arlington Street to the Boston and Newton Boundary Line.

Street.


Street	Wd	Prec	Dist	PWI	D Zip	Street	Wd	Prec	Dist	PWD	Zip
<b>Concord Street,</b> Chsn., Public way, from 150 Bunker Hill Street to 29 Monument Square.	2	4	1	1	02129	<b>Converse Street,</b> Bri., Public way, from 195 Parsons Street to approximately 312 feet northeasterly.	22	11	9	4	02135
<b>Condor Street,</b> E.B., Public way, from 429 Border Street to near and opposite 317 East						<b>Conway Street,</b> W.R., Public way, from 23 Fairview Street to 805 South Street.	20	4	5	6	02131
Eagle Street at Lexington Square. 1 - 187, 2 - 172 174 - 334, 193 - 331	1 1	8 9	1 1	9 9	02128 02128	<b>Cook Street,</b> Chsn., Public way, from 259 Bunker Hill Street to 330 Medford Street.	2	5	1	1	02129
Congress Street, B.P., S.B., Public way, from 295 Northern Avenue to 50 Sudbury Street. Note; the portion of Congress Street, from						*Cook Street Court, Chsn., Private way, from 20 Cook Street to northwest of Sheafe Street.	2	5	1	1	02129
Boston Wharf Road to Northern Avenue, is under the care, control and custody of the M.P.A. 1	3	6	1	1	02114	Cookson Terrace, Dor., from 98 Babson Street to 10 Dania Street. Public way, from 98 Babson Street to 27 Merola Park.					
2 - 95 113 - 258	3 3	6 6	1 1	1 1	02109 02110	*Private way, from 26 Merola Park to 10 Dania Street.	18	4	4	7	02126
263 - 303 308 - 384, 313 - 389	3 6	6 1	1 2	1 5	02210 02210	*Coolidge Avenue, B.P., Private way, from 120 Cambridge Street to southeasterly and from 34 Temple Street to northeasterly.	3	6	1	1	02114
Congreve Street, W.R., Public way, from 1528 Centre Street to 931 South Street. Odd	20	1	5	6	02131	<b>Coolidge Place,</b> S.B., Private way, from 112 Bolton Street to 217 West Second Street.	6	1	2	5	02127
Even Coniston Road, W.R., Public way, from 52 Selwyn Street to 84 Walter Street.	20 20	7	6 5	6 6	02131 02131	<b>Coolidge Road,</b> Bri., Public way, from 41 Mansfield Street to 283 North Harvard Street.					
<b>Conley Street,</b> Dor., Public way, from Tenean Street (the portion of Tenean Street,	20	•	5	0	02101	1 - 73, 2 - 54 62 - 70	22 22	1 2	9 9	4 4	02134 02134
located on the easterly side of the State Highway near Lawley Street) to 944 William T. Morrissey Boulevard. <b>Note;</b> the portion of Conley Street, from 60						*Coolidge Road, Dor., Private way, from 872 Washington Street to approximately 148 feet northeasterly.	17	4	3	7	02124
Tenean Street to Tenean Street (the portion of Tenean Street, located on the easterly side of the State Highway near Lawley						Cooper Street, B.P., Public way, from 45 North Washington Street to 110 Salem Street. Copeland Park, Rox., Public way, from 59	3	4	1	1	02113
Street, is under the care, control and custody of the D.C.R.	16	10	3	7	02122	Copeland Street to approximately 126 feet southeasterly.	12	4	7	10	02119
<b>Conrad Street,</b> Dor., Public way, from 33 Sumner Street to approximately 226 feet northwesterly.	7	10	7	3	02125	*Copeland Place, Rox., Private way, from 69 Copeland Street to southeasterly.	12	4	7	10	02119
<b>Conry Crescent</b> , W.R., Public way, from 305 Pond Street to 14 Rockwood Street.	19	2	6	2	02130	<b>Copeland Street,</b> Rox., Public way, from 75 Moreland Street to 260 Warren Street at Waverly Street.					
<b>Constance Road,</b> W.R., from 107 Baker Street to 124 Spring Street. Public way, from 107 Baker Street to						Odd Even	12 12	4 1	7 7	10 10	02119 02119
approximately 466 feet northeasterly. *Private way, from the end of the public way to 124 Spring Street.	20	16	6	6	02132	<b>Copenger Street,</b> Rox., Public way, from 27 Parker Hill Avenue to approximately 195 feet southwesterly.	10	8	8	10	02120
Constitution Plaza, Chsn., at 75 Constitution Road opposite Joiner Street.	2	1	1	1	02129	<b>Copley Square,</b> B.P., at the junction of Boylston Street, Dartmouth Street, Huntington Avenue, St. James Avenue and					
<b>Constitution Road,</b> Chsn., Public way, from Chelsea Street to Warren Avenue (under the North Washington Street Bridge).	2	1	1	1	02129	Trinity Place. Copley Street, Rox., W.R., Public way, from opposite 158 School Street to	4	2	2	1	02116
<b>Constitution Road,</b> Dor., Public way, from 47 Faunce Road to approximately 142 feet	2	1	1	1	0212)	approximately 138 feet northeast of Atherton Street. Coppens Square, Dor.	11	4	6	2	02119
southeast of 19 Dania Street. Odd Even	18 18	4 1	4 4	7 7	02126 02126	Note; see Reverend Francis X. Coppens Square.					
<b>Constitution Wharf</b> , B.P., Private way, from 409 Commercial Street to northeasterly.	3	2	1	1	02109	*Coppersmith Way, E.B., Private way, from 71 Border Street to 62 Liverpool Street.	1	4	1	9	02128
Convent Path, E.B., Public way, from 51 Breed Street to 136 Gladstone Street.		13	1	9	02109	<b>Copp's Hill Terrace</b> , B.P., Public way, from 93 Charter Street to 536 Commercial Street.	3	2	1	1	02113
							5	-	•		52115

Avenue.321102113Coral Place, Chsn., Private way, from 92 Pearl Street to northwesterly.251102129Corbet Street, Dor., Public way, from 926 Morton Street to 308 Norfolk Street.251102129Corcilius Way, W.R. Note; see Teddy Corcilius Way.17104702124Coronado Road, H.P., Public way, from 51 Bowdoin Street to opposite 378 Geneva Avenue.155Corcoran Drive, H.P., Public way, from 29 New Bedford Street to approximately 235702124Cortes Street, B.P., Public way, from 145	1 1 6 2 4 3 5 8 2 1 3 3 3 3 2 5	02108 02130 02124 02126 02116 02122 02122
Coral Place, Chsn., Private way, from 92 Pearl Street to northwesterly.25102129Cornwall Street, W.R., Public way, from 364 Amory Street to 3251 Washington Street.Corbet Street, Dor., Public way, from 926 Morton Street to 308 Norfolk Street.17104702124Corcilius Way, W.R. Note; see Teddy Corcilius Way.17104702124Coronad Street, Dor., Public way, from 51 Bowdoin Street to opposite 378 Geneva Avenue.155Corcoran Drive, H.P., Public way, from 29 New Bedford Street to approximately 235 feet southwesterly.18165802136Cordis Street, Chsn., Public way, from 3418165802136Corwin Street, Dor., Public way, from 17	4 3 5 8 2 1 3 3 3 3	02124 02126 02116 02122
Corbet Street, Dor., Public way, from 926 Morton Street to 308 Norfolk Street.17104702124Corcilius Way, W.R. Note; see Teddy Corcilius Way.17104702124Corcoran Drive, H.P., Public way, from 29 New Bedford Street to approximately 235 feet southwesterly.18165802136Cordis Street, Chsn., Public way, from 3418165802136	5 8 2 1 3 3 3 3	02124 02126 02116 02122
Corcilius Way, W.R. Note; see Teddy Corcilius Way.Corconan Drive, H.P., Public way, from 29 New Bedford Street to approximately 235 feet southwesterly.Corconan Drive, H.P., Public way, from 29 18 16 5 8 02136Corconando Road, H.P., Public way, from 24 Belnel Road to 9 Osceola Street.18 5 18 5 18 5 10 10 10 10 10 10 10 10 10 10 10 10 10	5 8 2 1 3 3 3 3	02126 02116 02122
Corcoran Drive, H.P., Public way, from 29 New Bedford Street to approximately 235 feet southwesterly.Cortes Street, B.P., Public way, from 145 Arlington Street to 119 Berkeley Street.51Cordis Street, Chsn., Public way, from 3418165802136Cortes Street, Dor., Public way, from 145 Arlington Street, Dor., Public way, from 17	2 1 3 3 3 3	02116 02122
Cordis Street, Chsn., Public way, from 34 Corwin Street, Dor., Public way, from 17	3 3	
	3 3	
	2 5	
Corey Road, Bri., Public way, from near Crowley-Rogers Way to Crowley-Rogers		02227
63 - 155, 64 - 15821129402146157 - 211, 160 - 21221109402146215 - 293, 216 - 2942189402146		
Medioid Street between Decatur Street and	7 10	02125
	5 10	02136
Newton Boundary Line.	6 6	02132
1 - 201, 18 - 152       20       18       6       6       02132       Cottage Street, E.B., Public way, from 118         2 - 16       20       12       6       6       02132       Marginal Street to near 191 Porter Street.		
154 - 240 20 12 6 6 02132 1 - 81 1 1	1 9	02128
	1 9 1 9	02128 02128
Corey Terrace, W.R., Public way, from 136       *Cottage Street, S.B., Private way, from 190 Old Colony Avenue to 169 West Ninth         Southwesterly       20, 18, 6, 6, 02132	2 5	02127
Solutivesteriy. $20 \ 18 \ 0 \ 02152$	2 0	02127
	8 1	02114
Succi. 20 2 5 0 02151	5 6	02131
Corman Road, Dor., Public way, from 722 Cummins Highway to 32 Hallowell Street.18215702126*Cottrell Street, Dor., Private way, from 84 Mt. Vernon Street to the State Highway location.78	2 3	02125
*Cornauba Street, W.R., Private way, from 22 Brown Avenue to 23 Cornauba Street. 19 10 5 6 02131 Cotuit Street, W.R., Public way, from 416 Baker Street to Barnes Street between		
Cornauba Street Extension, W.R., Public way, from 9 Cornauba Street to 278 Poplar Street.Berwick Street and Durant Street.201719105602131Note: see Martin A. Coughlin Bypass	6 6	02132
Cornelia Street, Rox., Public way, from opposite 47 McGreevey Way to 43 Smith		
Street. 10 1 8 10 02120 Countryside Drive, Dor., Public way, from opposite 1082 Morton Street to	3 7	02126
Cornell Street, W.R., Public way, from 84 Colberg Avenue to 475 Poplar Street. 1 - 221, 2 - 220Court Square, B.P., Public way, from opposite 17 Court Street around the Old City Hall Annex Building to 40 Court36	1 •	02100
222 - 358, 229 - 319 20 9 5 6 02131 Sueer. 5 0	1 1	02108
321 - 389, 360 - 400       20       8       5       6       02131       Court Street, B.P., Public way, from 2         395 - 401       20       2       5       6       02131       Tremont Street to 201 Washington Street.       3       6	1 1	02108

Street	Wd	Prec	Dist	PW	D Zip	Street	Wd	Prec	Dist	PWD	Zip
<b>Courthouse Way,</b> S.B., Public way, from Liberty Drive to 12 Northern Avenue.	6	1	2	5	02210	40 - 88, 41 - 77 81 - 165, 90 - 166	12 12	9 8	7 7	10 10	02120 02121
<b>Courtland Road,</b> Dor., Public way, from 544 Harvard Street to 619 Morton Street.						Creek Square, B.P., Public way, from 54 Blackstone Street to 10 Marshall Street.	3	6	1	1	02108
1 - 35 2 - 30	14 14	11 14	4 4	7 7	02126 02126	Crehore Road, W.R., Public way, from opposite 106 Leland Road to 260 West					
<b>Courtney Road,</b> W.R., from 90 Parklawn Road to southwest of 176 Russett Road. Public way, from 90 Parklawn Road to 176						Roxbury Parkway. Creighton Street, Rox., Public way, from	20	6	6	6	02167
Russett Road at the Boston and Brookline Boundary Line. *Private way, from 176 Russett Road to						367 Centre Street to 66 Day Street. 1 - 39, 2 - 20 24 - 60	10 10	9 8	6 8	2 2	02130 02130
southwesterly.	20	19	6	6	02132	41 - 61	10	6	6	2	02130
<b>Coventry Street,</b> Rox., Public way, from 752 Columbus Avenue to 1031 Tremont Street.	9	4	7	10	02120	<b>Crescent Avenue,</b> Dor., Public way, from 938 Dorchester Avenue to 202 Sydney Street.	13	7	3	3	02125
<b>Covington Street,</b> S.B., Public way, from 1326 Columbia Road to 53 Thomas Park.						<b>Crescent Court,</b> B.P., Private way, from 274 Friend Street to southwesterly.	3	6	1	1	02114
Odd Even	7 7	3 4	2 2	5 5	02127 02127	*Crescent Street, Chsn., Private way, from					
<b>Cowan Avenue,</b> W.R., Private way, from Amoret Road to High View Avenue.	20	3	6	6	02132	near 56 Roland Street to the Boston and Somerville Boundary Line (at the rear of 135 Cambridge Street).	2	7	1	1	02129
<b>Cowing Street,</b> W.R., from 156 La Grange Street to 4797 Washington Street. Public way, from 4797 Washington Street to						<b>Crest Street,</b> W.R., Public way, from 20 Kirk Street to approximately 208 feet southwest of 26 Whittemore Street.	20	12	6	6	02132
<ul> <li>1 Franclaire Drive.</li> <li>* Private way, from 1 Franclaire Drive to 156 La Grange Street.</li> </ul>	20	10	6	6	02132	Cresthill Road, Bri., Public way, from 190 Parsons Street to opposite 205 Parsons Street.	20	12	9	4	02132
<b>Cowper Street,</b> E.B., Public way, from near 116 Moore Street to approximately 200 feet northeast of 178 Wordsworth Street.						Creston Park, Rox., Public way, from opposite 11 Creston Street to					
93 - 135, 94 - 136 137 - 185, 138 - 186	1 1	11 12	1 1	9 9	02128 02128	approximately 144 feet northeasterly. Creston Street, Dor., Rox., Public way,	14	1	4	3	02121
*Crab Alley, B.P., Private way, from 22 Batterymarch Street at 4 Liberty Square to						from 342 Blue Hill Avenue to 5 Normandy Street.	14	1	4	3	02121
53 Broad Street.	3	6	1	1	02109	*Crestview Road, W.R., Private way, from 60 Augustus Avenue to approximately 245					
*Craft Place, W.R., Private way, from 47 Wenham Street to southeasterly.	19	7	6	10	02130	feet southeasterly.	18	9	5	6	02131
*Craftsman Street, Bri., Private way, from 229 Brighton Avenue to 460 Cambridge Street.	21	4	9	4	02134	<b>Crestway Road,</b> E.B., Public way, from 113 Faywood Avenue to 150 Waldemar Avenue.	1	14	1	9	02128
*Craftson Way, Rox., Private way, from 70			-			Crestwood Park, Rox., Public way, from					
Jamaicaway to 75 South Huntington Avenue.	10	8	8	10	02130	opposite 135 Townsend Street to opposite 171 Townsend Street.	12	2	7	10	02121
<b>Cragmere Terrace,</b> Dor., Public way, from 89 Gladeside Avenue to 40 Ridgeview	18	4	4	7	02126	Cricket Lane, W.R., Public way, from 2 Ledgewood Road to 3 Ledgewood Road.	20	20	6	6	02132
Avenue. Crandall Street, W.R., Public way, from	10	4	4	7	02120	Crispus Attucks Place, Rox., Public way, from opposite 2613 Washington Street near					
opposite 15 Augustus Avenue to opposite 29 Hillview Avenue.	18	9	5	6	02131	Juniper Terrace to opposite 2665 Washington.	9	5	7	10	02119
<b>Crane Street,</b> H.P., Public way, from opposite 86 Bradlee Street to approximately 280 feet northeasterly.	18	8	5	8	02136	<b>Crockers Lane,</b> W.R., Public way, from 9 Shaw Street to opposite 191 St. Theresa Avenue.	20	10	6	6	02132
Cranmore Road, H.P., Public way, from 127 Needham Road to 1080 Truman Parkway.	18	17	5	8	02136	<b>Crockett Avenue,</b> Dor., Public way, from 565 Gallivan Boulevard to 51 Hill Top Street.	16	12	3	7	02124
Cranston Street, W.R., Public way, from 5 Sheridan Street to 53 Sheridan Street.	19	1	6	6	02130	<b>Croftland Avenue,</b> Dor., Public way, from 48 Alicia Road to 892 Washington Street.	17	4	3	7	02124
<b>Crawford Street,</b> Rox., Public way, from opposite 273 Walnut Avenue at Holworthy Street to 621 Warren Street. 1 - 39, 2 - 38	12	2	7	10	02121	<b>Cromwell Road,</b> H.P., from 463 Huntington Avenue to 17 Park Street. Public way, from 463 Huntington Avenue to approximately 260 feet northwesterly.					

Street	Wd	Prec	Dist	PWI	) Zip	Street	Wd	Prec	Dist	PWD	Zip
Private way, from the end of the public way to 674 Metropolitan Avenue and after an interval, from 22 Laval Street to 17 Park Street.						<b>Culbert Street,</b> Dor., Public way, from near 11 Woodhaven Street to approximately 369 feet northwesterly.	18	3	5	7	02126
1 - 35, 2 - 34 36 - 68, 37 - 69	18 18	14 15	5 5	8 8	02136 02136	<b>Cumberland Street</b> , B.P., Public way, from 192 Huntington Avenue to approximately 266 feet southeast of 136 St. Botolph Street					
*Crosby Square, W.R., Private way, from 64 Everett Street to the M.B.T.A. Railroad.	19	6	6	2	02130	at the M.B.T.A. Railroad. Cummings Road, Bri., Public way, from	4	5	7	1	02115
*Cross Road, W.R., Private way, from between 12 and 28 Bungalow Road to 65 Overland Road.	20	15	6	6	02132	1670 Commonwealth Avenue to 64 Corey Road.	21	12	9	4	02146
Cross Street, B.P., Public way, from 117 Atlantic Avenue to 45 North Washington	20	10	0	Ū	02102	*Cummings Street, Rox., Private way, from 160 Southampton Street to opposite 70 South Bay Avenue.	8	2	2	10	02215
Street at Cooper Street.	2	2	1	1	02112	Cummins Highway, Dor., W.R., Public					
1 - 119, 28 - 116 2 - 24	3 3	3 4	1 1	1 1	02113 02113	way, from opposite 530 River Street at					
2 - 24 120 - 156, 123 - 151	3	4	1	1	02113	Mattapan Square to 4228 Washington Street.					
<b>Cross Street,</b> Chsn., Public way, from 20 Bartlett Street to 41 High Street.	2	3	1	1	02129	1 - 257, 88 - 244 2 - 82	19 19	10 13	5 5	2/6 2/6	02131 02131
Cross Street U.D. Dublic way from 129						254 - 544	18	7	5	2/6	02131
<b>Cross Street,</b> H.P., Public way, from 128 Readville Street to approximately 150 feet						281 - 499	18	8 6	5 5	7/8	02131 02131
southeasterly.	18	20	5	8	02136	505 - 531 533 - 659	18 18	6 6	5 5	7/8 7/8	02131
souncasterry.	10	20	5	0	02150	548 - 870, 663 - 807	18	21	5	7/8	02120
Crossland Place, Bri., Private way, from 36						817 - 915, 876 - 934	18	4	4	7/8	02120
Winship Street to southeasterly.	22	3	9	4	02135		10	4	4	1/0	02120
<b>Crossman Street,</b> Dor., Public way, from 72 Babson Street to 243 West Selden Street.	18	2	4	7	02126	<b>Cumston Place,</b> B.P., Public way, from 7 Cumston Street to 460 Shawmut Avenue.	9	2	7	10	02118
Crosstown Avenue, Dedham, W.R., from	18	Ζ	4	/	02120	Cumston Street, B.P., Public way, from near 22 Rutland Street to opposite 78 West					
opposite 2598 Centre Street to 216 Stimson Street.						Concord Street.	9	2	7	10	02118
Public way, from 216 Stimson Street to the Boston and Dedham Boundary Line then after an interval, from 141 Salman Street to						<b>Cunard Street,</b> Rox., Public way, from 776 Columbus Avenue to 1053 Tremont Street.	9	4	7	10	02120
Vogel Street. *Private way, from the Boston and Dedham Boundary Line to 141 Salman Street and then after an interval, from Vogel Street to						<b>Cunard Way,</b> E.B., Public way, from opposite 27 Havre Street to London Street between Maverick Street and Sumner Street.	1	4	1	9	02128
opposite 2598 Centre Street. Crowell Street, Dor., Public way, from 97	20	15	6	6	02132	<b>Cunningham Street,</b> Dor., Public way, from 55 Hartford Street to 180 Howard Avenue.			_		
Evans Street to 278 Norfolk Street.	17	10	4	7	02124	1 - 21, 2 - 40 23 - 39	13 13	4 1	7 7	3 3	02125 02125
*Crowley-Rogers Way, S.B., Private way, from B Street between Gold Street and Silver Street opposite West Fourth Street to opposite 221 D Street.						<b>Curlew Street,</b> W.R., Public way, from 116 Maplewood Street to approximately 350 feet southwesterly.	20	10	6	6	02132
1 - 38	6	1	2 2	5	02127	*Curley Street, W.R., Private way, from					
40-70	6	2	2	5	02127	596 American Legion Highway to 89 Paine Street.	18	7	5	2	02131
<b>Crown Path</b> , Dor., Public way, from 75 Claybourne Street to 420 Washington Street.	17	1	4	3	02124	*Currier Street, Dor., Private way, from 65 Itasca Street to Kennebec Street at the New	18	3	5	7	02126
<b>Crown Street</b> , H.P., Public way, from 45 Birchcroft Road to Trelawney Street between and opposite Laurel Avenue and						Cavalry Cemetery. <b>Curtis Street,</b> E.B., Public way, from 516 Bennington Street to 9 Chaucer Street and	10	5	5	,	02120
Orchard Street. *Crown Point Drive, H.P., Private way, from Margaretta Drive to Margaretta	18	6	5	8	02126	after an interval, from the northwesterly side of the William F. McClellan Highway to near 570 Chelsea Street.	1	11	1	1	02128
Drive.	18	23	5	8	02136	Cushing Avenue, Dor., Public way, from opposite 572 Columbia Road to 45 Sawyer					
*Croydon Street, Dor., Private way, from 255 Itasca Street to near 110 Livermore Street.	18	21	5	7	02126	Avenue. 1 - 65, 2 - 56 58 - 110, 69 - 77	13 13	5 6	7 3	3 3	02125 02125
<b>Crystal Place,</b> Chsn., Private way, from 20 Mead Street to northwesterly.	2	6	1	1	02129	95 - 139, 114 - 140	13	9	3	3	02125
Cufflin Street, Bri., Public way, from 135		0		1		Cushman Road, Bri., from 38 Glencoe Street to southeast of 81 Dustin Street.					
Nonantum Street to 134 Tremont Street.	22	4	9	4	02135	Public way, from 38 Glencoe Street to 82 Dustin Street.					

Street	Wd	Prec	Dist	PW	D Zip	Street	Wd	Prec	Dist	PWD	Zip
*Private way, from 81 Dustin Street to southeasterly.	22	ŕ	0		02125	<b>Cutter Road,</b> W.R., Public way, from 333 Baker Street to 10 Dow Road.	20	5	6	6	02132
1 - 51, 2 - 68 Southeast of Dustin Street.	22 21	6 6	9 9	4 4	02135 02135	<b>Cygnet Street,</b> Bri., Public way, from 50 Antwerp Street to 49 Litchfield Street.	22	5	9	4	02135
Custer Street, W.R., Public way, from 186 Arborway to 61 South Street. 1 - 53 2 - 58	19 11	9 9	6 6	2 2	02130 02130	*Cypher Street, S.B., Private way, from E Street between Fargo Street and West First Street to the South Boston Haul Road.	6	1	2	5	02127
<b>Custom House Street,</b> B.P., Public way, from 64 Broad Street to near 31 India Street.	3	6	1	1	02110	*Cypress Road, Bri., Private way, from opposite 237 Market Street to approximately 205 feet southeasterly.	22	6	9	4	02135
*Cuthbert Road, W.R., Private way, from opposite 201 Bellevue Street to approximately 206 feet northeasterly.	20	14	6	6	02132	Cypress Street, W.R., Public way, from 130 Baker Street to 200 Spring Street. Cypress Terrace, W.R., Public way, from	20	16	6	6	02132
<b>Cutler Court,</b> S.B., Public way, from 657 East Fifth Street to approximately 125 feet southerly.	6	6	2	5	02127	18 Cypress Street to approximately 280 feet southerly.	20	16	6	6	02132



Street	Wd	Prec	Dist	PW	D Zip	Street	Wd	Prec	Dist	PWD	Zip
<b>D</b> Street, S.B., Public way, from 436 Dorchester Avenue to Northern Avenue and Seaport Boulevard. <b>Note;</b> the portion of D Street, from Congress						<b>Damrell Street,</b> S.B., Public way, from 436 Dorchester Avenue to opposite 232 Old Colony Avenue.	7	5	2	5	02127
Street to Summer Street, is under the care, control and custody of the M.P.A. 1 - 113, 2 - 94	7	5	2	5	02127	<b>Dana Avenue,</b> H.P., Public way, from Folsom Street and Jackson Street at the M.B.T.A. Railroad to the Boston and					
100 - 254, 119 - 197	6	5 2	2 2	5	02127 02127	Milton Boundary Line.					
199 - 309	6	3	$\frac{2}{2}$	5	02127	1 - 147, 2 - 148	18	18	5	8	02136
256 - 350, 317 - 349	6	1	$\frac{1}{2}$	5	02127	156 - 256, 157 - 255	18	17	5	8	02136
351 - 463, 352 - 464	6	1	2	5	02210	Dana Avenue Footway, H.P., Public way,					
<b>Dabney Street,</b> Rox., Public way, from Fountain Street to 36 Regent Street.	12	1	7	10	02119	from near and opposite 56 Dana Avenue to 22 Easton Avenue.	18	18	5	8	02136
<b>Dacia Street,</b> Rox., Public way, from 25 Brookford Street to 118 Quincy Street.	13	1	7	3	02125	*Dana Road, W.R., Private way, from 241 Cottage Road to opposite 20 Linden Road.	20	15	6	8	02132
<b>*Dacy Street,</b> H.P., Private way, from 1441 Hyde Park Avenue to the M.B.T.A.						<b>Danbury Road,</b> H.P., Public way, from 28 George Street to 280 Wood Avenue.	18	6	5	8	02126
Railroad. *Dade Street, Rox., Private way, from	18	18	5	3	02136	<b>*Danby Street,</b> S.B., Private way, from Butler Street to D Street.	6	1	2	5	02210
2131 Washington Street to 40 Williams Street.	9	4	7	8	02119	<b>Dane Street,</b> W.R., Public way, from 32 Eliot Street to 35 Orchard Street.	19	8	6	2	02130
<b>Dakota Street,</b> Dor., Public way, from 427 Geneva Avenue to 378 Washington Street. 1 - 25, 2 - 18	17	1	4	3	02124	<b>Danforth Street,</b> Rox., W.R., Public way, from 76 Boylston Street to 99 Wyman	19	4	6	2	02130
20 - 150	15	5	4	3	02124	Street.	19	4	6	2	02150
<ul><li>39 - 149</li><li>*Dakota Terrace, Dor., Private way, from</li></ul>	17	2	4	3	02124	<b>Dania Street,</b> Dor., Public way, from 55 Cookson Terrace to 55 Faunce Road.	10	4	4	7	02126
101 Dakota Street to southeasterly.	17	2	4	3	02124	2 - 14 15 - 51, 16 - 36	18 18	4 1	4 4	7 7	02126 02126
<b>Dale Street</b> , H.P., W.R., Public way, from 427 Metropolitan Avenue to opposite 479 Poplar Street.						<b>Dania Terrace,</b> Dor., Public way, from 39 Dania Street to approximately 110 feet northwesterly.	18	1	4	7	02126
Odd	18	22	5	8	02131	Daniel Court, H.P., Public way, from					
Even	18	9	5	8	02131	opposite 15 Dietz Road to approximately					
<b>Dale Street,</b> Rox., Public way, from 301 Warren Street to opposite 2693 Washington Street.						180 feet southeasterly. <b>Daniel Webster Square,</b> B.P., at the	18	19	5	8	02136
1 - 9	12	1	7	10	02119	junction of High Street and Summer Street.	3	6/8	1	2	02110
2 - 48	12	5	7	10	02119	Danny Road, H.P., from 127 Readville					
17 - 101, 50 - 74	12	3	7	10	02119	Street to 50 Sanford Street.					
111 - 139	9	5	7	10	02119	Public way, from 7 Reynold Road to					
<b>Dalin Place,</b> Rox., Public way, from	11	2	7	10	02119	opposite 36 Vallaro Road. *Private way, from 127 Readville Street to opposite 7 Reynold Road and after an					
opposite 13 Julian Street to approximately 190 feet northwesterly.	13	1	7	3	02125	interval, from 36 Vallaro Road to 50 Sanford Street.	18	20	5	8	02136
<b>Dalkeith Street,</b> Dor., Public way, from 153 Howard Avenue to approximately 90 feet northwest of Balfour Street.	13	1	7	3	02125	Danube Street, Dor., Public way, from opposite 38 Brookford Street to 38 Dewey					
Dalrymple Street, W.R., Public way, from						Street.	13	1	7	3	02125
166 Boylston Street to 17 Egleston Street. <b>Dalton Street,</b> Rox., Public way, from	11	4	6	2	02130	<b>Danville Street,</b> W.R., Public way, from 140 Bellevue Street to 53 Wren Street.	20	14	6	6	02132
opposite 941 Boylston Street to near 60 Clearway Street.						<b>Darling Street,</b> Rox., from opposite 41 Calumet Street at Pequot Street to opposite					
1 - 31	4	5	7	1	02115	125 Parker Hill Avenue. Public way, from opposite 41 Calumet Street					
2 - 80 33 - 79	4 4	6 2	8 2	1 1	02115 02199	at Pequot Street to 141 Hillside Street. *Private way, from 144 Hillside Street to					
<b>Daly Street,</b> Dor., Public way, from 89 King Street to 38 Rosselerin Road.		_	-	_	00105	opposite 125 Parker Hill Avenue. 1 - 41, 2 - 40	10	3	8	10	02120
1 - 15, 2 - 16 17 - 53, 20 - 52	16 16	5 7	3 3	7 7	02122 02122	46 - 80 51 - 79	10 10	5 4	8 8	10 10	02120 02120
	10	/	3	/	02122		10	4	0	10	02120
<b>Damon Place,</b> H.P., Public way, from opposite 35 Readville Street to approximately 81 feet northeasterly.	18	19	5	8	02136	<b>Darlington Street,</b> Dor., Public way, from opposite 100 Norfolk Street to opposite 91 Southern Avenue.	17	5	4	7	02124
						I					

Street	Wd	Prec	Dist	PWI	) Zip	Street	Wd	Prec	Dist	PWD	Zip
<b>Dartmouth Place,</b> B.P., Public way, from 65 Dartmouth Street to approximately 473 feet northeasterly.	4	1	2	1	02116	<b>Day Street,</b> Rox., Public way, from 397 Centre Street to 148 Minden Street. 34 - 66	10	6	6	10	02130
<b>Dartmouth Street,</b> B.P., Public way, from James J. Storrow Memorial Drive at Back Street to 607 Tremont Street.						49 - 89, 68 - 96 97 - 137, 98 - 138 <b>Dayton Street,</b> Dor., Public way, from 23	10 10	8 9	8 6	10 10	02130 02130
<b>Note;</b> the portion of Dartmouth Street, from 234 Beacon Street to James J. Storrow Memorial Drive at Back Street, is under the care, control and custody of the DCR						Nixon Street to approximately 222 feet southwesterly at the M.B.T.A. Railroad at Clementine Park. <b>Deacon Street,</b> B.P., Public way, from 76	17	6	4	7	02124
D.C.R. 1 - 97, 2 - 90 96 - 240, 103 - 249 260 - 330, 261 - 321	4 4 5	1 2 7	2 2 8	1 1 1	02116 02116 02116	West Concord Street to 15 Worcester Street.	9	2	7	1	02118
<b>Davenport Street,</b> Rox., Public way, from 702 Columbus Avenue to 971 Tremont Street.	9	4	7	10	02120	<b>Deaconess Road,</b> Rox., Public way, from opposite 454 Brookline Avenue to Pilgrim Road between Francis Street and Joslin Place.	4	10	8	10	02215
<b>Davern Avenue,</b> Dor., Public way, from 530 Columbia Road to 28 Virginia Street.	13	5	7	3	02125	<b>Deady's Lane,</b> S.B., Private way, from 397 K Street to westerly.	7	1	2	5	02127
<b>David Road,</b> W.R., Public way, from Mossbank Footway at the rear of 55 Louder's Lane to 186 Moss Hill Road.	19	2	6	2	02130	<b>Dean Street,</b> Dor., Public way, from 47 Howard Avenue to 28 Judson Street. 1 - 17	13	2	7	3	02125
<b>David G. Mugar Way,</b> B.P., from near 96 Beacon Street to 165 Mt. Vernon Street. <b>Note;</b> this is a park road, under the care,						2 - 40, 21 - 41 *Dean Way, S.B., Private way, from 924 East Fourth Street to northerly.	13 6	1 9	7 2	3 5	02125 02127
control and custody of the D.C.R. Note; David G. Mugar Way is a portion of Embankment Road.	5	3/5	8	1	02108	<b>Dearborn Square,</b> Rox., at the junction of Albany Street, Dearborn Street and Mall Street.	8	4	2	10	02127
<b>David Ortiz Drive,</b> B.P., Public way, from 65 Brookline Avenue to Maitland Street and Overland Street.	21	1	8	1	02215	<b>Dearborn Street,</b> Rox., Public way, from 256 Dudley Street to between 99 and 125 Eustis Street.					
<b>Davidson Avenue,</b> Dor., Public way, from 57 Richfield Street to approximately 160 feet southwesterly.	15	2	4	3	02125	Odd Even	8 8	4 3	7 7	10 10	02119 02119
<b>Davis Court,</b> E.B., Private way, from 207 London Street to southeasterly.	1	6	1	9	02128	<ul><li>Deblois Street, B.P., Public way, from Deacon Street to 480 Shawmut Avenue.</li><li>Decatur Street, Chsn., Public way, from</li></ul>	9	2	7	1	02118
<ul><li>Davis Street, Dor.</li><li>Note; see Hallet-Davis Street.</li><li>Davison Street, H.P., Public way, from 32</li></ul>						Medford Street between Chelsea Street and Corey Street to Vine Street between Chelsea Street and Hunter Street.	2	2	1	1	02129
Arlington Street, n.F., Fublic way, from 52 Arlington Street to 54 Fairmount Avenue. 1 - 77, 2 - 78 84 - 110	18 18	13 15	5 5	8 8	02136 02136	<b>Decatur Street,</b> E.B., Public way, from between 75 and 139 Border Street to opposite 79 Meridian Street near 90 Havre				0	
<b>Davitt Street,</b> Dor., Public way, from 339 Savin Hill Avenue to approximately 247 feet northeasterly.	13	10	3	3	02125	Street. Deckard Street, Rox., Public way, from 112 Humboldt Avenue to 471 Warren Street.	1 12	4 2	1 7	9 10	02128 02121
<b>Dawes Street,</b> Dor., Public way, from 211 East Cottage Street to 31 Willis Street.	7	9	2	3	02125	<b>Dedham Parkway,</b> H.P., from the junction of Enneking Parkway and Turtle Pond Parkway to the Boston and Dedham					
*Dawes Terrace, Dor., Private way, from 7 Dawes Street to approximately 120 feet northwesterly.	7	9	2	3	02125	Boundary Line. <b>Note;</b> this is a park road, under the care, control and custody of the D.C.R.	18	19	5	8	02136
<b>Dawson Street,</b> Dor., Public way, from 48 Mallet Street to 92 Monsignor Patrick J. Lydon Way.	16	6	3	7	02124	<b>Dedham Street,</b> H.P., Public way, from 250 Reservation Road to approximately 1,320 feet southwesterly.	18	19	5	8	02136
<b>Day Boulevard,</b> Dor., S.B. <b>Note;</b> see William J. Day Boulevard.						Deer Island, Boston Harbor.	1				
<b>Day Square,</b> E.B., at the junction of Bennington Street, Chelsea Street and Prescott Street.	1	10	1	9	02128	<b>Deer Street,</b> Dor., Public way, from opposite 14 Roach Street to 17 Savin Hill Avenue.	15	4	3	3	02125
	-		-	-	=	<b>Deerfield Street,</b> B.P., Public way, from 541 Commonwealth Avenue to James J. Storrow Memorial Drive at Back Street.	5	10	8	1	02215

Street	Wd	Prec	Dist	PWI	D Zip	Street	Wd	Prec	Dist	PWD	Zip
<b>Deering Road,</b> Dor., W.R., Public way, from 1195 Blue Hill Avenue to West Main Street.						<b>Dennis Street,</b> Rox., Public way, from 457 Dudley Street to 25 Woodville Street. 1 - 13, 2 - 56	8	5	7	3	02119
1 - 119, 2 - 90	14	14	4	7	02126	15 - 67	8	7	7	3	02119
96 - 116 <b>Deforest Street,</b> H.P., W.R., Public way, from 566 Poplar Street to 295 West Street.	14 18	8 22	4	7	02126 02136	<b>Dennison Street,</b> Rox., Public way, from 277 Walnut Avenue to approximately 353 feet northwest of Haley Street.	11	3	7	10	02119
<b>Degautier Way</b> , Rox., Public way, from	10		5	0	02150	Denny Street, Dor., Public way, from 173					
Eustis Street between Bethune Way and 1010 Harrison Avenue to near and opposite 69 Zeigler Street.	8	4	7	10	02119	Savin Hill Avenue to 44 Springdale Street at the McConnell Park.	13	10	3	3	02125
*Delano Court, W.R., Private way, from 5 Delano Park to northwesterly.	18	9	5	6	02131	Dent Street, W.R., Public way, from 458 La Grange Street to 290 Vermont Street. 1 - 109, 2 - 192	20	13	6	6	02132
<b>Delano Park</b> , W.R., Public way, from 285 Poplar Street to between 74 and 90 Whitford Street.	18	9	5	6	02131	113 - 181 183 - 189 <b>Denton Terrace,</b> W.R., Public way, from	20 20	12 17	6 6	6 6	02132 02132
*Delano Street, Dor., Private way, from 26	10	,	5	0	02151	219 Kittredge Street to 4420 Washington Street.	18	10	5	6	02131
Levant Street to approximately 130 feet northwesterly.	15	2	4	3	02122	*Denvir Street, Dor., Private way, from 20 Edwin Street to northeast of 32 Shepton	18	10	5	0	02131
<b>*Delany Circle,</b> Bri., Private way, from 12 Mt. Vernon Street to approximately 170	22	9	0	4	02125	Street. Derne Street, B.P., Public way, from near	18	6	3	7	02124
feet southwesterly. *Delaware Place, Bri., Private way, from	22	9	9	4	02135	45B Bowdoin Street to opposite 57 Hancock Street.	2	ſ	1	1	02114
between 8 and 22 Arlington Street to southwesterly.	22	12	9	4	02135	2 - 32 At the State House.	3 5	6 3	1 8	1 1	02114 02114
<b>Deldorf Street,</b> W.R., Private way, from 1 Fensmere Road to 130 Westmoor Road.	20	3	6	6	02132	<b>DeRoma Road,</b> W.R., Public way, from near 185 St. Theresa Avenue to approximately 330 feet southwesterly.	20	5	6	6	02132
<b>Delford Street,</b> W.R., Public way, from between 37 and 51 Archdale Road to approximately 275 feet southwesterly.	19	11	5	2	02131	<b>Derry Road,</b> H.P., Public way, from 91 Safford Street to 150 Westminster Street.	18	8	5	8	02132
<b>Delhi Street,</b> Dor., Public way, from near and opposite 9 Crossman Street to approximately 405 feet northeast of						<b>Design Center Place,</b> S.B., Private way, from Black Falcon Avenue to Dry Dock Avenue.	6	1	2	5	02210
Wooddale Avenue.	18	2	4	7	02126	<b>Desmond Road,</b> Dor., Public way, from 212	0	1	-	5	02210
<b>Dell Avenue,</b> H.P., Public way, from 82 Central Avenue to 1128 Hyde Park Avenue.	18	13	5	8	02136	River Street to 18 Riverdale Road. <b>De Soto Road,</b> W.R., Public way, from 5120	18	1	4	7	02126
<b>*Dell Terrace,</b> H.P., Private way, from 71 Central Avenue to southeasterly.	18	13	5	8	02136	Washington Street to opposite 11 Willers Street.	20	3	6	6	02132
<b>Delle Avenue,</b> Rox., Public way, from 739 Parker Street to approximately 72 feet northwest of 17 Carmel Street.	10	2	8	10	02120	<b>DeStefano Road,</b> W.R., Public way, from 474 Hyde Park Avenue to approximately 480 feet southeasterly.	18	7	5	2	02131
<b>Dellmore Road,</b> W.R., Public way, from 327 Hyde Park Avenue to approximately						<b>Devens Street,</b> Chsn., Public way, from 100 Main Street to 67 Rutherford Avenue.	2	1	1	1	02129
211 feet northwesterly at the M.B.T.A. Railroad.	19	12	6	2	02130	<b>Dever Street,</b> Dor., Public way, from 180 Bowdoin Street to approximately 219 feet northwesterly.	15	2	4	3	02122
<b>Delmont Street,</b> Dor., Public way, from 698 Adams Street to 64 Charlemont Street.	16	9	3	7	02122	Devine Way, S.B.	15	2	-	5	02122
*Delnore Place, Dor., Private way, from 55 Fremont Street to approximately 208 feet southwesterly.	18	1	4	7	02126	Note; see General William H. Devine Way. Devon Street, Dor., Rox., from 578 Warren Street to the M.B.T.A. Railroad.					
*Delore Circle, W.R., Private way, from opposite 21 Seymour Street to approximately 152 feet northeasterly.	19	10	5	6	02131	Public way, from 578 Warren Street to 67 Vaughan Avenue. Private way, from 67 Vaughan Avenue to the M.B.T.A. Railroad.					
<b>Delos Street,</b> W.R., Private way, from near 59 Grove Street to southwesterly.	20	15	6	6	02132	1 - 21, 2 - 22 25 - 177, 26 - 178	12 14	2 1	7 4	3 3	02121 02121
<b>Denby Road,</b> Bri., Public way, from 433 Cambridge Street to opposite 40 Rugg Road.	22	2	9	4	02134	<b>Devonshire Place,</b> B.P., Private way, from opposite 56 Devonshire Street to 228 Washington Street.	3	6	1	1	02109

Street	Wd I	Prec	Dist	PWI	D Zip	Street	Wd	Prec	Dist ]	PWD	Zip
<b>Devonshire Street,</b> B.P., Public way, from 31 State Street to 84 Summer Street. 1 - 135	3	6	1	1	02109	<b>Ditson Street,</b> Dor., Public way, from 31 Charles Street to 207 Westville Street.	15	8	3	3	02122
<ul><li>136 - 297</li><li>Dewar Street, Dor., Public way, from 1188 Dorchester Avenue to approximately 380</li></ul>	3	6	1	1	02110	Dix Street, Dor., Public way, from 377 Adams Street to 1616 Dorchester Avenue. Odd Even	16 16	5 4	3 3	7 7	02122 02122
feet southeast of 130 Auckland Street.	15	6	3	3	02125	Dixfield Street, S.B., Public way, from 36	10	4	5	/	02122
<b>Dewey Square,</b> B.P. <b>Note;</b> see Admiral George Dewey Square.						Covington Street to opposite 89 Old Harbor Street.	7	4	2	5	02127
<b>Dewey Street,</b> Dor., Rox., Public way, from 218 Blue Hill Avenue to 103 Howard Avenue.	13	1	7	3	02125	<b>Dixwell Street,</b> W.R., Public way, from 1991 Columbus Avenue to 69 School Street.	7	5	6	2	02119
<b>*Dewey Terrace,</b> Rox., Private way, from 10 Dewey Street to northeasterly.	13	1	7	3	02125	<b>Dock Square,</b> B.P., at the junction of Congress Street, Faneuil Hall Square and		-		_	00100
<b>Dewitt Drive,</b> Rox., Public way, from opposite 712 Shawmut Avenue to opposite 808 Shawmut Avenue.	0		-	10	02120	Union Street. <b>Dodge Road,</b> H.P., Public way, from 33 Dietz Road to approximately 323 feet	3	6	1	1	02109
1 - 123, 2 - 126 125 -149, 128 - 150	9 9	4 5	7 7	10 10	02120 02120	southwest of 51 Joan Road. <b>Dolphin Way</b> , S.B., Private way, from Fid	18	19	5	8	02136
<b>De Wolf Street,</b> Dor., Public way, from 22 Downer Avenue to 200 Hancock Street.	13	6	3	3	02125	Kennedy Avenue to South Jetty. <b>Note;</b> this way, is not for public use.	6	1	2	5	02210
<b>Dexter Row</b> , Chsn., Public way, from 1 Church Court at Thompson Square to Green Street at 169 Main Street at Thompson Square.	2	3	1	1	02129	Don Street, Dor., Public way, from 170 Callender Street to 157 Woodrow Avenue. Odd Even	14 14	10 12	4 4	7 7	02124 02124
<b>Dexter Street,</b> Chsn., Public way, from 215 Alford Street to the Boston and Everett	2	7	1	1	02129	<b>Donald Road,</b> Dor., Public way, from 985 Blue Hill Avenue to 368 Harvard Street.	14	11	4	7	02124
Boundary Line. <b>Dexter Street,</b> S.B., Public way, from 559 Dorchester Avenue to opposite 7 Ellery Street.	2 7	6	2	5	02129	<b>Doncaster Street,</b> W.R., Public way, from opposite 25 Dale Street to 289 Metropolitan Avenue.	18	9	5	8	02131
<b>Dickens Street,</b> Dor., Public way, from 248 Adams Street to near 77 Clayton Street.	15	8	2	3	02127	<b>Donegal Square,</b> B.P., at the junction of 175 Endicott Street and 85 North Margin Street.	18	19	5	5	02113
<b>Dickinson Road,</b> Bri., Public way, from 492 Washington Street to approximately 471	22	10	0	4	00125	<b>Donna Terrace,</b> H.P., Private way, from 1406 River Street to southeasterly.		19	5	8	02136
feet southwesterly. <b>Dietz Court,</b> H.P., Public way, from 28 Dietz Road to approximately 170 feet	22	10	9	4	02135	<b>Donnybrook Road,</b> Bri., Public way, from 205 Faneuil Street to 53 Hobson Street. Odd	22	11	9	4	02135
southeasterly.	18	9	5	8	02136	Even	22	11 10	9 9	4	02135
<b>Dietz Road,</b> H.P., Public way, from 16 Alwin Street to 137 Leighton Road opposite Eastmont Road.	18	19	5	8	02136	*Donovan Road, Bri. Note; see Lieutenant Pamela Donovan Road.					
<b>Dighton Street,</b> Bri., Public way, from 29 Chestnut Hill Avenue and Eastburn Footway to 396 Washington Street.						<b>Donwood Terrace,</b> Dor., Public way, from 111 Gladeside Avenue to 62 Ridgeview Avenue.	18	4	4	7	02126
1 - 49, 32 - 50 2 - 30	22 22	9 3	9 9	4 4	02135 02135	Doone Avenue, Dor., from a point	10	·	•	,	02120
<b>Dimock Street,</b> Rox., Public way, from opposite 89 Amory Street to 2937 Washington Street.						approximately 130 feet northwest of 49 Lorna Road to approximately 86 feet southeast of 14 Glenhill Road. Public way, from 48 Lorna Road to					
1 - 65 2 - 86, 71 - 85	11 11	2 4	7 6	10 10	02119 02119	approximately 86 feet southeast of 14 Glenhill Road.					
<ul> <li>Dingley Place, B.P., from 19 Fayette Street to 33 Fayette Street.</li> <li>Public way, from 33 Fayette Street to approximately 90 feet northwesterly.</li> <li>*Private way, from the end of the public</li> </ul>						*Private way, from 49 Lorna Road to approximately 130 feet northwesterly.	18	1	4	7	02126
way to 19 Fayette Street.	5	1	2	1	02116						
*District Avenue, Dor., Private way, from Jan Karski Way to Lucy Street.	7	8	2	3	02125						
<b>*Ditmus Court,</b> B.P., Private way, from Kendall Street to Lenox Street.	9	3	7	1	02118						

Street	wa	rrec	Dist	r w	D Zib	Street
<b>Dorchester Avenue</b> , B.P., Dor., S.B., from Congress Street to the junction of Adams Street and Washington Street at Pierce Square.						<b>Douglas Street,</b> S.B., Public way, from 1430 Columbia Road to 455 East Eighth Street.
Public way, from Congress Street to Summer Street and after an interval, from						<b>Douglass Court,</b> B.P., Private way, from 147 Endicott Street to northeasterly.
the southerly side of the Fort Point Channel Bridge to the junction of Adams Street and Washington Street at Pierce Square. Private way, from Summer Street to the southerly side of the Fort Point Channel Bridge.						*Douglass Park, Rox., Private way, from Columbus Avenue between Camden Street and Davenport Street to Tremont Street between Camden Street and Davenport Street.
1 - 11 19 - 51	3 3	6 8	1 2	5 5	02205 02127	<b>Douglass Square,</b> Rox. <b>Note;</b> see Frederick Douglass Square.
55 - 263, 56 - 284 265 - 489, 304 - 508 510 - 622, 525 - 581	6 7 7	1 5 6	2 2	5 5 5 5	02127 02127 02127 02127	*Dove Court, Rox., Private way, from 5 Dove Street to southwesterly.
601 - 825, 648 - 674 626 - 636	7 7	8 7	2 2 2	5 5	02127 02127	<b>Dove Street,</b> Rox., Public way, from 252 Blue Hill Avenue to 32 Dacia Street.
827 - 907 894 - 974, 911 - 969 971 - 1051, 978 - 1032 1034 - 1100, 1053 - 1099 1103 - 1285	7 13 13 13 13	9 7 8 9 4	2 3 3 3 3	3 3 3 3 3	02125 02125 02125 02125 02125 02125	<b>Dow Road,</b> W.R., Public way, from a point approximately 65 feet southeast of 9 Cutter Road to approximately 750 feet northwesterly.
1106 - 1246 1246 - 1444 1289 - 1441 1443 - 1473, 1446 - 1474	15 15 15 15	6 6 9 8	3 3 3 3	3 3 3 3/7	02125 02125 02122 02122	<b>Downer Avenue,</b> Dor., Public way, from 129 Pleasant Street to 76 Sawyer Avenue. Odd Even
1476 - 1620, 1477 - 1605 1607 - 1698 1622 - 1700	15 16 16 16	1 3 4	3 3 3	7 7 7 7	02122 02122 02122 02122	*Downer Court, Dor., Private way, from 388 Bowdoin Street to northwesterly.
1700 - 1899 1702 - 1756	16 16	3 4	3 3	7 7	02124 02124	<b>Downer Square,</b> Dor., at the junction of Hancock Street and Pleasant Street.
1764 - 1892 1894 - 2012 1907 - 1959 1961 - 2123	16 16 17 17	6 8 11 4	3 3 4 3	7 7 7 7	02124 02124 02124 02124	<b>Downey Court,</b> Dor., Public way, from 95 Brook Avenue to approximately 175 feet southeasterly.
2014 - 2210 2131 - 2297, 2214 - 2286 <b>Dorchester Square,</b> Dor., at the junction of	16 17	11 13	3 3	7 7 7	02124 02124 02124	*Dr. Mary Moore Beatty Circle, Dor., Private way, from opposite 168 River Street to approximately 1,750 feet northwesterly.
Adams Street, Bowdoin Street, Church Street and Winter Street. <b>Note;</b> this is the Park Land, at these junctions.	15	4	3	3	02122	<ul> <li>Dr. Michael Gavin Way, S.B., Public way, from General Lawrence J. Logan Way near 391 Old Colony Avenue to Monsignor Dennis F. O'Callaghan Way.</li> </ul>
<b>Dorchester Street,</b> S.B., Public way, from near and opposite 426 East First Street to the junction of Boston Street, Dorchester						<b>Dracut Street</b> , Dor., Public way, from 16 Bruce Street to 1872 Dorchester Avenue.
Avenue, Preble Street and Southampton Street at Andrew Square. 1 - 117, 30 - 124 2 - 20 126 - 172, 133 - 169	6 6 7	4 5 4	3 3 2	5 5 5	02127 02127 02127	*Drake Place, E.B., Private way, from 98 Chelsea Street to Paris Place. Note; there is a branch to Drake Place, from 4 Drake Place to northeasterly.
171 - 351, 174 - 310 320 - 400, 363 - 405	7 7 7	4 5 6	2 2 2	5 5 5	02127 02127 02127	*Draper Road, H.P., Private way, from 302 Neponset Valley Parkway to Neponset
<b>Doris Street,</b> Dor., Public way, from 41 Auckland Street to 15 Treadway Road.	13	9	3	3	02125	River Reservation at the rear of 1233 Truman Parkway.
Dorr Street. Rox., Public way, from 68						Draper Street, Dor., Public way, from near

11 2 7 10

9

2 7 1 1

7

5 7

8 2 3

Dorr Street Highland S	/			5,		
Avenue.	meet	10	opposi	u 04	Lann	
Odd						
Even						

- **Dorrance Street**, Chsn., Public way, from 78 Arlington Avenue to near 635 Main Street at 1 Mystic Avenue.
- **Dorset Street,** Dor., Public way, from 160 Boston Street to between 785 and 813 Dorchester Avenue.

				<u></u>	
Street	Wd	Prec	Dist	PWD	Zip
<b>uglas Street,</b> S.B., Public way, from 430 Columbia Road to 455 East Eighth treet.	7	3	2	5	02127
<b>uglass Court,</b> B.P., Private way, from 47 Endicott Street to northeasterly.	3	4	1	1	02113
<b>Douglass Park</b> , Rox., Private way, from olumbus Avenue between Camden Street and Davenport Street to Tremont Street etween Camden Street and Davenport treet.	9	4	7	10	02118
uglass Square, Rox. ote; see Frederick Douglass Square.					
<b>Dove Court,</b> Rox., Private way, from 5 ove Street to southwesterly.	13	1	7	3	02125
<b>ve Street,</b> Rox., Public way, from 252 lue Hill Avenue to 32 Dacia Street.	13	1	7	3	02125
w Road, W.R., Public way, from a point pproximately 65 feet southeast of 9 Cutter oad to approximately 750 feet orthwesterly.	20	5	6	6	02132
wner Avenue, Dor., Public way, from 29 Pleasant Street to 76 Sawyer Avenue. Odd Even	13 13	9 6	3 3	3 3	02125 02125
<b>Downer Court,</b> Dor., Private way, from 88 Bowdoin Street to northwesterly.	15	4	3	3	02122
wner Square, Dor., at the junction of ancock Street and Pleasant Street.	13	4/6	3	3	02125
wney Court, Dor., Public way, from 95 rook Avenue to approximately 175 feet putheasterly.	13	2	7	3	02125
<b>Dr. Mary Moore Beatty Circle,</b> Dor., rivate way, from opposite 168 River treet to approximately 1,750 feet orthwesterly.	18	1	4	7	02126
Michael Gavin Way, S.B., Public way, om General Lawrence J. Logan Way near					

7 7

4 1 9

16 6 3 7

1

18 20 5 8

15 8 3 3

15 5 4 3

15 9 3 3

15 7 3 3

9 1 2 1

15 1 3 3

34 Arcadia Street to 261 Bowdoin Street.

Draper's Lane, B.P., Private way, from

Ivanhoe Street between 46 Upton Street

and 111 West Dedham Street to

Drayton Avenue, Dor., Public way, from 14

Bodwell Street to 268 Quincy Street.

1 - 15, 2 - 16

38 - 154, 77 - 155

20 - 36

21 - 73

southeasterly.

2 5

02127

02124

02128

02136

02122

02122

02122

02122

02118

02125

57

02119

02119

02129

02125

10

Street	Wd	Prec	Dist	PWI	) Zip	Street	Wd	Prec	Dist	PWD	Zip
<b>Dresden Street,</b> W.R., Public way, from 55 Boylston Street to 78 Spring Park Avenue.	19	4	6	2	02130	<b>Duke Street Footway,</b> Dor., Public way, from 37 Duke Street to approximately 100 feet northeasterly.	14	14	4	7	02126
<b>Dresser Street</b> , S.B., Public way, from 11 Dorchester Street to E Street between 307 West First Street and 314 West Second						<b>Dumas Street,</b> Dor., Public way, from 53 Mascot Street to 50 Willowwood Street.	14		4	, 7	02120
Street. Driftwood Road, W.R., Public way, from 20 Mossdale Road to 70 Mossdale Road.	6 19	4	2	5 2	02127 02130	<b>Dunbar Avenue,</b> Dor., Public way, from 711 Washington Street to opposite 38		0		_	
Driscoll Drive, Dor., Public way, from	19	2	0	2	02150	Wentworth Terrace. *Dunbarton Road, W.R., Private way,	17	8	4	7	02124
Nevada Street at and opposite 130 Gallivan Boulevard to 919 Washington Street.	17	4	3	7	02124	from 12 Cheriton Road to approximately 539 feet southeasterly.	20	3	6	6	02132
<b>Drohan Square,</b> Dor., at the junction of the two branches of Edison Green near Pond Street.	7	9	2	3	02125	<b>Dunboy Street,</b> Bri., Public way, from 183 Bigelow Street to 351 Faneuil Street.	22	7	9	4	02135
<b>Dromey Street,</b> Dor., from 36 Brookford Street to opposite 43 Judson Street.						*Duncan Place, Dor., Private way, from 15 Duncan Street to southwesterly.	15	6	3	3	02122
Public way, from 36 Brookford Street to opposite 43 Judson Street. *Private way, from opposite 19 Dromey						<b>Duncan Street,</b> Dor., Public way, from 9 Greenwich Street to 38 Leonard Street.	15	6	3	3	02122
Street (at the bend in Dromey Street) to southeasterly.	13	1	7	3	02125	*Duncan Terrace, Dor., Private way, from 31 Duncan Street to southwesterly.	15	6	3	3	02122
<b>Druid Street,</b> Dor., Public way, from 67 Gallivan Boulevard to 1110 Morton Street.	17	12	3	7	02126	<b>Duncklee Street,</b> Bri., Public way, from 69 Harriet Street to opposite 39 Madeline Street.					
<b>Drumlin Road,</b> E.B., Public way, from opposite 101 Beachview Road at 63 Montmorenci Avenue to 165 Orient						Odd Even	22 22	12 11	9 9	4 4	02135 02135
Avenue. Drummond Street, Dor., Public way, from	1	14	1	9	02128	<b>Dunford Street,</b> Rox., Public way, from 19 Cobden Street to Fenner Street.	11	3	7	10	02119
51 Glenway Street to 32 McLellan Street. Drury Road, H.P., Public way, from 45	14	6	4	3	02121	<b>Dungarven Road,</b> W.R., Public way, from 39 Kenton Road to 74 Williams Street.	11	7	6	2	02130
Sunnyside Street to approximately 197 feet northwesterly.	18	19	5	8	02136	<b>Dunkeld Street,</b> Dor., Public way, from 76 Fayston Street to 191 Quincy Street.	13	1	2	3	02121
<b>Dry Dock Avenue,</b> S.B., Private way, from Summer Street between and opposite Fargo Street and Pappas Way to approximately						<b>Dunlap Street,</b> Dor., Public way, from 527 Washington Street to 85 Whitfield Street.	17	3	4	7	02124
3,580 feet easterly. <b>Dubois Street,</b> Rox., Public way, from opposite 134 Hampden Street to Orchard	6	1	2	5	02210	<b>Dunmore Street,</b> Rox., Public way, from opposite 395 Dudley Street to 10 Magazine Street.	8	7	7	10	02119
Park Street. *Dudley Place, Rox., Private way, from 46	8	3	7	10	02119	<b>*Dunn Street,</b> Dor., Private way, from 116 Pleasant Street to southeasterly.	15	4	3	3	02125
Dudley Street to northeasterly.	9	5	7	10	02119	*Dunn's Terrace, Dor., Private way, from					
<b>Dudley Street,</b> Dor., Rox., Public way, from 2 Centre Street at John Eliot Square to Guild Row and after an interval, from 2385						36 Minot Street to southeasterly. *Dunning Way, W.R., Private way, from		10	3	7	02122
Washington Street to 594 Columbia Road. 1 - 109, 2 - 148 111 - 217	9 12	5 1	7 7	10 10	02119 02119	465 Arborway to southeasterly. <b>Dunreath Street,</b> Rox., Public way, from 3	11	8	6	2	02130
150 - 256, 219 - 253 255 - 305, 258 - 306	8 8	4 3	7 7	10 10	02119 02119	Aspen Street to 230 Warren Street. <b>Dunstable Street,</b> Chsn., Public way, from	12	1	7	10	02119
312 - 416, 317 - 409 413 - 551, 420 - 498	8 8 8	7 5	7 7 7	10 3 2	02119 02119 02110	280 Main Street to 300 Main Street. 1 - 47, 2 - 34	2	6	1	1	02129
500 - 516 522 - 552 554 - 688	8 8	6 5 5	7 7 7	3 3 3	02119 02119 02125	36 - 58, 49 - 59	2	1	1	1	02129
555 - 687 690 - 788	13 7	2 10	7 7	3 3	02125 02125	<b>Dunster Road,</b> W.R., Public way, from 811 Centre Street to 122 Pond Street.	19	8	6	2	02130
691 - 781 <b>Dudley Terrace,</b> Dor., Public way, from 728	13	5	7	3	02125	<b>Dunwell Street,</b> W.R., Public way, from 240 Baker Street to 11 Heldun Street.	20	5	6	6	02132
Dudley Street to approximately 134 feet northeasterly.	7	10	7	3	02125	<b>Durant Street,</b> W.R., Public way, from 428 Baker Street to Barnes Street.	20	17	6	6	02132
Duke Street, Dor., Public way, from 36 Ormond Street to 61 Wellington Hill Street. Odd Even	14 14	14 8	4 4	7 7	02126 02126	<b>Durham Street,</b> B.P., Public way, from 116 St. Botolph Street to approximately 266 feet southeasterly at the M.B.T.A. Railroad.	4	5	7	1	02115

Street	Wd	Prec	Dist	PW	D Zip	Street	Wd	Prec	Dist	PWD	Zip
<b>Durland Street</b> , Bri., Public way, from 30 Hardwick Street to approximately 200 feet northeasterly.	22	7	9	4	02135	<b>Duxbury Road,</b> Dor., Public way, from 224 River Street to Riverdale Road.	18	1	4	7	02126
<b>Durnell Avenue,</b> W.R., Public way, from 50	22	,	,	-	02133	<b>Dwight Street,</b> B.P., Public way, from 225 Shawmut Avenue to 520 Tremont Street.	3	7	2	1	02118
Walworth Street to 4379 Washington Street. 51 - 206, 61 - 145	20	2	5	6	02131	<b>Dwinell Street,</b> W.R., Public way, from 15 Addington Road to 266 Corey Street.	20	17	6	6	02132
153 - 213 <b>Dustin Street,</b> Bri., Public way, from 677	20	9	5	6	02131	<b>Dyer Avenue,</b> S.B., Private way from 324 Athens Street to 291 West Third Street.	6	3	2	5	02127
Cambridge Street to 116 North Beacon Street. Odd Even	21 22	6	9	4	02135 02135	<ul> <li>*Dyer Court, Dor., Private way, from 17 Capen Street to southwesterly.</li> <li>Dyer Street, Dor., Public way, from 28</li> </ul>	17	10	4	7	02124
<b>Duval Street,</b> Bri., Public way, from 62 Antwerp Street to opposite 56 Waverly Street and opposite 64 South Waverly Street.	22	5	9	4	02135	Capen Street, Dol., 1 John Way, 1011 20 Capen Street to 47 Evans Street. <b>Note;</b> there is a branch to Dyer Street, from 10 Dyer Street to Ufford Street (this is part of the Public way).	17	7	4	7	02124
Street.	22	5	9	4	02135						



Street	Wd	Prec	Dist	PWI	) Zip	Street	Wd	Prec	Dist	PWD	Zip
<b>E Street,</b> S.B., Public way, from Fargo Street to 190 Old Colony Avenue. 147 - 191, 152 - 192 193 - 221, 196 - 272 223 - 361, 280 - 372 363 - 449	7 6 6	5 2 3 4	2 2 2 2	5 5 5 5	02127 02127 02127 02127	*East Brookline Gardenz, B.P., Private way, from East Brookline Street between Harrison Avenue and Washington Street to northeasterly. Note; these gardenz, are under the care, control and custody of the B.H.A.	8	1	2	1	02118
380 - 448 450 - 582 451 - 575	6 6 6	1 1 4	2 2 2	5 5 5	02127 02210 02210	<b>East Brookline Street,</b> B.P., Public way, from 609 Albany Street to opposite 1525 Washington Street.	0	2	2	1	00110
<b>Eagle Square,</b> E.B., at the junction of Chelsea Street and East Eagle Street.	1	9	1	9	02128	Odd Even	8 8	2 1	2 2	1 1	02118 02118
<ul> <li>Eagle Street, W.R., from 82 Maplewood Street to southwest of Willet Street.</li> <li>Public way, from 82 Maplewood Street to Willet Street.</li> <li>*Private way, from Willet Street to southwesterly.</li> </ul>	20	10	6	6	02132	<ul> <li>Eastburn Footway, Bri., Public way, from 45 Dighton Street to 14 Eastburn Street.</li> <li>Eastburn Place, Bri., Private way, from 32 Eastburn Street to 41 Mt. Vernon Street.</li> <li>Note; there is a branch to Eastburn Place,</li> </ul>	22	9	9	4	02135
<b>Earhardt Road,</b> W.R., Private way, from 60 Clarendon Park to southeasterly.	18	9	5	6	02131	from 6 Eastburn Place to northeasterly. Eastburn Street, Bri., Public way, from 59	22	9	9	4	02135
*Earl Street, S.B., Private way, from opposite 163 Old Colony Avenue to 141						Mt. Vernon Street to 424 Washington Street.	22	9	9	4	02135
West Ninth Street. Earnshaw Street, W.R., Public way, from	7	5	2	5	02127	<b>Eastburn Terrace,</b> Bri., Private way, from 24 Eastburn Street to southeasterly.	22	9	9	4	02135
32 Miami Avenue to approximately 187 feet southeasterly.	20	16	6	6	02132	<b>East Canton Street</b> , B.P., Public way, from 595 Albany Street to 660 Harrison Avenue.	8	1	2	1	02118
<b>East Street, B.P.</b> , Public way, from between 695 and 711 Atlantic Avenue to between 60 and 86 South Street.	3	8	2	1	02111	East Concord Street, B.P., from Biosquare Drive to 1638 Washington Street. Public way, from 1638 Washington Street to 715 Albany Street.					
East Street, Dor., Public way, from 34 Adams Street to 1259 Dorchester Avenue.	15	4	3	3	02122	*Private way, from opposite 715 Albany Street to Biosquare Drive.	8	2	2	1	02118
*East Street Place, B.P., Private way, from 9 East Street to southwesterly.	3	8	2	1	02111	<b>East Cottage Street,</b> Dor., Public way, from 949 Dorchester Avenue to 554A Dudley Street.					
East Berkeley Street, B.P., Public way, from between 275 and 363 Albany Street to between 494 and 512 Tremont Street. 1 - 273 2 - 68 72 - 284	3 5 3	7 1 8	2 2 2	1 1 1	02118 02118 02118	1 - 59, 2 - 40 42 - 56 62 - 98, 63 - 187 104 - 238, 193 - 221 223 - 239	8 8 7 7 13	5 6 10 9 6	7 7 7 2 3	3 3 3 3 3	02125 02125 02125 02125 02125 02125
<b>East Boston Expressway,</b> E.B., from Porter Street near Havre Street to the William F.	5	0	2	1	02118	247 - 279, 252 - 280 East Dedham Street, B.P., Public way, from between 540 and 587 Albany Street to	13	7	3	3	02125
McClellan Highway at Chaucer Street. <b>Note;</b> there is a branch to the East Boston Expressway, from the East Boston Expressway to the Logan International						between 642 and 660 Harrison Avenue. East Eagle Street, E.B., Public way, from	8	1	2	1	02118
Airport. <b>Note;</b> this expressway, is under the care, control and custody of the MassDOT.	1	5	1	9	02128	460 Chelsea Street to 48 Putnam Street. <b>East Eighth Street,</b> S.B., Public way, from 1780 Columbia Road to 232 Dorchester	1	9	1	9	02128
East Boundary Road, H.P., W.R., from near and opposite 4635 Washington Street through the Stony Brook Reservation to Enneking Parkway.						Street. 224 - 288, 225 - 289 293 - 307 294 - 374, 313 - 367 376 - 500, 381 - 499	7 7 7 7	5 6 4 3	2 2 2 2	5 5 5 5	02127 02127 02127 02127
<b>Note;</b> this is a park road, under the care, control and custody of the D.C.R.	18	11/12	5	6	02131	501 - 643, 502 - 658 660 - 788, 661 - 769	7 7 7	2 1	2 2 2	5 5 5	02127 02127 02127
<b>Eastbourne Street,</b> W.R., Public way, from 744 West Roxbury Parkway to approximately 477 feet northeast of 236 Beech Street.	20	9	5	2	02131	<b>Eastern Avenue,</b> B.P., Public way, from opposite 266 Commercial Street to approximately 407 feet southeasterly.	3	1	1	1	02109
East Broadway, S.B., Public way, from 100 Dorchester Street to 65 Farragut Road. 481 - 609, 490 - 600 604 - 752, 613 - 751 753 - 787, 754 - 922 789 - 869 871 - 969, 928 - 970	6 6 6 6	4 5 7 8 9	2 2 2 2 2 2	5 5 5 5 5 5	02127 02127 02127 02127 02127 02127	<b>East Fifth Street,</b> S.B., Public way, from 121 Farragut Road to 64 G Street. 390 - 446, 391 - 477 480 - 676, 501 - 673 675 - 779, 680 - 778 780 - 880, 781 - 879	7 6 6	3 6 8 9	2 2 2 2	5 5 5 5	02127 02127 02127 02127 02127

Street	Wd	Prec	Dist	PWI	) Zip	Street	Wd	Prec	Dist	PWD	Zip
East First Street, S.B., Public way, from						East Seventh Street, S.B., Public way, from					
Farragut Road to 370 West First Street.						1812 Columbia Road to 108 G Street.	_		_	_	
464 - 598, 465 - 599	6	5	2	5	02127	399 - 455, 400 - 480	7	3	2 2	5	02127
603 - 895, 620 - 936	6	7	2	5	02127	480 ½ - 620, 481 - 617	7	2	2	5	02127
From Farragut Road to P Street, Odd.	6	9	2	5	02127	632 - 678	6	6	2 2	5	02127
From Dorchester Street to West First				_		633 - 809	7	1	2	5	02127
Street.	6	4	2	5	02127	680 - 776 778 - 830	6 6	8 9	$\frac{2}{2}$	5 5	02127 02127
<b>East Fourth Street,</b> S.B., Public way, from 124 Dorchester Street to approximately 115 feet east of I Street and after an interval, from a point approximately 269 feet west						<b>East Sixth Street,</b> S.B., Public way, from Farragut Road near Columbia Road to 84 G Street.	0	,	2	5	02127
of K Street to 85 Farragut Road.						409 - 479, 418 - 470	7	3	2	5	02127
463 - 491	7	4	2	5	02127	481 - 621	7	2	2	5	02127
464 - 616	6	4	2	5	02127	490 - 670, 627 - 675	6	6	2 2 2	5	02127
493 - 595	7	3	2	5	02127	682 - 778, 685 - 770	6	8	2	5	02127
601 - 727	6	6	2	5	02127	780 - 900, 781 - 885	6	9	2	5	02127
622 - 728	6	5	2	5	02127	East Springfield Street, B.P., Public way,					
729 - 763, 730 - 764	6	7	2	5	02127	from near 817 Harrison Avenue to 1718					
765 - 853, 766 - 854	6	8	2	5	02127	Washington Street.	8	2	2	1	02118
855 - 941, 858 - 940	6	9	2	5	02127	_	0	2	2	1	02110
<b>ast India Row</b> , B.P., Public way, from Atlantic Avenue between and opposite Broad Street and India Street to Milk Street						*East Stoughton Street, B.P., from between 700 and 710 Albany Street to Biosquare Drive.	8	2	2	1	02118
opposite Old Atlantic Avenue.	3	6	1	1	02110	East Third Street, S.B., Public way, from					
astland Road, W.R., Public way, from 16 Bourne Street to 114 Bourne Street.	19	7	6	2	02130	58 Dorchester Street to 45 M Street and after an interval, from 56 N Street to 47 Farragut Road.					
ast Lenox Street, B.P., Rox., Public way,						401 - 441, 402 - 422	6	4	2	1	02127
from 21 Fellows Street to between 1854						428 - 612, 463 - 611	6	5	2	1	02127
and 1888 Washington Street.	8	3	7	10	02118	613 - 807, 614 - 810	6	7	2 2	1	02127
-	Ũ	U		10	02110	816 - 860, 819 - 859	6	9	2	1	02127
East Main Street, W.R., Private way, rom Austin Street to Kingbird Road.	14	9	4	7	02124	Eastwood Circuit, W.R., Public way, from 19 Laurie Avenue to opposite 68 Laurie	20	16	ć	ć	02122
Castman Street, Dor., Public way, from 664 Columbia Road to 34 Elder Street.	7	10	7	3	02125	Avenue.	20	16	6	6	02132
Columbia Road to 54 Elder Street.	/	10	/	3	02123	Eastwood Court, W.R., Private way, from					
astmont Road, H.P., Public way, from 53	10	10	_	0	00107	23 Eastwood Circuit to southwesterly.	20	16	6	6	02132
Dietz Road to opposite 53 Leighton Road. ast Newton Street, B.P., from Biosquare Drive to 1562 Washington Street.	18	19	5	8	02136	*Eastwood Place, W.R., Private way, from 47 Eastwood Circuit to approximately 212 feet southwesterly.	20	16	6	6	02132
ublic way, from 1562 Washington Street to 635 Albany Street. Private way, from opposite 635 Albany Street to Biosquare Drive.	8	2	2	1	02118	<b>Eaton Square,</b> Dor., at the junction of Adams Street, Bowdoin Street and Church Street.	15	3/4	3	3	02122
-	0	2	2	1	02110	Eatonia Street, Bri., from 316 North					
<b>Cast Ninth Street,</b> S.B., Public way, from 254 Dorchester Street to Mercer Street between East Eighth Street and Reverend Richard A. Burke Street.	-	_	2	-	00107	Harvard Street, Dill, Holm 510 Hold Harvard Street to opposite 27 West Sorrento Street. Public way, from of opposite 27 West Sorrento Street to approximately 180 feet					
238 - 302, 239 - 253	7	5	2	5	02127	southwesterly.					
265 - 301	7	6	2	5	02127	Private way, from 316 North Harvard Street					
aston Avenue, H.P., Public way, from 61						to northeasterly.	22	1	9	4	02134
Dana Avenue to approximately 650 feet southwesterly.	18	18	5	8	02136	Eden Street, Chsn., Public way, from opposite 338 Main Street to 74 Russell					
<b>Easton Street,</b> Bri., Public way, from 91 Franklin Street to 263 North Harvard						Street. Edgar Street, Rox., Public way, from	2	6	1	1	02129
Street.	22	1	9	4	02134	opposite 20 Annunciation Road to 520					
ast Pier Drive, E.B., Private way, from						Parker Street.	4	9	7	10	02120
Lewis Street to Piers Park Lane. Note; this drive, is under the care, control	1	3	1	0	02129	Edgebrook Road, W.R., Public way, from 10 Bonad Road to 165 Russett Road.	20	19	6	6	02132
	1	3	1	9	02128	Edge Hill Street, Rox., Public way, from 18 Gay Head Street to 62 Round Hill Street.	10	6	6	2	02130
						Say fread Succe to 02 Round fill Succe.	10	0	0	4	02150
<b>East Second Street,</b> S.B., Public way, from opposite 11 Dorchester Street to 23 M Street and after an interval, from 40 N Street to 27 Farragut Road.		F	2	E.	02127	Edgemere Road, W.R., Public way, from 5140 Washington Street to approximately					
opposite 11 Dorchester Street to 23 M Street and after an interval, from 40 N Street to 27 Farragut Road. 501 - 687, 502 - 688	6	5	2	5	02127	5140 Washington Street to approximately 90 feet southeast of 5 Willers Street.	20	2	~		02122
<b>East Second Street,</b> S.B., Public way, from opposite 11 Dorchester Street to 23 M Street and after an interval, from 40 N Street to 27 Farragut Road.	6 6 6	5 7 9	2 2 2	5 5 5	02127 02127 02127	5140 Washington Street to approximately	20 18	3 23	6 5	6 6	02132 02132

Street	Wd	Prec	Dist	PWI	D Zip	Street	Wd	Prec	Dist	PWD	Zip
Edgemont Street, W.R., Public way, from 36 Ainsworth Street to 1021 South Street.	20	7	6	6	02131	Edwin Street, Dor., Public way, from 1818 Dorchester Avenue to opposite 66 Florida Street.	16	6	3	7	02124
*Edgerly Place, B.P., Private way, from opposite 39 Winchester Street to southeasterly.	5	1	2	1	02116	Egan Way, Bri., Public way, from 19 Malbert Road to opposite 31 Oakland Street.	22	10	9	4	02135
<b>Edgerly Road,</b> Rox., Public way, from 16 Haviland Street to opposite 14 Westland Avenue. <b>Note;</b> there is a portion of the original						<b>Egleston Square,</b> Rox., at the junction of Atherton Street, Columbus Avenue and Washington Street.	11	4/5	6/7	2	02119
Edgerly Road location remaining, from 49 Burbank Street to approximately 79 feet northeasterly, this portion is still a public						<b>Egleston Street,</b> W.R., Public way, from 200 Boylston Street to 100 School Street.	11	4	6	2	02130
way. 1 - 65, 2 - 44 48 - 64	4 4	6 5	8 7	10 10	02115 02115	<b>Egremont Road,</b> Bri., Public way, from opposite 44 Cummings Road to 30 Washington Street.	21	12	9	4	02146
<b>Edgewater Drive,</b> Dor., H.P., from 540 River Street to 51 Mattakeeset Street. Public way, from 540 River Street to 51						<b>*Egret Way,</b> W.R., Private way, from Deering Road to West Main Street.	14	8	4	7	02126
Mattakeeset Street. Private way, from 51 Mattakeeset Street to southwesterly.	18	1	4	8	02126	<b>Eighth Street,</b> Chsn., Public way, from near 100 First Avenue to approximately 240 feet southeast of Flagship Avenue.	2	2	1	1	02129
Edgeway Terrace, H.P., W.R., Public way, from 71 Dale Street to approximately 1,200 feet southwesterly.						<b>Eileen Circle,</b> Rox., Private way, from 285 Heath Street to northeasterly.	10	8	8	10	02130
<ul> <li>Note; this terrace, is a public footway.</li> <li>*Edgewood Park, Rox., Private way, from</li> </ul>	18	12	5	8	02131	*Elba Terrace, Dor., Private way, from 294 Bowdoin Street to northwesterly.	15	3	3	3	02122
opposite 3 Edgewood Street to northeasterly.	12	4	7	10	02119	<b>Elbert Street,</b> Rox., Public way, from opposite 50 Hazelwood Street to between and opposite 75 and 81 Humboldt Avenue.	12	6	7	10	02119
Edgewood Street, Rox., Public way, from 213 Blue Hill Avenue to 344 Warren Street.	12	4	7	10	02119	*Elbow Street, E.B., Private way, from 18 Chelsea Street to 23 Meridian Street.	1	4	1	9	02128
<b>Edinboro Street,</b> B.P., Public way, from 72 Beach Street to between 83 and 105 Essex Street.	3	8	2	1	02111	<b>Elder Street,</b> Dor., Public way, from 682 Columbia Road to 8 Humphreys Street.	7	10	7	3	02125
Edison Green, Dor., Public way, from between 905 and 921 Dorchester Avenue to 10 Pond Street.						<b>Eldon Street,</b> Dor., Public way, from opposite 4 Rosseter Street to 198 Washington Street.	14	4	4	3	02121
Odd Even	7 13	9 7	2 3	3 3	02125 02125	Eldon Street, W.R., Private way, from 15 Robken Road to Selwyn Street between Hazelmere Road and Robken Road.	20	1	5	6	02131
Edith Street, H.P., Public way, from 122 Beacon Street to 854 Metropolitan Avenue.	18	16	5	8	02136	Eldora Street, Rox., Public way, from 162 Hillside Street to 8 Sunset Street.	10	4	8	10	02131
<b>Edna Road,</b> Dor., Public way, from 63 Granite Avenue to approximately 350 feet northwesterly.	16	11	3	7	02124	Eldridge Road, W.R., Public way, from 264 Hyde Park Avenue to opposite 70 Patten	10	-	0	10	02120
Edson Street, Dor., Public way, from opposite 53 Milton Avenue to 142 Norfolk Street.						Street. 1 - 9, 2 - 68 11 - 65	19 19	7 12	6 6	2 2	02130 02130
Odd Even	17 17	7 8	4 4	7 7	02124 02124	<b>Eleanor Street,</b> Bri., Public way, from 614 Cambridge Street to opposite 58 Ridgemont Street.					
Edson Street, H.P., Public way, from 28 Norton Street to approximately 179 feet southwest of 88 Chesterfield Street. 1 - 11, 6 - 18	18	19	5	8	02136	Odd Even	21 21	9 6	9 9	4 4	02134 02134
27 - 31 <b>*Edson Terrace,</b> H.P., Private way, from 11	18	20	5 5	8	02136	<b>Electric Avenue,</b> Bri., Public way, from Goodenough Street between Faneuil Street and North Beacon Street to 225 Parsons					
Edson Street to approximately 93 feet northwesterly.	18	19	5	8	02136	Street. Elene Street, Dor., from 19 Alabama Street	22	11	9	4	02135
Edward Everett Square, Dor., at the junction of Boston Street, Columbia Road, East Cottage Street and Massachusetts	7	0/10	2/7	2	02125	to the New Cavalry Cemetery. Public way, from 19 Alabama Street to opposite 3 Wabash Street. *Private way, from opposite 3 Wabash					
Avenue. Edwardson Street, H.P., Public way, from near 92 Ayles Road to 283 Wood Avenue.		9/10 15	5	3	02125 02136	Street to the New Calvary Cemetery.	18	3	5	7	02126
near 72 rigits road to 205 wood Avenue.	10	15	5	0	02130						

											Zip
<b>Elgin Street,</b> W.R., Public way, from 2069 Centre Street to approximately 140 feet northwest of Hillcrest Street at the						<b>Ellis Street,</b> H.P., Public way, from 24 Hillis Road to 1539 River Street.	18	19	5	8	02136
M.B.T.A. Railroad. Elinor Road, W.R., Private way, from 62	20	5	6	6	02132	<b>Ellis Street,</b> Rox., Public way, from opposite 41 Hawthorne Street to opposite 126 Thornton Street.	11	2	7	10	02119
Grove Street to northeasterly. Odd Even	20 20	3 5	6 5	6 6	02132 02132	<b>Ellison Avenue,</b> Dor., Public way, from 101 Gallivan Boulevard to 1162 Morton Street.	17	12	3	7	02126
Eliot Place, B.P., Private way, from 71 Stuart Street to northeasterly.	3	8	2	1	02116	<b>Ellswood Street</b> , W.R., Public way, from 440 Baker Street to approximately 320 feet southwesterly.	20	17	6	6	02132
*Eliot Place, W.R., Private way, from 39 Eliot Street to northeasterly.	19	8	6	2	02130	Ellsworth Street, Dor., Public way, from	20	17	0	0	02152
Eliot Square, Rox. Note; see John Eliot Square.						between 1326 and 1342 Dorchester Avenue to 79 Freeport Street.	15	6	3	3	02122
<b>Eliot Street,</b> B.P., Public way, from 4 Columbus Avenue to Park Plaice.	5	1	2	1	02116	<b>Ellwood Street,</b> Chsn., from 20 Adams Street to 7 Putnam Street. Public way, from 7 Putnam Street to					
<b>Eliot Street,</b> W.R., Public way, from 783 Centre Street to Pond Street between Burroughs Street and Dunster Road.	19	8	6	2	02130	approximately 214 feet northeasterly. *Private way, from the end of the public way to 20 Adams Street.	2	1	1	1	02129
*Eliot Terrace, Rox., Private way, from 4 Centre Street to southeasterly.	9	5	7	10	02119	Elm Street, Chsn., Public way, from 69 High Street to near 256 Medford Street. 1 - 39, 2 - 74	2	5	1	1	02129
<b>Elizabeth Street,</b> Dor., from 472 Norfolk Street to the M.B.T.A. Railroad. Public way, from 472 Norfolk Street to 50						43 - 125, 76 - 130 Elm Street, Dor., Public way, from 13	2	4	1	1	02129
Astoria Street. *Private way, from 50 Astoria Street to the M.B.T.A. Railroad. Odd	18	2	4	7	02126	Everett Street to approximately 276 feet southwest of 9 Ashland Street at the M.B.T.A. Railroad.	16	2	3	7	02122
Even *Elkins Street, S.B., Private way, from 72	18	5	4 4	7	02120	Elm Street, H.P., Public way, from 70 Arlington Street to 67 West Street. Odd	18	15	5	8	02136
K Street to Summer Street between East First Street and Power House Street.	6	5	2	5	02127	Even Elm Street, W.R., Public way, from 105	18	14	5	8	02130
Elko Street, Bri., Public way, from 747 Cambridge Street to 10 Sparhawk Street.	22	3	9	4	02135	Green Street to opposite 93 Sedgwick Street.			_	_	
<b>Ellard Road,</b> H.P., Public way, from between 64 and 76 Ayles Road to 253 Wood Avenue.	18	15	5	8	02136	1 - 73, 2 - 96 83 - 95 <b>Elmdale Street,</b> Dor., Public way, from 416	19 19	6 9	6 6	2 2	02130 02130
*Ellerton Road, W.R., Private way, from 20 Cheriton Road to approximately 306						Adams Street to 72 King Street.	16	5	3	7	02122
feet southwesterly at the Cemetery. *Ellery Court, S.B., Private way from 40	20	3	6	6	02132	Elmer Road, Dor., Public way, from 653 Adams Street to 10 Carruth Street.	16	8	3	7	02124
Ellery Street to northeasterly. Ellery Street, S.B., from 25 Boston Street	7	6	2	5	02127	Elm Hill Avenue, Rox., Public way, from 218 Seaver Street to 545 Warren Street. 1 - 81	12	9	7	10	02121
to approximately 153 feet north of 29 Dexter Street. Public way, from 25 Boston Street to 29						2 - 76 78 - 124, 85 - 129	12 12	2 7	7 7	10 10	02121 02121
Dexter Street. *Private way, from 29 Dexter Street to approximately 153 feet northerly.	7	6	2	5	02127	Elm Hill Entrance, W.R., from opposite 218 Seaver Street at Elm Hill Avenue to Old Trail Road (within Franklin Park). Note: this entrance, into Franklin Park, is					
<b>Ellet Street,</b> Dor., Public way, from 144 Adams Street to approximately 95 feet northeasterly and after an interval, from a						under the care, control and custody of the Boston Parks and Recreation Department.	12	7	7	3	02121
point approximately 91 feet southwest of 1345 Dorchester Avenue to 1345 Dorchester Avenue.	15	9	3	3	02122	<b>Elm Hill Park</b> , Rox., Public way, from 552 Warren Street to approximately 505 feet southeasterly.	12	2	7	10	02121
<b>Ellington Street,</b> Dor., Public way, from 624 Blue Hill Avenue to near 15 Greenwood Street.						<b>Elmhurst Street,</b> Dor., Public way, from 103 Norfolk Street to 108 Southern Avenue.	17	5	4	7	02124
1 - 61, 2 - 60 64 - 152, 65 - 143	14 14	3 6	4 4	3 3	02121 02121	<b>Elmira Street,</b> Bri., Public way, from 274 Market Street to 68 Murdock Street.		2	c		0010-
<b>Ellingwood Street,</b> Rox., Public way, from 4 Estey Street to northwesterly.	10	8	8	10	02120	Odd Even	22 22	3 6	9 9	4 4	02135 02135

Street	Wd	Prec	Dist	PW	D Zip	Street	Wd	Prec	Dist	PWD	Zip
<b>Elm Lawn</b> , Dor., Public way, from opposite 291 Centre Street to approximately 237 feet northeasterly.	16	4	3	7	02122	<b>Emmet Street,</b> S.B., Public way, from 613 East Second Street to 524 East Third Street.	6	5	2	5	02127
<b>Elmont Street</b> , Dor., Public way, from 30 Vassar Street to 7 Waterlow Street.	14	2	4	3	02121	<b>Emmons Street,</b> E.B., Public way, from 28 Chelsea Street to 75 Paris Street.	1	4	1	9	02128
Elmore Street, Rox., Public way, from 215 Walnut Avenue to 2806 Washington Street. 1 - 59 2 - 22 24 - 60	11 11 12	3 2 3	7 7 7	10 10 10	02119 02119 02119	Emmonsdale Road, W.R., Public way, from 34 Linnet Street to 81 Martin Street. 1 - 39, 2 - 66 43 - 87, 66 - 86 Empire Street, Bri., from 5 Hooker Street	20 20	14 10	6 6	6 6	02132 02132
<b>Elmwood Street,</b> Rox., Public way, from 1 Malcolm X Boulevard to 291 Roxbury Street.	0	_	-	10	00100	to approximately 271 feet northeast of North Harvard Street. Public way, from near 510 Lincoln Street to					
Odd Even	9 9	5 4	7 7	10 10	02120 02120	approximately 271 feet northeast of North Harvard Street. *Private way, from 5 Hooker Street to near					
<b>Elton Street,</b> Dor., Public way, from 1078 Dorchester Avenue to 22 Sagamore Street.	13	9	3	3	02125	510 Lincoln Street. Emrose Terrace, Dor., Public way, from	22	1	9	4	02134
<b>Elven Road,</b> W.R., Public way, from near 105 Brookway Road to 3952 Washington Street.	19	11	5	2	02131	119 Magnolia Street to approximately 190 feet northwesterly.	13	4	7	3	02125
Elwell Road, W.R., Public way, from near 119 Allandale Street to approximately 308						*Endicott Court, B.P., Private way, from 178 Endicott Street to southwesterly.	3	4	1	1	02113
feet northwesterly. Elwyn Road, Dor., Public way, from 525 Park Street to approximately 103 feet	19	2	6	2	02130	Endicott Street, B.P., Public way, from 283 Causeway Street to near 28 Cross Street. 1 - 67, 2 - 50 52 - 220, 73 - 225	3 3	3 4	1 1	1 1	02113 02113
northwest of 41 Kenberma Road. Ely Road, Dor., Public way, from opposite	17	1	4	3	02124	*Endicott Terrace, Dor., Private way, from 1653 Dorchester Avenue to northwesterly.	16	3	3	7	02122
19 Frederika Street to Kenmare Road. <b>Embankment Road,</b> B.P., from 100 Beacon Street to 160 Charles Street.	16	11	3	7	02124	Enfield Street, W.R., Public way, from 90 Robinwood Avenue to 47 Spring Park Avenue.	19	4	6	2	02130
<ul> <li>Note; this is a park road, under the care, control and custody of the D.C.R.</li> <li>Note; the portion of Embankment Road, from near 96 Beacon Street to 165 Mt. Vernon Street, was name changed to David G. Mugar Way.</li> <li>Embassy Road, Bri., Public way, from 183 Chestnut Hill Avenue to opposite 5</li> </ul>	5	5	8	1	02114	Englewood Avenue, Bri., Public way, from 332 Chestnut Hill Avenue to the Boston and Brookline Boundary Line. Note; addresses: 1 - 37, 2 - 36; are within the Town of Brookline. 38 - 106, 39 - 93 101 - 117, 116 - 140 125 - 145	21 21 21	14 15 16	9 9 9	4 4 4	02135 02135 02135
Chiswick Terrace. Emelia Terrace, W.R., Public way, from	22	9	9	4	02135	Enneking Parkway, H.P., W.R., from 82	21	10	,	·	02135
opposite 103 Willow Street to approximately 250 feet southwesterly.	20	18	6	6	02132	Gordon Avenue through the Stony Brook Reservation to Washington Street opposite 2 La Grange Street and also to opposite 4635 Washington Street at the West					
<b>Emerald Court,</b> B.P., Public way, from Shawmut Avenue between East Berkeley Street and Millicent Way to approximately 350 feet northwesterly and northeasterly.	5	1	2	1	02118	Roxbury Parkway. <b>Note;</b> this is a park road, under the care, control and custody of the D.C.R.	18	19	5	8	02136
<b>Emerson Place,</b> B.P., Private way, from Blossom Street to northerly. <b>Note;</b> this place, is not for public use.	3	5	8	1	02114	<b>Ennis Road,</b> W.R., Public way, from 26 School Street to approximately 370 feet southwesterly.	11	5	7	2	02119
Emerson Street, S.B., Public way, from 22 Dorchester Street to 99 M Street.	5	5	0	1	02114	<b>Enterprise Street,</b> Dor., Public way, from 195 Boston Street to 79 Clapp Street.	7	8	2	3	02125
1 - 117 2 - 212, 133 - 199 225 - 275, 234 - 324 281 - 323	6 6 6	4 5 7 6	2 2 2 2	5 5 5 5	02127 02127 02127 02127	<b>Epping Street,</b> Dor., Public way, from 26 Norfolk Street to opposite 622 Washington Street.	17	8	4	7	02124
*Emery Road, Bri., Private way, from 449 Cambridge Street to near 32 Rugg Road.	22	2	2	4	02127	Eric Road, Bri., Public way, from 65 Adamson Street to 274 Lincoln Street.	22	2	9	4	02134
<b>Emmet Place,</b> E.B., Private way, from 17 Everett Street to 37 Everett Street.	1	2	1	9	02134	<b>Ericsson Street,</b> Dor., Public way, from opposite 74 Lawley Street to 192 Walnut Street.	16	10	3	7	02122
*Emmet Street, H.P., Private way, from 30 Hale Street to northwesterly.		12	5	8	02126	*Erie Place, W.R., Private way, from 70 School Street to southwesterly.	11	5	7	2	02112

Street	Wd	Prec	Dist	PWI	) Zip	Street Wd Prec	Dist I	PWD	Zip
<b>Erie Street,</b> Dor., Public way, from near 40 Glenway Street to 181 Washington Street. 1 - 23	14	4	4	3	02121	Euclid Street, H.P., Private way, from 15Poydras to Neponset River Reservation.185	5	8	02126
2 - 14 16 - 158, 29 - 89 93 - 143	14 14 14	2 7 3	4 4 4	3 3 3	02121 02121 02121 02121	Eugene Circle, Rox., Private way, from between 251 and 283 Heath Street to northeasterly.10108	8	10	02130
Erie Street, H.P., Private way, from between and opposite 490 and 570 Truman Parkway						Eugenia Road, W.R., Public way, from 350Beech Street to 181 Walworth Street.209	5	6	02131
to between and opposite 490 and 570 Truman Parkway. <b>Ernest Avenue,</b> H.P., Public way, from 1900	18	16	5	8	02136	Eulita Terrace, Bri., Public way, from 115Union Street near 56 Chestnut Hill Avenueto opposite 56 Winship Street.2223	9	4	02135
River Street to 2 West Milton Street. 1 - 29, 2 - 30 33 - 49, 34 - 50	18 18	20 19	5 5	8 8	02136 02136	<b>Eunice Street,</b> Dor., Public way, from 170 Bowdoin Street to approximately 235 feet			
<b>Ernst Street,</b> Rox., Public way, from between 60 and 70 Bragdon Street to 61 West Walnut Park.	11	4	6	10	02119	northwesterly. 15 2 Eustis Square, Rox. Note; see Governor Eustis Square.	4	3	02122
<b>Errol Street,</b> Dor., Private way, from 606 Harvard Street to 39 Westmore Road.	14	8	4	7	02126	<b>Eustis Street,</b> Rox., Public way, from 24 Magazine Street to 2128 Washington			
<b>Eskridge Street</b> , Dor., Private way, from 37 Maryknoll Street to northwest of 28 Freeland Street.	18	1	4	7	02126	Street.         8         4           116 - 306, 117 - 173         8         3           185 - 305         8         7	7 7 7	10 10 10	02119 02119 02119
<b>Esmond Street,</b> Dor., Public way, from 750 Blue Hill Avenue to 183 Harvard Street.	14	7	4	3	02121	<b>Euston Path</b> , Bri., Private way, from 38         Euston Road to 93 Nottinghill Road.         21	7 9	4	02119
<b>Essex Street,</b> B.P., Public way, from near 695 Atlantic Avenue to 622 Washington Street.	3	8	2	1	02111	Euston Road, Bri., Public way, from 1695 Commonwealth Avenue to 108 Washington			
<b>Essex Street,</b> Chsn., Public way, from 358 Main Street to Rutherford Avenue between Baldwin Street and West School Street.	2	6	1	1	02129	Street. 1 - 85, 2 - 100 91 - 99 21 11 21 10	9 9	4 4	02135 02135
<b>Estabrook Road,</b> Rox., Public way, from Dewitt Drive between Ruggles Street and 759 Shawmut Avenue to 759 Shawmut	_	Ū			02122	Eutaw Street, E.B., Public way, from between 315 and 327 Border Street to 85 White Street. 1 - 99, 2 - 98 1 7	1	9	02128
Avenue.	9	5	7	10	02120	100 - 124, 101 - 145 1 8	1	9	02128
<b>Estella Street,</b> Dor., Public way, from between 520 and 536 Harvard Street to 607 Morton Street.	14	11	4	7	02126	Evandale Terrace, Dor., Public way, from 257 Savin Hill Avenue to approximately 285 feet northeasterly.1310	3	3	02125
*Estes Avenue, Dor., Private way, from 50 Wilrose Street to northeasterly.	15	1	3	3	02121	Evans Road, Bri., Public way, from 63         Corey Road to the Boston and Brookline         Boundary Line.       21         12	9	4	02146
Estey Street, Rox., Public way, from 170 Fisher Avenue to 103 Lawn Street.	10	8	8	10	02120	Evans Street, Dor., Public way, from 83 Milton Avenue to 884 Morton Street.	,	-	02140
<b>Esther Road,</b> W.R., Public way, from 3 Greaton Road to approximately 165 feet northeast of 25 Russett Road.	20	7	6	6	02132	1 - 67         17         7           2 - 130, 71 - 137         17         10	4 4	7 7	02124 02124
<b>Estrella Street,</b> Rox., Public way, from 298 Centre Street to opposite 47 Priesing Street.	10	7	7	10	02130	<b>Evans Way</b> , Rox., from near 230 Fenway to near 555 Huntington Avenue. <b>Note;</b> this is a park road, under the care, control and custody of the Boston Parks			
<b>Ethel Street,</b> W.R., from opposite 121 Augustus Avenue to southeasterly Public way, from opposite 121 Augustus						and Recreation Department.410Evelyn Street, Dor., Public way, from 1282	8	10	02115
Avenue to approximately 70 feet southeast of 20 Granada Avenue. *Private way, from the end of the public			_			Blue Hill Avenue to 529 Norfolk Street. Odd 18 2 Even 14 14	4 4	7 7	02126 02126
way to southeasterly. Etna Street, Bri., Public way, from 156	18	10	5	6	02131	Everdean Street, Dor., Public way, from 333 Freeport Street to 110 Victory Road.162	3	7	02122
North Beacon Street to approximately 208 feet southwest of Elmira Street. 1 - 87, 2 - 88 93 - 107, 94 - 108	22 22	6 3	9 9	4 4	02135 02135	Everett Avenue, Dor., Public way, from 26 Jerome Street to 75 Stoughton Street. Odd 13 5 Evere	7	7	02125
<b>Euclid Street,</b> Dor., Public way, from 659 Washington Street to opposite 31 Withington Street.	17	8	4	7	02124	Even136*Everett Court, E.B., Private way, from 248 Everett Street to northeasterly.11	3 1	7 9	02125 02128

Street	Wd Prec Dist PWD Zip Street	Wd Prec	e Dist PWD Zip
<b>*Everett Place,</b> E.B., Private way, from 240 Everett Street to northeasterly.	11902128Everett Street, E.B., Public way, from 1Jeffries Street to 81 Orleans Street.1 - 59	7	1 9 02128
*Everett Square, Bri., Private way, from 38 Westford Street to northeasterly.	$\begin{array}{cccccccccccccccccccccccccccccccccccc$	$\begin{array}{ccc}1 & 5\\1 & 2\\1 & 1\end{array}$	$ \begin{array}{cccccccccccccccccccccccccccccccccccc$
Everett Square, Dor. Note; see Edward Everett Square.	<b>Everett Street,</b> H.P., Public way, from 2 Central Avenue to 1220 Hyde Park Avenue		5 8 02136
<b>Everett Square,</b> H.P., at the junction Fairmount Avenue, Central Avenue and River Street.	Everett Street, W.R., Public way, from 14 Carolina Avenue and Williams Street t Elm opposite 102 Seaverns Avenue.		6 2 02130
<b>Everett Street,</b> Bri., Public way, from 31 North Beacon Street to 1200 Soldiers Field Road. <b>Note;</b> there is a portion of Everett Street,	<b>Evergreen Street,</b> Rox., Public way, from 99 Day Street to 246 South Huntingto Avenue.	n	0 0 00120
from near 33 Everett Street, that runs parallel, with the other portion of Everett	Odd Even	$\begin{array}{ccc} 10 & 8 \\ 10 & 9 \end{array}$	$\begin{array}{cccccccccccccccccccccccccccccccccccc$
Street (the portion of Everett Street that goes over the Massachusetts Turnpike) and ends at Braintree Street. It is also the same	<b>Everton Street,</b> Dor., Public way, from 28 Geneva Avenue to 92 Olney Street.	0 15 2	4 3 02121
situation on the northerly side of the Massachusetts Turnpike. This portion of	*Ewer Street, S.B., Private way, from 2 Damrell Street to 135 West Ninth Street.	4 7 5	2 5 02127
Everett Street, also runs parallel, with the other portion of Everett Street (the portion of Everett Street that goes over the Massachusetts Turnpike) and goes from	<b>Exchange Place,</b> B.P., Public way, from 5 Congress Street to Kilby Street betwee State Street and Water Street.		1 1 02109
near 171 Everett Street to 214 Lincoln Street.	<b>Exeter Plaza,</b> B.P., at the junction of Boylston Street and Exeter Street.	f 5 7	8 1 02116
<b>Note;</b> the portion of Everett Street, from 1200 Soldiers Field Road to 293 Western Avenue, is under the care, control and custody of the D.C.R.	<b>Exeter Street,</b> B.P., from Back Street between Dartmouth Street and Fairfiel Street to 51 Huntington Avenue.	d	
1 - 287, 140 - 286 2 - 128	22294021342259402135Public way, from 282 Beacon Street to 5Huntington Avenue.*Private way, from Back Street betwee		
From Soldiers Field Road to Western Avenue, Odd.	22 1 9 4 02135 Dartmouth Street and Fairfield Street t 282 Beacon Street.	2	
From Soldiers Field Road to Western Avenue, Even.	$\begin{array}{cccccccccccccccccccccccccccccccccccc$	5 8 5 7	8 1 02116 8 1 02116
<b>Everett Street,</b> Dor., Public way, from opposite 10 Mill Street to opposite 17 Park	45 - 101, 46 - 102	4 2	2 1 02116
Street.	16 2 3 7 02122		



Street	Wd	Prec	Dist	PW	D Zip	Street	Wd	Prec	Dist	PWD	Zip
<b>F Street,</b> S.B., Public way, from 200 West Eighth Street to 361 West First Street. 1-75	7	5	2	5	02127	<b>Fairview Street</b> , W.R., Public way, from the Arnold Arboretum opposite 2 Mendum Street to 817 South Street.	20	4	5	6	02131
2-38	6	2	$\frac{1}{2}$	5	02127			-			
46-184	6	3	2	5	02127	Fairway Street, Dor., Public way, from 1617 Blue Hill Avenue to opposite 885					
77-111	7	4	2	5	02127	Cummins Highway.	18	4	4	7	02126
115-221, 186-222	6	4	2	5	02127		10	-	т	,	02120
Fabyan Street, Dor., Public way, from 1029 Blue Hill Avenue to 400 Harvard Street.	14	11	4	7	02124	*Falcon Lane, W.R., Private way, from Deering Road to east of West Main Street.	14	9	4	7	02124
*Factory Street, H.P., Private way, from 1351 Hyde Park Avenue to the M.B.T.A. Railroad.	19	18	5	8	02136	<b>Falcon Street</b> , E.B., Public way, from 425 Border Street to between 6 and 24 Glendon Street.		0			
Fairbanks Street, Bri., Public way, from	10	10	5	0	02130	1 - 135, 2 - 136 137 - 207, 138 - 208	1 1	8 9	1 1	9 9	02128 02128
304 Faneuil Street to 533 Washington Street.	22	7	9	4	02135	<b>Falkland Street,</b> Bri., Public way, from 42 Brooksdale Road to 187 Faneuil Street.	22	11	9	4	02135
<b>Fairbury Street,</b> Rox., Public way, from 170 Blue Hill Avenue to opposite 38 Rand Street.	13	1	7	3	02125	*Fall Road, W.R., Private way, from between and opposite 201 and 221 Cottage Road to 19 Overlook Road.	20	15	6	6	02132
<b>Fairfax Street,</b> Dor., Public way, from 23 Beaumont Street to 34 Carruth Street.	16	8	3	7	02124	<b>Faneuil Street,</b> Bri., Public way, from 235 Market Street to 639 Washington Street at					
Fairfield Place, B.P., Private way, from 10 Harris Street to northeasterly.	3	1	1	1	02109	Oak Square. 1 - 93, 2 - 148 95 - 205, 164 - 188	22 22	12 11	9 9	4 4	02135 02135
Fairfield Street, B.P., from Back Street						192 - 288, 211 - 413	22	10	9	4	02135
between Exeter Street and Gloucester						294 - 406	22	7	9	4	02135
Street to 795 Boylston Street. Public way, from 332 Beacon Street to 795 Boylston Street. *Private way, from Back Street between						415 - 431 <b>Faneuil Hall Marketplace</b> , B.P., bounded by Chatham Street, Clinton Street, Commercial Street, Faneuil Hall Square	22	13	9	4	02135
Exeter Street and Gloucester Street to 332 Beacon Street.	5	8	8	1	02116	and North Street. <b>Faneuil Hall Square,</b> B.P., bounded by	3	6	1	1	02109
<b>Fairland Street,</b> Rox., Public way, from 66 Moreland Street to opposite 94 Mt. Pleasant Avenue.				_		Chatham Street, Clinton Street, Congress Street, Dock Square, Faneuil Hall Marketplace and North Street.	3	6	1	1	02109
1 - 15	8	4	7	3	02119	*Fan Pier Boulevard, S.B., Private way,					
2 - 30 19 - 37	8 12	7 1	7 7	3 3	02119 02119	from Seaport Boulevard to Waterside Avenue.	6	1	2	5	02210
<b>Fairlane Road,</b> W.R., Public way, from 2473 Centre Street to 54 New Haven Street.	20	15	6	6	02132	<b>Faraday Street,</b> H.P., Public way, from 880 Truman Parkway to the Boston and Milton Boundary Line.	18	17	5	8	02136
*Fairlawn Avenue, Dor., Private way, from opposite 15 Bismarck Street to 61 Greenfield Road.	18	21	5	8	02126	<b>Fargo Street</b> , S.B., Public way, from 437 D Street to Summer Street between D Street					
Greenheid Koad.	10	21	5	0	02120	and Pappas Way.	6	1	2	~	00010
<b>Fairmount Avenue,</b> H.P., Public way, from 1178 River Street at Everett Square to the Boston and Milton Boundary Line.						1 - 69, 2 - 70 73 - 149, 74 - 150	6 6	1 4	2 2	5 5	02210 02210
1 - 169	18	18	5	8	02136	Farmington Road, W.R., Public way, from					
2 - 116	18	13	5	8	02130	560 Veterans of Foreign Wars Parkway to opposite 100 Westover Street.	20	20	6	6	02132
124 - 310, 173 - 311	18	16	5	8	02136	opposite 100 westover Street.	20	20	0	0	02132
<b>*Fairmount Court,</b> H.P., Private way, from between and below 99 and 165 Fairmount Avenue to southeasterly and southwesterly.	10	10	U	0	02100	<b>Farnham Street</b> , Rox., from 68 Hampden Street to 100 Magazine Street. Public way, from 68 Hampden Street to near 73 Reading Street.					
From southeast of Fairmount Avenue. From southwest of Fairmount Avenue.	18 18	16 18	5 5	8 8	02136 02136	*Private way, from near and opposite 73 Reading Street to 100 Magazine Street.	0	2	7	10	02110
Fairmount Street, Dor., Public way, from 988 Morton Street to 871 Washington						1 - 63, 2 - 62 66 - 100, 67 - 111	8 8	3 6	7 7	10 10	02119 02119
Street. 1 - 93, 2 - 98 97 - 209, 102 - 210	17 17	4 12	3 3	7 7	02124 02124	<b>Farnsworth Street</b> , S.B., Private way, from 344 Congress Street to northeasterly.	6	1	2	5	02210
Fairview Avenue, H.P., Public way, from	17	12	3	/	02124	<b>Farquhar Street,</b> W.R., Public way, from 1480 Centre Street to 893 South Street.	20	1	5	6	02131
River Street near Alvarado Avenue opposite 75 Turtle Pond Parkway to the Fairview Cemetery.	18	19	5	8	02136	<b>Farragut Road,</b> S.B., Public way, from Columbia Road at East Sixth Street to opposite 940 East First Street.	6	9	2	5	02127

Street	Wd	Prec	Dist	PWI	D Zip	Street	Wd	Prec	Dist	PWD	Zip
<b>*Farragut Street,</b> W.R., Private way, from 460 Baker Street to approximately 440 feet southwesterly.	20	17	6	6	02132	Federal Street, B.P., Public way, from 75 Milk Street to Summer Street near 265 Purchase Street.	3	6	1	1	02110
<b>Farrar Avenue,</b> H.P., Public way, from 83 Tacoma Street to 129 Wood Avenue.	18	8	5	8	02136	Fellows Street, B.P., Rox., Public way, from 10 Northampton to approximately 64 feet southwest of East Lenox.	8	3	7	1	02119
<b>Farrin Street,</b> H.P., Public way, from 102 Chesterfield Street to approximately 254 feet southwesterly.	18	20	5	8	02136	*Fellsway Street, Dor., Private way, from 951 Adams Street to 1 Milton Street.		11	3	7	02124
<b>Farrington Avenue,</b> Bri., Public way, from 58 Harvard Avenue to 29 Linden Street.	21	4	9	4	02134	*Fencourt Street, Rox., Private way, from between 218 and 238 Hemenway Street to between 393 and 407 Huntington Avenue.	4	9	7	10	02115
Farwell Avenue, H.P., Public way, from 143 Milton Avenue to 54 Summit Street.	18	16	5	8	02136	<b>Fendale Avenue,</b> Dor., Public way, from opposite 8 Nevada Street to 913	4	7	/	10	02115
Father Anthony Songin Way, S.B., Public way, from 38 Boston Street to 635 Dorchester Avenue.	7	8	2	5	02127	Washington Street. Fenelon Street, Dor., Public way, from	17	4	3	7	02124
Father Francis J. Gilday Street, B.P., Public way, from 30 East Concord Street to 11 East Newton Street.						opposite 14 Merrill Street to 163 Washington Street.	14	4	4	3	02121
1 - 87, 2 - 86 89 - 123, 108 - 134	8 8	3 4	7 7	1 1	02118 02118	Feneno Terrace, Bri., Public way, from 42 Brainerd Road to the Boston and Brookline Boundary Line.	21	0	0	4	02124
*Faulkner Circle, Dor., Private way, from 21 Faulkner Street to the M.B.T.A.						Odd Even	21 21	8 5	9 9	4 4	02134 02134
Railroad. Faulkner Street, Dor., Public way, from	16	1	3	7	02122	*Fenner Street, Rox., Private way, from 6 Cardington Street to northwest of 6 Dunford Street.	11	3	7	10	02119
1491 Dorchester Avenue to near 24 Freeman Street.	16	1	3	7	02122	<b>Fenno Street,</b> Rox., Public way, from opposite 69 Walnut Avenue to		5		10	0211)
Faunce Road, Dor., Public way, from 48 Fremont Street to 2 Merola Park and 244 West Selden Street.	10			_		approximately 210 feet southeasterly. Fensmere Road, W.R., Public way, from	12	1	7	3	02119
1 - 47 20 - 60 53 - 55	18 18 18	4 2 1	4 4 4	7 7 7	02126 02126 02126	Deldorf Street at the rear of 166 Woodley Avenue to opposite 35 Willers Street. Fenton Street, Dor., Public way, from	20	3	6	6	02132
<b>Favre Street,</b> Dor., Public way, from 760 Cummins Highway to approximately 277 feet northeast of 19 Messinger Street.						opposite 18 Clayton Street to 14 Duncan Street.	15	6	3	3	02122
1 - 69, 2 - 70 73 - 89, 74 - 90	18 18	21 3	5 5	7 7	02126 02126	<b>Fenway</b> , Rox., from 1154 Boylston Street to near 274 Brookline Avenue. <b>Note;</b> this is a park road, under the care,					
Fawndale Road, W.R., Public way, from 49 Stellman Road to 4062 Washington Street.						control and custory of the D.C.R. 2 - 114	4	7	8	10	02215
Odd	19 19	13 11	5 5	2 2	02131 02131	120 - 238 274 - 450	4 4	9 10	7 8	10 10	02215 02215
Even <b>*Faxon Street,</b> Rox., Private way, from 1457 Tremont Street to approximately 120	19	11	5	2	02131	Fenwick Place, Rox., Public way, from 58 Circuit Street to approximately 120 feet	4	10	0	10	02215
feet northeasterly.	10	2	8	10	02120	westerly.	9	5	7	10	02119
<b>Fay Street</b> , B.P., Public way, from 105 East Berkeley Street to 409 Harrison Avenue.	3	7	2	1	02118	<b>Fenwood Road,</b> Rox., Public way, from Brookline Avenue between Francis Street and Riverway to 747 Huntington Avenue.					
<b>Fayette Street,</b> B.P., Public way, from 121 Charles Street South to Marginal Road between Arlington Street and Tremont	F	1	2	1	02116	1 - 57, 2 - 24 30 - 114, 63 - 113	10 10	3 4	8 8	10 10	02115 02115
Street. <b>Fayston Street,</b> Dor., Rox., Public way, from 310 Blue Hill Avenue to between 7	5	1	2	1	02116	<b>Fermoy Heights Avenue,</b> W.R., Public way, from Franklin Hill Avenue to Franklin Hill Avenue.	14	9	4	7	02124
and 21 Mascoma Street. Odd	14	1	4	3	02121	Fern Street, Bri., Public way, from 116 Franklin Street to opposite 8 Holton Street.	22	2	9	4	02134
Even Faywood Avenue, E.B., Public way, from	13	1	7	3	02121	<b>Fernald Terrace,</b> Dor., Public way, from 394 Quincy Street to approximately 415					
29 Orient Avenue to near 255 Orient Avenue.	1	14	1	9	02128	feet northeasterly. Fernboro Street, Dor., Public way, from	15	4	7	3	02125
<b>*Federal Court,</b> B.P., Private way, from 115 Federal Street to Milton Place.	3	6	1	1	02110	opposite 89 Intervale Street to 55 Lawrence Avenue.	14	1	4	3	02121

Street	Wd	Prec	Dist	PWI	) Zip	Street	Wd	Prec	Dist	PWD	Zip
Ferncroft Road, W.R., Public way, from 182 Corey Street to opposite 20 Kirk Street.	20	12	6	6	02132	<b>Fisher Avenue,</b> Rox., Public way, from 841 Parker Street to 83 Parker Hill Avenue. 1 - 229, 2 - 90	10	5	8	10	02120
Ferndale Street, Dor., Public way, from 119 Norfolk Street to 124 Southern Avenue.	17	5	4	7	02124	94 - 166 174 - 230	10 10	6 8	6 8	10 10	02120 02120
Fernwood Road, W.R., Public way, from 295 La Grange Street to 32 Landseer Street.	20	14	6	10	02132	<ul><li>Fisher Road, W.R., Private way, from opposite 111 Grove Street to northeasterly.</li><li>Fiske Terrace, Bri., Public way, from 18</li></ul>	20	3	6	6	02132
<b>Ferrin Street,</b> Chsn., Public way, from 108 Bunker Hill Street to approximately 445	20	14	0	10	02152	Brainerd Road to the Boston and Brookline Boundary Line.	21	5	9	4	02134
feet southeasterly and after an interval, from a point approximately 140 feet northwest of Lowney Way to Lowney						<b>Fiske's Wharf</b> , B.P., Private way, from 455 Commercial Street to northeasterly.	3	2	1	1	02109
Way.	2	2/4	1	1	02129	Fitzgerald Expressway, B.P. Note; see John F. Fitzgerald Expressway.					
<b>Ferrin Way</b> , Chsn., Public way, from 75 Ferrin Street to Hickory Avenue at the rear of 86 Bunker Hill Street.	2	4	1	1	02129	Flagship Avenue, Chsn., Public way, from 197 Eight Street to approximately 555 feet southwesterly and southeasterly.	2	2	1	1	02129
Fessenden Street, Dor., Public way, from 1294 Blue Hill Avenue to 557 Norfolk Street.	18	2	4	7	02126	*Flaherty Way, S.B., Private way, from 59 B Street to 200 D Street. 14 - 74	6	1	2	5	02127
<b>*Fidelis Way</b> , Bri., Private way, from 1542 Commonwealth Avenue to 135 Washington						111 - 175	6	2	$\frac{2}{2}$	5	02127
Street. Odd	21	9	9	4	02135	Flavia Street, Dor., Public way, from 71 Chickatawbut Street to 73 Oakton Avenue.	16	9	3	7	02122
Even Fid Kennedy Avenue, S.B., Private way,	21	10	9	4	02135	Fleet Street, B.P., Public way, from 252 Commercial Street to 361 Hanover Street. 1 - 7	3	3	1	1	02113
from Dolphin Way to approximately 2,450 feet westerly.	6	1	2	5	02210	2 - 32, 9 - 29 31 - 61, 34 - 66	33	1 1	1 1	1 1	02113 02109
<b>Field's Corner</b> , Dor., at the junction of Adams Street and Dorchester Avenue.	15	6/9	3	3/7	02122	*Fleet Street, H.P., Private way, from 55 Milton Street to 166 Readville Street.	18	20	5	8	02136
<b>*Field's Court,</b> Dor., Private way, from 65 Willow Court to northeasterly.	7	8	2	3	02125	Fletcher Street, W.R., Public way, from 81 Montclair Avenue to 909 South Street.					
<b>Fieldmont Street,</b> H.P., Public way, from opposite 130 Bradlee Street to approximately 150 feet southeasterly.	18	8	5	8	02136	1 - 129, 2 - 106 110 - 130	20 20	1 6	5 6	2 2	02131 02131
*Field Sparrow Way, W.R., Private way, from West Main Street to West Main	10	0	5	0	02130	*Flint Place, S.B., Private way, from 124 Marine Road to northerly.	7	1	2	5	02127
Street. Fifield Street, Dor., Public way, from 12	14	8	4	7	02126	<b>Flint Street,</b> Dor., Public way, from 434 Norfolk Street to approximately 416 feet southeasterly at the M.B.T.A. Railroad.	14	5	4	7	02126
Church Street to 7 Winter Street. Fifth Avenue, Chsn., Public way, from	15	4	3	3	02122	Flood Square, S.B., at the junction of East Broadway, Emerson Street and I Street.	6	4/5	2	5	02127
opposite 114 Sixteenth Street to 6 Thirteenth Street.	2	2	1	1	02129	*Floral Place, H.P., Private way, from 43 Williams Avenue to southwesterly.	18	18	5	8	02136
<b>Fifth Street,</b> Chsn., Public way, from 93 Chelsea Street to First Avenue.	2	2	1	1	02129	Florence Street, W.R., from 415 Hyde Park Avenue to the M.B.T.A. Railroad and after					
*Filomena Road, W.R., Private way, from 19 Hayes Road to approximately 215 feet northeasterly.	20	2	5	6	02131	an interval, from 179 Brown Avenue at 2 Blakemore Street to opposite 79 Poplar Street. Public way, from 179 Brown Avenue at 2					
<b>First Avenue,</b> Chsn., from Fifth Street to Sixteenth Street. Public way, from Fifth Street to Thirteenth						Blakemore Street to opposite 79 Poplar Street. *Private way, from 415 Hyde Park Avenue					
Street. Private way, from Thirteenth Street to Sixteenth Street.	2	2	1	1	02129	to the M.B.T.A. Railroad. 1 - 49, 2 - 52, 201 - 231 60 - 220, 63 - 195	19 19	10 13	5 5	2 2	02131 02131
<b>Firth Road,</b> W.R., Public way, from opposite 137 Florence Street to 4140	-	-	-	-	=/	From Hyde Park Avenue to the M.B.T.A. Railroad.	19	12	6	2	02131
Washington Street. <b>Fish Lane,</b> S.B., Private way, from 535 East	19	13	5	2	02131	Florian Street, W.R., Public way, from 398 Hyde Park Avenue to 25 Southbourne Boad					
Third Street to southerly.	6	5	2	5	02127	Road. 7 - 75 79 - 99	19 19	12 12	6 6	2 2	02131 02131
						1					

<ul> <li>1 - 31, 2 - 32 34 - 180, 81 - 245 35 - 79 250 - 300, 255 - 399 At Franklin Park, east side.</li> <li>Forest Hills Entrance Drive, W.R., from the junction of Forest Hills Street and Morton Street to the Jewish War Veterans Drive.</li> <li>Note; this is a park road, under the care control and custody of the Boston Parks and Recreation Department.</li> <li>*Forestvale Road, H.P., Private way, from opposite 9 Lawton Street to 247 Neponse Valley Parkway.</li> <li>Forsyth Park, Rox., from 114 Fenway to 175 Hemenway Street.</li> <li>Note; this is a park road, under the care control and custody of the Boston Parks and Recreation Department.</li> <li>Forsyth Street, Rox., Public way, from 204 Hemenway Street to approximately 1,000 feet south of 416 Huntington Avenue. Odd Even</li> <li>Forsyth Way, Rox., from Fenway at the rear of 465 Huntington Avenue to near 409 Huntington Avenue.</li> <li>Note; this is a park road, under the care control and custody of the Boston Parks and Recreation Department.</li> <li>Forsyth Way, Rox., from Fenway at the rear of 465 Huntington Avenue to near 409 Huntington Avenue.</li> <li>Note; this is a park road, under the care control and custody of the Boston Parks and Recreation Department.</li> </ul>	13 18 4 4	5 7 6 8 7 12 20 7/9 9 8	7 6 7 9 7 7 7 7 7/8 7 7	2 2 2 2 2 2 2 2 8 8 10 10	02130 02130 02130 02130 02130 02130 02130 02130 02136 02115 02115
<ul> <li>Forest Hills Entrance Drive, W.R., from the junction of Forest Hills Street and Morton Street to the Jewish War Veterans Drive.</li> <li>Note; this is a park road, under the care control and custody of the Boston Parks and Recreation Department.</li> <li>*Forestvale Road, H.P., Private way, from opposite 9 Lawton Street to 247 Neponse Valley Parkway.</li> <li>Forsyth Park, Rox., from 114 Fenway to 175 Hemenway Street.</li> <li>Note; this is a park road, under the care control and custody of the Boston Parks and Recreation Department.</li> <li>Forsyth Street, Rox., from 114 Fenway to 175 Hemenway Street.</li> <li>Note; this is a park road, under the care control and custody of the Boston Parks and Recreation Department.</li> <li>Forsyth Street, Rox., Public way, from 204 Hemenway Street to approximately 1,000 feet south of 416 Huntington Avenue. Odd Even</li> <li>Forsyth Way, Rox., from Fenway at the rear of 465 Huntington Avenue to near 405 Huntington Avenue.</li> <li>Note; this is a park road, under the care control and custody of the Boston Parks and Recreation Department.</li> <li>Forsyth Way, Rox., from Fenway at the rear of 465 Huntington Avenue. Note; this is a park road, under the care control and custody of the Boston Parks and Recreation Department.</li> </ul>	13 18 4 4	12 20 7/9 9	7 5 7/8 7	2 8 10	02130 02136 02115 02115
<ul> <li>Morton Street to the Jewish War Veterans Drive.</li> <li>Note; this is a park road, under the care control and custody of the Boston Parks and Recreation Department.</li> <li>*Forestvale Road, H.P., Private way, from opposite 9 Lawton Street to 247 Neponse Valley Parkway.</li> <li>Forsyth Park, Rox., from 114 Fenway to 175 Hemenway Street.</li> <li>Note; this is a park road, under the care control and custody of the Boston Parks and Recreation Department.</li> <li>Forsyth Street, Rox., Public way, from 204 Hemenway Street to approximately 1,000 feet south of 416 Huntington Avenue. Odd Even</li> <li>Forsyth Way, Rox., from Fenway at the rear of 465 Huntington Avenue to near 409 Huntington Avenue. Note; this is a park road, under the care control and custody of the Boston Parks and Recreation Department.</li> <li>Forsyth Way, Rox., from Fenway at the rear of 465 Huntington Avenue to near 409 Huntington Avenue. Note; this is a park road, under the care control and custody of the Boston Parks and Recreation Department.</li> <li>Fort Avenue, Rox., Public way, from</li> </ul>	13 18 4 4	20 7/9 9	5 7/8 7	8 10 10	02136 02115 02115
<ul> <li>and Recreation Department.</li> <li>*Forestvale Road, H.P., Private way, from opposite 9 Lawton Street to 247 Neponser Valley Parkway.</li> <li>Forsyth Park, Rox., from 114 Fenway to 175 Hemenway Street.</li> <li>Note; this is a park road, under the care control and custody of the Boston Parks and Recreation Department.</li> <li>Forsyth Street, Rox., Public way, from 204 Hemenway Street to approximately 1,000 feet south of 416 Huntington Avenue. Odd Even</li> <li>Forsyth Way, Rox., from Fenway at the rear of 465 Huntington Avenue to near 405 Huntington Avenue. Note; this is a park road, under the care control and custody of the Boston Parks and Recreation Department.</li> <li>Forsyth Way, Rox., from Fenway at the rear of 465 Huntington Avenue. Note; this is a park road, under the care control and custody of the Boston Parks and Recreation Department.</li> <li>Fort Avenue, Rox., Public way, from</li> </ul>	13 18 4 4	20 7/9 9	5 7/8 7	8 10 10	02136 02115 02115
<ul> <li>opposite 9 Lawton Street to 247 Neponser Valley Parkway.</li> <li>Forsyth Park, Rox., from 114 Fenway to 175 Hemenway Street.</li> <li>Note; this is a park road, under the care control and custody of the Boston Parks and Recreation Department.</li> <li>Forsyth Street, Rox., Public way, from 204 Hemenway Street to approximately 1,000 feet south of 416 Huntington Avenue. Odd Even</li> <li>Forsyth Way, Rox., from Fenway at the rear of 465 Huntington Avenue to near 409 Huntington Avenue. Note; this is a park road, under the care control and custody of the Boston Parks and Recreation Department.</li> <li>Fort Avenue, Rox., Public way, from</li> </ul>	18 4 4	7/9 9	7/8	10 10	02115
<ul> <li>Forsyth Fark, Rox., from 114 Fellway to 175 Hemenway Street.</li> <li>Note; this is a park road, under the care control and custody of the Boston Parks and Recreation Department.</li> <li>Forsyth Street, Rox., Public way, from 204 Hemenway Street to approximately 1,000 feet south of 416 Huntington Avenue. Odd Even</li> <li>Forsyth Way, Rox., from Fenway at the rear of 465 Huntington Avenue to near 409 Huntington Avenue. Note; this is a park road, under the care control and custody of the Boston Parks and Recreation Department.</li> <li>Fort Avenue, Rox., Public way, from Fenway at the rear of Avenue, Rox., Public way, from Parks and Recreation Department.</li> </ul>	4 4 4	9	7	10	02115
<ul> <li>Note; this is a park road, under the care control and custody of the Boston Parks and Recreation Department.</li> <li>Forsyth Street, Rox., Public way, from 204 Hemenway Street to approximately 1,000 feet south of 416 Huntington Avenue. Odd Even</li> <li>Forsyth Way, Rox., from Fenway at the rear of 465 Huntington Avenue to near 409 Huntington Avenue. Note; this is a park road, under the care control and custody of the Boston Parks and Recreation Department.</li> <li>Fort Avenue, Rox., Public way, from</li> </ul>	4	9	7	10	02115
<ul> <li>Hemenway Street to approximately 1,000 feet south of 416 Huntington Avenue. Odd Even</li> <li>Forsyth Way, Rox., from Fenway at the rear of 465 Huntington Avenue to near 409 Huntington Avenue. Note; this is a park road, under the care control and custody of the Boston Parks and Recreation Department.</li> <li>Fort Avenue, Rox., Public way, from</li> </ul>	4				
<ul> <li>Even</li> <li>Forsyth Way, Rox., from Fenway at the rear of 465 Huntington Avenue to near 409 Huntington Avenue.</li> <li>Note; this is a park road, under the care control and custody of the Boston Parks and Recreation Department.</li> <li>Fort Avenue, Rox., Public way, from</li> </ul>	4				
<ul> <li>rear of 465 Huntington Avenue to near 409 Huntington Avenue.</li> <li>Note; this is a park road, under the care control and custody of the Boston Parks and Recreation Department.</li> <li>Fort Avenue, Rox., Public way, from</li> </ul>					
<ul> <li>control and custody of the Boston Parks and Recreation Department.</li> <li>Fort Avenue, Rox., Public way, from</li> </ul>					
Fort Avenue, Rox., Public way, from		9	7	10	02115
) opposite 111 Centre Street to 143 Highland Street.		1	7	10	02119
Fort Avenue Terrace, Rox., Private way from opposite 17 Fort Avenue to southwesterly.		1	7	10	02119
<b>Fossdale Road,</b> Dor., Public way, from 30 Beaumont Street to opposite 40 Elmer Road.	16	8	3	7	02124
<b>Foster Court,</b> B.P., Private way, from opposite 16 Foster Street to southeasterly.		2	1	, 1	02109
<b>Foster Street,</b> B.P., Public way, from 47 Charter Street to 474 Commercial Street.	3	2	1	1	02109
Commonwealth Avenue to opposite 83					
1 - 125 2 - 44	22 22 22	10 3 9	9 9 9	4 4 4	02135 02135 02135
147 - 319	22	8	9	4	02135
<b>Foster Terrace,</b> Bri., Private way, from 114 Foster Street to southeasterly.	22	9	9	4	02135
Z I PULLEI NUME DOI PUBLIC WAV HOLD 7/	14	8	4	7	02126 02126
	<ul> <li>Foster Street, Bri., Public way, from 2025 Commonwealth Avenue to opposite 83 Surrey Street. 1 - 125 2 - 44 50 - 134, 133 - 143 147 - 319</li> <li>Foster Terrace, Bri., Private way, from 114 Foster Street to southeasterly.</li> <li>Fottler Road, Dor., Public way, from 24 Hazleton Street to 80 Hiawatha Road. 2 - 14, 3 - 11</li> </ul>	Foster Street, Bri., Public way, from 2025         9         9         Foster Street, Bri., Public way, from 2025         1 - 125         2 - 44         22         50 - 134, 133 - 143         9         147 - 319         22         Foster Terrace, Bri., Private way, from 114         Foster Street to southeasterly.         22         Fottler Road, Dor., Public way, from 24         Hazleton Street to 80 Hiawatha Road.         2       14 - 311	Foster Street, Bri., Public way, from 2025         9       Foster Street, Bri., Public way, from 2025         9       1 - 125       22         1 - 125       22       10         2 - 44       22       3         50 - 134, 133 - 143       22       9         9       147 - 319       22       8         Foster Terrace, Bri., Private way, from 114         Foster Street to southeasterly.       22       9         0       Fottler Road, Dor., Public way, from 24       4         Hazleton Street to 80 Hiawatha Road.       2       14         2       11       14       8	<b>Foster Street,</b> Bri., Public way, from 2025         9 <b>Foster Street,</b> Bri., Public way, from 2025         9       1 - 125       22       10       9         9       2 - 44       22       3       9         9       50 - 134, 133 - 143       22       9       9         9       147 - 319       22       8       9         9 <b>Foster Terrace,</b> Bri., Private way, from 114       Foster Street to southeasterly.       22       9       9         0 <b>Fottler Road,</b> Dor., Public way, from 24       Hazleton Street to 80 Hiawatha Road.       2       14       8       4	Foster Street, Bri., Public way, from 2025         9       Foster Street, Bri., Public way, from 2025         9       1 - 125       22 10 9 4         2 - 44       22 3 9 4         50 - 134, 133 - 143       22 9 9 4         9       147 - 319       22 8 9 4         6       Foster Terrace, Bri., Private way, from 114       Foster Street to southeasterly.         0       Fottler Road, Dor., Public way, from 24       Hazleton Street to 80 Hiawatha Road.         0       2 - 14, 3 - 11       14 8 4 7

**Forest Hills Street,** W.R., Public way, from near and opposite 113 Morton Street to 3320 Washington Street. **Foundry Street,** S.B., Public way, from Dorchester Avenue opposite Gillette Park to below West Fourth Street between

Street	Wd	Prec	Dist	PWI	D Zip	Street	Wd	Prec	Dist	PWD	Zip
Dorchester Avenue and the Fort Point Channel.	6	1	2	5	02127	Road and after an interval, from near and opposite 156 Porter Street to 200 Maverick					
<b>Fountain Place,</b> B.P., Private way, from 424 Hanover Street to northwesterly.	3	1	1	1	02113	Street. <b>Note;</b> the portion of Frankfort Street, from a point approximately 300 feet southwest					
Fountain Street, Rox., Public way, from 19 Circuit Street to 38 Regent Street.	12	1	7	10	02119	of Neptune Road to Prescott Street, is under the care, control and custody of the MassDOT.					
Fourth Avenue, Chsn., Public way, from Ninth Street to 149 Thirteenth Street.	2	2	1	1	02129	1 - 91, 2 - 92 372 - 444, 373 - 455	1 1	2 10	1 1	9 9	02128 02128
<b>*Fourth Street Place,</b> S.B., Private way, from 531 East Fourth Street to southerly.	7	3	2	5	02127	Franklin Avenue, B.P., Public way, from Cornhill to 17 Court Street.	3	6	1	1	02108
<b>Fowle Street,</b> W.R., Public way, from opposite 85 Rowe Street to approximately 202 feet southeasterly at the M.B.T.A.	10	10	-	2	00101	Franklin Court, Dor., Private way, from 322 Norfolk Avenue to northeasterly.	7	9	2	7	02125
Railroad. Fowler Street, Dor., Public way, from 21	19	10	5	2	02131	<b>Franklin Garden</b> , Rox., Private way, from 194 Humboldt Avenue to southeasterly.	12	9	7	10	02120
Greenwood Street to 52 McLellan Street. 1 - 25, 2 - 102 31 - 101 Fox Street, Dor., Public way, from 53	14 14	6 2	4 4	3 3	02121 02121	<b>Franklin Hill Avenue,</b> W.R., Public way, from between 86 and 156 American Legion Highway to Harvard Street between Blue Hill Avenue and Wilbert Road.	14	9	4	7	02124
Adams Street, Doil, Fublic way, Holl 33 Adams Street to 34 Mt. Ida Road. Odd Even	15 15	3 9	3 3	3 3	02122 02122	<b>*Franklin Place,</b> W.R., Private way, from 3892 Washington Street at 6 Brookway Road to southeasterly.	19	7	6	2	02131
*Fox Point Road, Dor., Private way, from 233 Savin Hill Avenue to 401 William T. Morrissey Boulevard.	13	10	3	7	02125	<b>Franklin Square,</b> Bri., at the junction of Fern Street and Franklin Street.	22	2	9	4	02134
Francesca Street, W.R., Public way, from 101 Keith Street to 351 Vermont Street.	20	17	6	6	02132	<b>Franklin Street,</b> B.P., Public way, from India Street at the John F. Fitzgerald Expressway Surface Road to opposite 369					
<b>Francis Street,</b> Rox., Public way, from 733 Huntington Avenue to near 334 Riverway. 1 - 135, 106 - 120 2 - 52 54 - 94	4 10 10	10 3 4	8 8 8	10 10 10	02115 02115 02115	Washington Street. <b>Franklin Street</b> , Bri., Public way, from 375 Cambridge Street to 4 Braintree Street and after and interval, from 320 Lincoln Street	3	6	1	1	02110
<b>Francis B. Johnson Square,</b> B.P., at the junction of Stuart Street and Tremont Street.	3	8	2	1	02116	to 223 North Harvard Street. 1 - 81, 2 85 - 201, 204	22 22	2 1	9 9	4 4	02134 02134
Francis G. Hanlon Square, Rox., at the junction of Francis Street, Huntington						Franklin Street, Chsn., Public way, from 132 High Street to 301 Main Street.	2	6	1	1	02129
Avenue and Tremont Street. Francis J. Mitchell Bridge, Dor., from near	4/10	3/10	8	10	02115	*Franklin Street, Dor., Private way, from near 83 Walnut Street to 36 Water Street.	16	10	3	7	02122
159 Granite Avenue and crossing over the Neponset River to the Town of Milton. <b>Note;</b> this bridge, is under the care, control and custody of the D.C.R.	16	12	3	7	02124	<b>Franklin Street</b> , H.P., from 20 Dedham Street to opposite 18 Sunnyside Street. Public way, from opposite 18 Sunnyside Street to 24 Thompson Street.					
*Francis J. Murray Way, S.B., Private way, from Henry Sterling Square to Dr. Michael Galvin Way and General						<ul> <li>*Private way, from 23 Thompson Street to 20 Dedham Street.</li> <li>Franklin Terrace, H.P., Public way, from</li> </ul>	18	19	5	8	02136
Lawrence J. Logan Way. Francis Parkman Drive, W.R., from the	7	7	2	5	02127	46 Warren Avenue to approximately 332 feet northeasterly.	18	16	5	8	02136
Jamaicaway opposite 200 Pond Street to opposite 329 Perkins Street. <b>Note;</b> this is a park road, under the care,						<b>Frawley Street,</b> Rox., Public way, from 181 Hillside Street to 804 Huntington Avenue.	10	4	8	10	02115
control and custody of the D.C.R. <b>*Franclaire Drive,</b> W.R., Private way, from	19	2/3	6	2	02130	*Frazer Street, Dor., Private way, from 5 Marsh Street to 200 Milton Street.	16	12	3	7	02124
79 Cowing Street to 111 Cowing Street. <b>Franconia Street,</b> Dor., Public way, from	20	10	6	6	02132	<b>Frazer Street,</b> H.P., Public way, from 13 Reddy Avenue to 311 Wood Avenue.	18	15	5	8	02136
710 Adams Street to 60 Charlemont Street.	16	9	3	7	02122	<b>Frederick Street,</b> S.B., Public way, from 23 Lark Street to opposite 182 West Ninth Street.	7	5	2	5	02127
<b>Frankfort Street,</b> E.B., Public way, from 451 Bennington Street to approximately 335 feet southwesterly and after an interval, from a point approximately 255 feet northeast of Neptune Road to Neptune						<b>Frederick Douglass Square,</b> Rox., at the junction of Cabot Street, Hammond Street and Tremont Street.	9	3	7	10	02120

Street	Wd	Prec	Dist	PWI	D Zip	Street	Wd	Prec	Dist	PWD	Zip
Frederika Street, Dor., Public way, from 440 Gallivan Boulevard to 280 Minot Street.	16	11	3	7	02124	between Albany Street and Dorchester Avenue. <b>Note;</b> this road, is under the care, control					
*Fredonia Street, Dor., Private way, from 79 Westville Street to southeasterly.	15	5	4	3	02124	and custody of the MassDOT. <b>Frontenac Street,</b> Dor., Public way, from	8	1/2	2	5	02118
<b>Freeland Street,</b> Dor., Public way, from 63 Standard Street to approximately 151 feet northwest of Eskridge Street.	18	1	4	7	02126	<ul><li>1158 Blue Hill Avenue to 137 Lucerne Street.</li><li>Frost Avenue, Dor., Public way, from 20</li></ul>	14	13	4	7	02124
Freeman Avenue, W.R., Public way, from opposite 171 Grove Street to 5135						Boutwell Street to opposite 87 Westglow Street.	16	7	3	7	02122
Washington Street. Freeman Place, B.P., Private way, from 15	20	3	6	6	02132	*Fruean Place, Dor., Private way, from 52 Church Street to 233 Hancock Street.	14	4	3	6	02122
Beacon Street to northwesterly. Freeman Street, Dor., Public way, from 28	3	6	1	1	02108	<b>Fruit Street,</b> B.P., Public way, from 215 Charles Street to 36 North Grove Street.	3	5	8	1	02114
Charles Street to near 33 Faulkner Street. 1 - 7, 2 18 - 24	15 16	8 1	3	3 3	02122 02122	<b>Fulda Street,</b> Rox., Public way, from 6 Ellis Street to opposite 219 Highland Street.	11	2	7	10	02119
<b>Freeport Street,</b> Dor., Public way, from 1246 Dorchester Avenue to 730 William T.		-	-	-		<b>Fuller Street,</b> Bri., Public way, from 1114 Commonwealth Avenue to the Boston and Brookline Boundary Line.	21	3	9	4	02146
Morrissey Boulevard and after an interval, from opposite 944 William T. Morrissey Boulevard to 248 Neponset Avenue. <b>Note;</b> the portion of Freeport Street, from 650 William T. Morrissey Boulevard to 730 William T. Morrissey Boulevard, is under the care, control and custody of the						<b>Fuller Street</b> , Dor., Public way, from 1953 Dorchester Avenue to 972 Morton Street. 1 - 113 2 - 210 117 - 341 214 - 340	17 17 17 17	11 4 10 12	4 3 4 3	7 7 7 7	02124 02124 02124 02124 02124
MassDOT. 1 - 159, 2 - 160 162 - 508, 163 - 519 516 - 626 525 - 603	15 16 16 16	6 2 10 7	3 3 3 3	3 3/7 7 7	02122 02122 02122 02122 02122	<b>Fullerton Street,</b> B.P., from opposite 148 Brookline Avenue to the M.B.T.A. Railroad. Public way, from opposite 148 Brookline Avenue to approximately 450 feet					
<b>Freeport Way</b> , Dor., Public way, from 50 Freeport Street to approximately 440 feet northeasterly.	15	6	3	3	02122	northwesterly. Private way, from the end of the public way to the M.B.T.A. Railroad.	21	1	8	1	02215
<b>Fremont Street</b> , Dor., Public way, from opposite 1525 Blue Hill Avenue to 401 River Street.						<b>Fulton Place,</b> B.P., Public way, from 149 North Street to approximately 78 feet southeasterly.	3	1	1	1	02109
1 - 69, 50 - 72 2 - 18 24 - 48	18 18 18	4 21 2	4 5 4	7 7 7	02126 02126 02126	<b>Fulton Street,</b> B.P., Public way, from Cross Street between Commercial Street and North Street to near 3 Lewis Street.	3	1	1	1	02109
French Street, Dor., Public way, from 216 Delhi Street to 15 Violet Street.	18	2	4	7	02126	*Fulton Street, H.P., Private way, from near 10 A Street to northeast of 20 Margin					
*French Terrace, Rox., Private way, from 10 Gore Street to approximately 129 feet southwesterly.	10	5	8	10	02120	Street. <b>Furbush Road,</b> W.R., from 370 Corey Street to 819 La Grange Street.	18	18	5	8	02136
<b>Fresno Street,</b> W.R., Public way, from Alder Street at the rear of 106 Walworth Street to 111 Durnell Avenue.	20	2	5	6	02131	Public way, from 370 Corey Street to approximately 75 feet southwest of Banks Street and after an interval, from a point approximately 402 feet northeast 819 La					
Friend Street, B.P., Public way, from 111 Causeway Street to Market Street, Merrimac Street and New Chardon Street.	3	6	1	1	02114	Grange Street to 819 La Grange Street. *Private way, from a point approximately 75 feet southwest of Banks Street to a point approximately 402 feet northeast of 819 La					
Friendship Road, H.P., Public way, from 50 Belnel Road to 25 Osceola Street.	18	5	5	8	02126	Grange Street.	20	17	6	6	02132
Frontage Road, B.P., Rox., from 400 Southampton Street to West Fourth Street						<b>Furnival Road,</b> W.R., Public way, from opposite 24 Parkside Drive to 321 Pond Street.	19	2	6	2	02130



Street	Wd	Prec	Dist	PWI	D Zip	Street	Wd	Prec	Dist	PWI	D Zip
<b>G Street,</b> S.B., Public way, from 1406 Columbia Road to opposite 402 East Third Street at Dorchester Street. 1 - 41, 2 - 44 43 - 165, 46 - 166	6 7	4 3	2 2	5 5	02127 02127	Gardner Street, W.R., from 115 Spring Street to Millennium Park. Public way, from 115 Spring Street to the M.B.T.A. Railroad. *Private way, from the M.B.T.A. Railroad to					
<b>Gage Street,</b> B.P., Public way, from opposite 70 Northampton Street to Trask Street at the rear of 699 Massachusetts Avenue.	8	2	2	1	02118	Millennium Park. 1 - 289, 2 - 302 305 - 353, 318 - 350	20 20	5 17	6 6	6 6	02132 02132
<b>Gainsborough Street</b> , B.P., Rox., Public way, from 120 Hemenway Street to approximately 215 feet southeast of St. Botolph Street at the						*Gardner Terrace, Bri., Private way, from 89 Gardner Street to approximately 201 feet southwesterly.	21	3	9	4	02134
<ul> <li>M.B.T.A. Railroad.</li> <li>Gallivan Boulevard, Dor., from opposite 981 Morton Street to 415 Neponset Avenue near Neponset Circle.</li> <li>Note; this boulevard, is under the care,</li> </ul>	4	8	7	10	02115	Garfield Avenue, H.P., Public way, from Cranmore Road at 127 Needham Road to 830 Truman Parkway. 2 - 38, 15 - 41 51 - 227, 52 - 270	18 18	18 17	5 5	8 8	02136 02136
control and custody of the MassDOT. 1 - 121, 2 - 80 84 - 306, 123 - 281 299 - 497, 310 - 500 503 - 815 512 - 710 200	17 17 16 16 16	12 4 11 12 9	3 3 3 3 3	7 7 7 7 7	02124 02124 02124 02124 02124	<ul> <li>Garner Road, Dor., from 472 Ashmont Street to 35 Auriga Street.</li> <li>Public way, from 472 Ashmont Street to approximately 432 feet northwest of 24 Westglow Street.</li> <li>*Private way, from the end of the public way</li> </ul>					
712 - 720 726 - 816	16 16 1	9 10	3 3	7 7	02122 02122	to 35 Auriga Street. <b>Garnet Road,</b> W.R., Public way, from 28 Farmington Road to 545 Weld Street.	16 20	7 20	3 6	7	02122 02132
<ul><li>Gallups Island, Boston Harbor.</li><li>Galty Avenue, Dor., Public way, from 60 Mercier Avenue to approximately 63 feet southeast of 26 Barna Road.</li></ul>	1 17	4	3	7	02124	<ul> <li>Garrison Street, B.P., Public way, from 118</li> <li>Huntington Avenue to approximately 102 feet southeast of 56 St. Botolph Street.</li> </ul>	20	20	2	1	02132
Gannett Street, Rox., Public way, from 22 Gaston Street to opposite 18 Holborn Street.	12	6	7	10	02121	Garth Road, W.R., Public way, from 135 Corey Street to opposite 113 Willow Street.	20	18	6	6	02132
<b>Garden Court Street,</b> B.P., Public way, from 7 Fleet Street to 3 North Square.	2	2	1	1	00110	Gartland Street, W.R., Public way, from Dungarven Road to 3464 Washington Street.	11	7	6	2	02130
Odd Even Corden Street, P.B. Public way, from 240	3 3	3 1	1 1	1 1	02113 02113	*Gary Street, Rox., Private way, from 746 Shawmut Avenue to 2167 Washington Street.	9	4	7	8	02119
<ul> <li>Garden Street, B.P., Public way, from 240 Cambridge Street to 63 Myrtle Street.</li> <li>*Garden Street Arch, B.P., Private way, from</li> </ul>	5	4	8	1	02114	Gaston Square, Rox., at the junction of Boylston Street and Charlesgate West.	5	2	8	1/10	02215
19 Garden Street to westerly. Gardena Street, Bri., from 248 Market Street	5	4	8	1	02114	Gaston Street, Rox., Public way, from 327 Blue Hill Avenue to 524 Warren Street. 1 - 27	12	2	7	3	02121
to southeast of 61 Dustin Street. Public way, from 248 Market Street to 60 Dustin Street.						2 - 48, 31 - 47 Gates Street, S.B., Public way, from 156	12	6	7	3	02121
*Private way, from 61 Dustin Street to southeasterly.	22		0		00105	Dorchester Street to 314 East Eighth Street. Galvin Way, S.B.	7	4	2	5	02127
1 - 99, 2 - 100 Southeast of Dustin Street.	22 21	6 6	9 9	4 4	02135 02135	Note; see Dr. Michael Galvin Way. Gay Street, Rox., Public way, from opposite					
Gardenside Street, W.R., Public way, from 152 Brown Avenue to opposite 80 Sherwood Street.	19	10	5	6	02131	55 Malcolm X Boulevard to between 149 and 205 Roxbury Street.	9	5	7	10	02119
Gardner Place, S.B., Private way, from 170 West Broadway to northeasterly.	6	1	2	5	02127	Gay Head Street, Rox., Public way, from 333 Centre Street to opposite 83 Minden Street.	10	6	6	2	02130
*Gardner Place, W.R., Private way, from 131 Gardner Street to northeasterly.	20	5	6	6	02132	<b>Gayland Street,</b> Rox., Public way, from opposite 14 Judson Street to 90 West Cottage Street.	13	1	7	3	02125
<b>Gardner Street</b> , B.P., Bri., Public way, from 278 Babcock Street to 84 Harvard Avenue. 1 - 53, 2 - 98	21	4	9	4	02134	<b>Gaylord Street,</b> Dor., Public way, from opposite 21 Chamberlain Street to 369 Washington Street.	17	1	4	3	02124
64 - 174, 104 - 180 Gardner Street, Rox., Public way, from 45	21	3	9	4	02134	*Gem Avenue, Bri., Private way, from 109 Academy Hill Road to northwesterly.	22	9	9	4	02135
Centre Street to 288 Roxbury Street. Odd Even	9 11	5 1	7 7	10 10	02119 02119	Gene Street, Dor., Public way, from 48 Belden Street to opposite 29 Humphreys Street.	7	10	7	3	02125
						I					

Street	Wd	Prec	Dist	PWI	) Zip	Street	Wd	Prec	Dist	PW	D Zip
General Casimir Pulaski Skyway, Dor., Rox., S.B., from its connection with the John F. Fitzgerald Expressway in the vicinity of Massachusetts Avenue and Southampton Street to its connection with the Sargent						<ul><li>Public way, from 23 Willers Street to approximately 95 feet southeasterly.</li><li>*Private way, from the end of the public way to opposite 50 Dedham Parkway.</li></ul>	18	23	5	6	02136
William G. Walsh Memorial Expressway at Neponset Circle. <b>Note;</b> this skyway, is under the care, control and custody of the MassDOT.						Georgetowne Place, H.P., W.R., Private way, from near 681 Georgetowne Drive to southwesterly.	18	23	5	6	02136
<b>General Casimir Pulaski Square,</b> S.B., at the junction of Al Zwiercan Way and Boston Street.	7	8	2	5	02127	Georgia Street, Rox., Public way, from 455 Blue Hill Avenue to 62 Elm Hill Avenue. 1 - 95, 70 - 96 2 - 68	12 12	2 7	7 7	10 3	02121 02121
<b>General Heath Square,</b> Rox., at the junction of Heath Street, New Heath Street, Parker Street and Wensley Street.	10	7	6	10	02130	<b>Geraghty Terrace,</b> H.P., Public way, from 208 Wood Avenue to approximately 199 feet northeasterly.	18	6	5	8	02136
General Jozef Pilsudski Way, S.B., Public way, from James O'Neill Street to Reverend Richard A. Burke Street.	7	6	2	5	02127	<b>Gerald Road,</b> Bri., Public way, from 2039 Commonwealth Avenue to opposite 56 Greycliff Road.	22	8	9	4	02135
General Lawrence J. Logan Way, S.B., Public way, from opposite 32 General William H. Devine Way to near 391 Old						Gerard Street, Rox., Public way, from 34 Howard Street to 875 Massachusetts Avenue. 1 - 157	8	3	7	10	02119
Colony Avenue.	7	7	2	5	02127	2 - 130 140 - 158	8 8	6 5	7 7	10 10	02119 02119
General William H. Devine Way, S.B., Public way, from 622 Dorchester Avenue to 345 Old Colony Avenue.						<b>Germania Street,</b> W.R., Public way, from 207 Boylston Street to 22 Brookside Avenue.	11	6	6	2	02130
Odd Even	7 7	6 7	2 2	5 5	02127 02127	Gerrish Street, Bri., Public way, from opposite 62 Brooks Street to approximately					
Geneva Avenue, Dor., Rox., Public way, from 476 Blue Hill Avenue to 213 Park Street.						820 feet northwesterly. Gertrude Road, W.R., Public way, from 275	22	11	9	4	02135
1 - 111 2 - 232 135 - 295	14 14 14	3 1 4	4 4 4	3 3 3	02121 02121 02121	Park Street to opposite 117 Wren Street.	20	14	6	6	02132
236 - 294	14	2	4	3	02121	<b>Gibson Street,</b> Dor., from 1568 Dorchester Avenue to Sturtevant Street between					
300 - 394, 305 - 429 414 - 490	15 15	5 8	4 3	3 3	02122 02122	Christopher Street and Parkman Street.					
433 - 489	17	2	4	3	02122	Public way, from 1568 Dorchester Avenue to .329 Adams Street.					
491 - 531, 492 - 536	16	1	3	7/3	02122	*Private way, from 326 Adams Street to Sturtevant Street between Christopher Street					
*Geneva Street, E.B., Private way, from 254 Maverick Street to northeast of 168 Gove						and Parkman Street.					
Street.	1	2	1	9	02128	1 - 79, 2 - 78 83 - 101, 84 - 100	16 16	1 2	3 3	7 7	02122 02122
George Street, H.P., Public way, from 21 Joyce Road to 829 River Street.	18	6	5	8	02126	<b>*Gifford Place,</b> S.B., Private way, from 16 Ward Street to northeasterly.	7	6	2	5	02127
George Street, Rox., Public way, from 152 Hampden Street to 50 Shirley Street. 1 - 75, 2 - 80	8	3	7	10	02119	Gilday Street, B.P. Note; see Father Francis J. Gilday Street.					
77 - 141, 82 - 122 124 - 146	8 8	5 6	, 7 7	10 10 10	02119 02119 02119	*Gillespie's Lane, Dor., Private way, from 500 River Street to the M.B.T.A. Railroad.	18	1	4	8	02126
George R. Visconti Road, E.B., Public way, from near 184 Bremen Street to near 177 London Street.						Gillette Park, S.B., Private way, from Dorchester Avenue between the Fort Point Channel and West Second Street opposite					
<b>Note;</b> this road, runs parallel with the northerly side of the State Highway.						Foundry Street to southeasterly. Gilman Street, W.R., Public way, from 914	6	1	2	5	02127
<b>Note;</b> the portion of George R. Visconti Road, from London Street to Paris Street, is under the care, control and custody of the						Canterbury Street to 73 Mt. Calvary Road.	18	7	5	2	02131
MassDOT.	1	4	1	9	02128	<b>Gilmer Street,</b> Dor., Public way, from 96 Wellington Hill Street to 62 Westmore Road.	14	8	4	7	02126
George A. Wilson Square, Bri., at the junction of Academy Hill Road and Chestnut Hill Avenue.		0 15	-		0010-	Gilmore Bridge, Chsn., Cambridge. Note; see John F. Gilmore Bridge.					
Note; also know as Brighton Square. Georges Island, Boston Harbor.	22 1	3/9	9	4	02135	<b>Gilmore Terrace,</b> W.R., Public way, from 221 Park Street to approximately 200 feet southwesterly.	20	11	6	6	02132
<b>Georgetowne Drive,</b> H.P., W.R., from opposite 50 Dedham Parkway to 23 Willers Street.						<b>Ginita Street,</b> Dor., Public way, from 373 Centre Street to approximately 171 feet southeasterly.	16	5	3	7	02122


Street	Wd	Prec	Dist	PW	D Zip	Street	Wd	Prec	Dist	PWI	O Zip
<b>Glade Avenue,</b> W.R., Public way, from 79 Glen Road to approximately 358 feet southwesterly.	11	7	6	2	02130	<b>Glenham Street,</b> W.R., Public way, from opposite 741 La Grange Street to 914 Veterans of Foreign Wars Parkway at 543 Baker Street.	20	17	6	6	02132
<b>Gladeside Avenue,</b> Dor., Public way, from 349 River Street to approximately 85 feet northeast of Donwood Terrace.						<b>Glenhaven Road,</b> W.R., Public way, from 2335 Centre Street to 18 Joyce Kilmer Road.	20	16	6	6	02132
1 - 111, 2 - 18 24 - 112	18 18	4 1	4 4	7 7	02126 02126	<b>Glenhill Road,</b> Dor., Public way, from 35 Tiverton Road to approximately 375 feet	10	1	4	7	02126
<b>Gladeside Terrace,</b> Dor., Public way, from near 68 Gladeside Avenue to approximately 152 feet westerly.	18	1	4	7	02126	southwest of 25 Doone Avenue. <b>Glenley Terrace,</b> Bri., Public way, from 60 Brayton Road to approximately 525 feet	18	1	4	7	02126
<b>Gladstone Street</b> , E.B., from 10 Walley Street to near and opposite 440 William F. McClellan Highway.						westerly. Glenmont Road, Bri., Public way, from 143	22	4	9	4	02135
Public way, from 10 Walley Street to approximately 508 feet northwest of Breed Street.						Foster Street to 181 Lake Street. 1 - 23 2 - 70, 27 - 69	22 22	9 8	9 9	4 4	02135 02135
Private way, from the end of the public way to near and opposite 440 William F. McClellan Highway.	1	13	1	9	02128	*Glenmore Street, Dor., Private way, from 18 Groveland Street to 5 Standard Street.	18	1	4	7	02126
<b>Gleason Street</b> , Dor., Public way, from opposite 15 Bradshaw Street to opposite 152 Harvard Street.	14	2	4	3	02121	Glenrose Road, Dor., Public way, from 519 Adams Street to 55 St. Marks Road.	16	4	3	7	02124
Glen Lane, W.R., from near and opposite 640 Blue Hill Avenue to 91 Glen Road.	14	2	4	5	02121	<b>Glenside Avenue,</b> W.R., Public way, from 65 Glen Road to approximately 355 feet southwesterly.	11	7	6	2	02130
<b>Note;</b> this lane, is within Franklin Park, it is under the care, control and custody of the Boston Parks and Recreation Department.	12	7	7	2	02130	<b>Glenvale Terrace,</b> W.R., Public way, from opposite 9 Chestnut Square to 239 Lamartine Street.	19	4	6	2	02130
<b>Glen Road,</b> W.R., Public way, from Glen Lane within Franklin Park to 3346 Washington Street.	11	7	6	2	02130	<b>Glenville Avenue</b> , Bri., Public way, from 114 Allston Street to 179 Harvard Avenue. 1 - 33, 2 - 36	21	5	9	4	02134
Glen Street, Dor., Public way, from 34 Glendale Street to 19 Trull Street.	15	1	3	3	02125	37 - 137, 38 - 132 *Glenville Terrace, Bri., Private way, from	21	7	9	4	02134
<b>Glenarm Street,</b> Dor., Public way, from 408 Seaver Street to 139 Washington Street. 1 - 35, 26 - 34	14	6	4	3	02121	176 Harvard Avenue to approximately 219 feet northeasterly. <b>Glenway Street,</b> Dor., Public way, from	21	5	9	4	02134
2 - 22 Glenburne Street, Rox., Public way, from 10	14	4	4	3	02121	between 640 and 682 Blue Hill Avenue to opposite 140 Harvard Street. 1 - 127, 48 - 70	14	6	4	3	02121
Holborn Street to approximately 230 feet northeasterly.	12	6	7	10	02121	2 - 44 74 - 194, 131 - 195	14 14	3 2	4 4	3 3	02121 02121
<b>Glenburnie Road,</b> W.R., Public way, from opposite 7 Burnside Avenue to 35 Cerdan Avenue.	20	6	6	6	02131	<b>Glenwood Avenue</b> , H.P., Public way, from 111 Washington Street to 858 Truman Parkway and after an interval, from Glenwood Avenue					
<b>Glencliff Road,</b> W.R., Public way, from 37 Dale Street to 496 Poplar Street.	18	22	5	8	02131	Footway at the Neponset River Reservation to approximately 150 feet northwest of Winter Street at the M.B.T.A. Railroad.					
<b>Glencoe Street,</b> Bri., Public way, from 182 North Beacon Street to approximately 175 feet southwest of 31 Elmira Street.						1 - 115, 2 - 120 127 - 155, 132 - 148	18 18	18 17	5 5	8 8	02136 02136
1 - 75, 2 - 76 79 - 91, 80 - 92	22 22	6 3	9 9	4 4	02135 02135	<b>Glenwood Avenue Footway,</b> H.P., Public way, from 54 Glenwood Avenue at the Neponset River Reservation to opposite 858 Truman					
<b>Glendale Street,</b> Dor., Public way, from 78 Bird Street to 61 Hancock Street.	15	1	3	3	02125	Parkway. Glide Street, Dor., Public way, from 99 Minot	18	18	5	8	02136
<b>Glendon Street,</b> E.B., Public way, from near 255 Condor Street to 280 East Eagle Street.	1	9	1	9	02128	Street to 51 Oakton Avenue. *Glines Avenue, W.R., Private way, from 64	16	9	3	7	02122
Glendower Road, W.R., Public way, from 314 Kittredge Street to 485 Poplar Street.	18	10	5	6	02131	School Street to southwesterly.	11	5	7	2	02119
Glenellen Road, W.R., Public way, from 8						<b>Gloria Road,</b> W.R., Public way, from 1652 Centre Street to approximately 372 feet southeasterly.	20	7	6	2	02132
Glenhaven Road, W.R., Public Way, Irom 8 Glenhaven Road to 185 Stimson Street. 1 - 55, 4 - 78 80 - 220, 85 - 215	20 20	16 15	6 6	6 6	02132 02132	<b>Gloucester Street,</b> B.P., from Back Street to 885 Boylston Street. Public way, from 401 Beacon Street to 885 Boylston Street.					

Street	Wd	Prec	Dist	PWD	) Zip	Street	Wd	Prec	Dist	PWI	D Zip
*Private way, from Back Street to 401 Beacon Street.						*Private way, from the end of the public way to northwesterly.	18	12	5	8	02136
1 - 51 2 - 52	5 5	8 9	8 8	1 1	02115 02115	*Gordon Place, Dor., Private way, from near 32 Leonard Street to northwesterly.	15	6	3	3	02122
<b>Glover Court,</b> S.B., Public way, from 35 Woodward Street to approximately 189 feet southwesterly.	7	6	2	5	02127	Gordon Street, Bri., Public way, from 1427 Commonwealth Avenue to 58 North Beacon Street.					
<b>*Glover Place,</b> Dor., Private way, from 64 Church Street to northeasterly.	15	4	3	3	02122	1 - 47, 2 - 44 48 - 98 51 - 107	21 21 21	6 7 9	9 9 9	4 4 4	02134 02134 02135
*Goddard Street, Bri., Private way, from 24 Seattle Street to approximately 127 feet southwesterly.	22	1	9	4	02134	<b>Gordon Street,</b> W.R., Public way, from near and opposite 500 Amory Street to Elm Street	21	9	9	4	02155
<b>Goethe Street,</b> W.R., Public way, from 10 Schiller Road to Boston and Dedham Boundary Line.	20	15	6	6	02132	at 2 Everett Street. <b>Gore Street,</b> Rox., Public way, from 716 Parker Street to 30 Terrace Street.	19 10	6 5	6 8	2 10	02130 02120
Goff Street, H.P., from 5 Asheville Road to 141 Sherrin Street.	20	15	0	0	02132	Gorham Street, Bri., Public way, from opposite 42 Brainerd Road to 1284					
Public way, from 141 Sherrin Street to 50 Lodgehill Road. *Private way, from 50 Lodgehill Road to 5						Commonwealth Avenue. *Gould Street, Bri., Private way, from 99 Litchfield Street to Telford Street.	21	5	9	4	02134
Asheville Road. Gold Street, S.B., Public way, from 137	18	22	5	8	02136	1 - 10 11 - 20	22 22	2 5	9 9	4 4	02135 02135
Dorchester Street to D Street and after an interval, from B Street to the South Boston Bypass Road.						<b>Gould Street</b> , W.R., from 59 Belle Avenue to 276 Spring Street. Public way, from 276 Spring Street to					
1 - 53, 2 - 50 151 - 239, 152 - 238 241 - 287, 244 - 286	6 6 7	1 3 4	2 2 2	5 5 5	02127 02127 02127	approximately 152 feet southeast of Laurie Avenue. *Private way, from the end of the public way					
<b>*Goldsmith Place,</b> W.R., Private way, from 526 Centre Street to southeasterly.	19	4	6	2	02130	to 59 Belle Avenue. Gouldville Terrace, Dor., Public way, from	20	16	6	6	02132
<b>Goldsmith Street,</b> W.R., Public way, from 828 Centre Street to between 47 and 60 St. Joseph Street.						opposite 92 Brook Avenue to approximately 235 feet southwesterly.	13	1	1	3	02125
1 - 13, 2 - 46 45 - 51, 48 - 50	19 11	9 9	6 6	2 2	02130 02130	Gove Street, E.B., Public way, from 89 Meridian Street to Reverend Anthony Ciao Footway and from Reverend Anthony Ciao					
<b>Goodale Road,</b> Dor., Public way, from between 1215 and 1243 Blue Hill Avenue to 131 Wellington Hill Street.	14	14	4	7	02126	Footway to approximately 80 feet southeast of Geneva Street. 1 - 47, 2 - 66	1	4	1	9 9	02128
<b>Goodenough Street</b> , Bri., Public way, from 290 North Beacon Street to approximately						51 - 63 67 - 199, 68 - 200 <b>Governor Eustis Square,</b> Rox., at the junction	1 1	3 2	1 1	9 9	02128 02128
297 feet southeast of 5 Barker Street. 1 - 43 2 - 108, 53 - 105	22 22	11 12	9 9	4 4	02135 02135	of Eustis Street and Harrison Avenue. Governor Shirley Square, Rox., at the	8	4	7	10	02119
Goodrich Road, W.R., Public way, from 579 Centre Street to approximately 492 feet						junction of Dudley Street, Dunmore Street and Hampden Street.	8	7	7	10	02119
northwesterly. Goodridge Alley, B.P., Private way, from 39	19	5	6	2	02130	*Grace Court, S.B., Private way, from 788 East Third Street to northerly.	6	7	2	5	02127
Charter Street to northeasterly. Goodridge Court, B.P., Private way, from	3	2	1	1	02113	<b>Grace Street,</b> Dor., Public way, from 18 Roslin Street to 15 Walton Street.	17	9	4	7	02124
Goodridge Alley to northwesterly. Goodway Road, W.R., Public way, from 87	3	2	1	1	02113	<b>Grafton Street,</b> Dor., Public way, from 22 Buttonwood Street to 908 Dorchester Avenue.	13	7	3	3	02125
Bourne Street to 99 Florian Street. *Goodwin Court, S.B., Private way, from 36	19	12	6	2	02130	*Graham Court, Dor., Private way, from Enterprise Street at the rear of 68 Willow	-	0	2	2	02125
Ward Street at Preble Street to northeasterly. Goodwin Place, B.P., Private way, from 73	7	6	2	5	02127	Court to northwesterly. Graham Terrace, W.R., Public way, from 20	7	8	2	3	02125
Revere Street to northerly.	5	4	8	1	02114	Maple Street to approximately 198 feet southwesterly. Grampian Way, Dor., Public way, from 144	20	18	6	6	02132
<b>Gordon Avenue</b> , H.P., from near 1319 River Street to northwesterly. Public way, from near 1319 River Street to						Granada Avenue, W.R., Public way, from 144	13	10	3	3	02125
approximately 140 feet northwest of Horton Street.						opposite 39 Ethel Street to 181 Metropolitan Avenue.	18	10	5	6	02131

Street	Wd	Prec	Dist	PW	D Zip	Street	Wd	Prec	Dist	PW	D Zip
<b>Granada Park</b> , W.R., Public way, from 46 School Street to approximately 438 feet southwesterly.	11	5	7	2	02119	2 - 56 21 - 57 61 - 91, 64 - 98	2 2 2	3 5 4	1 1 1	1 1 1	02129 02129 02129
<b>Granby Street,</b> B.P., Public way, from Back Street to 675 Commonwealth Avenue. Odd Even	5 21	10 2	8 8	1 1	02215 02215	<b>Green Street,</b> W.R., Public way, from 640 Centre Street to 3345 Washington Street. 1 - 141, 2 - 140 147 - 217 154 - 210	19 11 11	6 7 6	6 6 6	2 2 2	02130 02130 02130
<b>Grandview Street,</b> W.R., Public way, from 465 Beech Street to approximately 450 feet southwesterly.	18	11	5	6	02131	<b>Greenbaum Street,</b> S.B., Public way, from Dorchester Avenue opposite 1 West Broadway to opposite 71 Foundry Street.	6	1	2	5	02127
<b>Granfield Avenue,</b> W.R., Public way, from Fawndale Road to opposite 4085 Washington Street.	19	13	5	2	02131	Greenbrier Street, Dor., Public way, from near 23 Bowdoin Street to opposite 388 Park	0	1	2	5	02127
Granger Street, Dor., Public way, from 35 Clayton Street to opposite 31 Duncan Street. Odd Even	15 15	8 6	3 3	3 3	02122 02122	Street. 1 - 29, 2 - 28 33 - 67 34 - 90 75 - 117, 92 - 114	15 17 17 17	5 1 2 3	4 4 4 4	3 3 3 3	02124 02124 02124 02124 02124
<b>Granite Avenue</b> , Dor., Public way, from 497 Gallivan Boulevard to the Boston and Milton Boundary Line.						Greenbrook Road, H.P., Public way, from 22 Austin Street to 8 Chestnut Street.	18	12	5	2	02136
<b>Note;</b> the portion of Granite Avenue, from a Milton Street to the Boston and Milton Boundary Line, is under the care, control and custody of the MassDOT.			_			<b>Greendale Road,</b> Dor., Public way, from 22 Courtland Road to opposite 159 Wellington Hill Street and at the rear of 663 Morton Street.	14	14	4	7	02126
1 - 165, 2 - 172 At the Neponset River.	16 17	12 13	3 3	7 7	02124 02124	Greenfield Road, Dor., Public way, from 627 Cummins Highway at Weybosset Street to					
*Grant Place, Dor., Private way, from 1069 Washington Street to northwesterly.	17	4	3	7	02124	Greenfield Road Footway at and under the M.B.T.A. Railroad. 57 - 145	18	21	5	8	02126
*Grant Place, H.P., Private way, from 1231 Hyde Park Avenue to Providence Street.	18	13	5	8	02136	62 - 86 92 - 210, 149 - 207	18 18	5 6	5 5	8 8	02126 02126
*Grant Road, Dor., Private way, from 49 Rosseter Street to southwesterly.	14	4	4	3	02121	Greenfield Road Footway, Dor., Public way, from opposite 57 Greenfield Road to 129					
<b>Grant Street,</b> Dor., Public way, from 31 Crescent Avenue to 20 Harbor View Street.	13	7	3	3	02125	Hollingsworth Street. <b>Note;</b> this street, runs parallel, with the private portion of Rector Road, as it exits,					
*Grant's Court, Chsn., Private way, from 19 North Mead Street to southeasterly.	2	5	1	1	02129	from under the tracks of the M.B.T.A. Railroad to Hollingsworth Street.	18	4	4	8	02126
<b>Grantley Street,</b> H.P., Public way, from 1434 Hyde Park Avenue to the Neponset River Reservation.	18	18	5	2	02136	<b>Greenhalge Street,</b> Dor., Public way, from 764 Columbia Road to 47 Roseclair Street.	7	9	2	3	02125
<b>Granville Street,</b> Dor., Public way, from opposite 472 Gallivan Boulevard to 80 Milton Street.	16	11	3	7	02124	Greenheys Street, Dor., Public way, from 233 Magnolia Street to opposite 21 Mascoma Street.	14	1	4	3	02121
Grassmere Road, H.P., Public way, from 73 Deforest Street to 60 Hallron Street.	18	22	5	8	02124	<b>Green Hill Street</b> , Dor., from 40 Mill Street to easterly. Public way, from 40 Mill Street to 14 Blanche					
Gravel Lane, Chsn., Private way, from 25 Harvard Square to 18 Main Street.	2	1	1	1	02130	Street. *Private way, from 14 Blanche Street to					
Gray Street, B.P., Public way, from 40 Berkeley Street to 35 Clarendon Street.	5	1	2	1	02129	easterly. <b>Greenley Place,</b> W.R., Public way, from 190 Green Street to approximately 346 feet	16	2	3	7	02122
Grayfield Avenue, W.R., Public way, from 206 Corey Street to opposite 182 Mt. Vernon						*Greenmount Place, Dor., Private way, from	11	6	6	2	02130
Street. Grayson Street, Dor., Public way, from	20	12	6	6	02132	16 Greenmount Street to southwesterly.	15	4	3	3	02125
between 607 and 625 Gallivan Boulevard to 176 Milton Street.	16	12	3	7	02124	<b>Greenmount Street,</b> Dor., Public way, from 1187 Dorchester Avenue to 152 Pleasant Street.	15	4	3	3	02125
<b>Greaton Road</b> , W.R., Public way, from 1721 Centre Street to 528 Weld Street. 1 - 61, 2 - 60	20	7	6	6	02132	<b>Greenock Street</b> , Dor., Public way, from 1009 Blue Hill Avenue to 390 Harvard Street.	14	11	4	7	02124
62 - 152, 63 - 149 <b>Green Street</b> , Chsn., Public way, from 190 Bunker Hill Street to 169 Main Street.	20	19	6	6	02132	Greenough Avenue, W.R., Public way, from opposite 763 Centre Street to 73 Elm Street. Odd	19	9	6	2	02130
1 - 17	2	1	1	1	02129	Even	19	6	6	2	02130

Street	Wd	Prec	Dist	PWI	D Zip	Street	Wd	Prec	Dist	PW	D Zip
<b>Greenough Lane,</b> B.P., Public way, from 23 Charter Street to 438 Commercial Street.						Gridley Street, B.P., Public way, from 117 High Street to 169 Purchase Street.	3	6	1	1	02110
Odd Even	3 3	1 2	1 1	1 1	02113 02113	Grieco Terrace, E.B. Note; see Anthony J. Grieco Terrace.					
*Greenough Park, W.R., Private way, from 18 Greenough Avenue to northeasterly.	19	6	6	2	02130	*Griffin Court, Dor., Private way, from 38 Clayton Street to approximately 80 feet					
<b>Greenview Avenue,</b> W.R., Public way, from 638 Centre Street to 10 Warren Square abutting 32 Greenview Avenue.	19	6	6	2	02130	southeasterly. Griggs Place, Bri., Private way, from 47	15	6	3	3	02122
Greenville Park, Rox., Private way, from 7 Greenville Street to southwesterly.	12	1	7	10	02119	Allston Street to Higgins Street. Odd Even	21 21	6 7	9 9	4 4	02134 02134
Greenville Street, Rox., Public way, from opposite 210 Dudley Street to 40 Winthrop						Griggs Street, Bri., Public way, from 59 Brainerd Road to 1302 Commonwealth	21	,	,	т	02134
Street. Odd Even	12 8	1 4	7 7	10 10	02119 02119	Avenue. Grimes Street, S.B., Public way, from 184	21	5	9	4	02134
<b>Greenwich Court,</b> Rox., Public way, from 21 Greenwich Street to approximately 100 feet						West Eighth Street to 179 West Seventh Street.	6	2	2	5	02127
southwesterly. Greenwich Park, B.P., Public way, from	9	3	7	10	02120	<b>Groom Street,</b> Dor., Public way, from opposite 19 Hillsboro Street to 21 Humphreys					
Claremont Street to 511 Columbus Avenue.	4	4	7	1	02118	Street. Grotto Glen Road, Rox., from 49 Day Street	7	10	7	3	02125
<b>Greenwich Street,</b> Dor., Public way, from 1396 Dorchester Avenue to 139 Freeport Street.	15	6	3	3	02122	to northwesterly. Public way, from 49 Day Street to approximately 261 feet northwesterly.					
<b>Greenwich Street</b> , Rox., Public way, from 32 Warwick Street to opposite 12 Westminster Street.	9	3	7	10	02120	*Private way, from the end of the public way to northwesterly.	10	8	8	10	02130
<b>Greenwood Avenue,</b> H.P., from opposite 630 Metropolitan Avenue at Greenwood Square to						*Grouse Street, W.R., Private way, from 51 Heron Street to 4895 Washington Street.	20	10	6	6	02132
109 Providence Street. Public way, from opposite 630 Metropolitan Avenue at Greenwood Square to 994 Hyde						Grove Place, B.P., Private way, from 17 Grove Street to westerly.	5	4	8	1	02114
Park Avenue and 2 Thatcher Street. *Private way, from 989 Hyde Park Avenue to 109 Providence Street.	18	14	5	8	02136	Grove Road, W.R., Private way, from 203 Grove Street to 30 Overlook Road.	20	5	6	6	02132
Greenwood Circle, H.P., Public way, from 34 Greenwood Avenue to approximately 270 feet	10		5	0	02130	<b>Grove Square,</b> B.P., Public way, from 108 Myrtle Street to approximately 58 feet southerly.	5	4	8	1	02114
southwesterly and northwesterly. *Greenwood Park, Dor., Private way, from	18	14	5	8	02136	Grove Street, B.P., Public way, from 310 Cambridge Street to 109 Myrtle Street.	5	4	8	1	02114
opposite 120 Park Street to northwesterly. <b>Greenwood Square,</b> H.P., at the junction of	16	1	3	7	02122	Grove Street, W.R., Public way, from between and opposite 2383 and 2403 Centre Street to					
Central Avenue, Greenwood Avenue, Metropolitan Avenue and Westminster Street.	18	14	5	8	02136	the Boston and Dedham Boundary Line. 1 - 381 2 - 56	20 20	15 5	6 6	6 6	02132 02132
<b>Greenwood Street,</b> Dor., Public way, from opposite 15 Erie Street to 139 Harvard Street.		_				62 - 382	20	3	6	6	02132
1 - 23 2 - 150, 25 - 149	14 14	6 2	4 4	3 3	02121 02121	<b>*Grove Terrace,</b> W.R., Private way, from 63 Grove Street to southwesterly.	20	15	6	6	02132
Gretter Road, W.R., Public way, from 34 Morey Road to 237 Weld Street.	20	6	6	6	02131	<b>Groveland Street</b> , Dor., Public way, from opposite 233 Manchester Street to 139 River Street.					
*Grew Avenue, H.P., W.R., Private way, from 1084 Canterbury Street to southwest of 51 Mansur Street.	18	9	5	8	02131	Odd Even	17 18	14 1	3 4	7 7	02126 02126
<b>Grew Hill Road,</b> W.R., Public way, from 45 Alpheus Road to opposite 4 Jeffers Street.	18	22	5	8	02131	<b>Grovenor Road,</b> W.R., Public way, from 615 Centre Street to 14 Pond Street.	19	5	6	2	02130
<b>Greycliff Road,</b> Bri., Public way, from 2051 Commonwealth Avenue to 289 Foster Street.	22	8	9	1	02135	<b>Grover Avenue,</b> W.R., Private way, from 71 Wyvern Street to southwesterly.	19	12	6	2	02131
<b>Greylock Road,</b> Bri., Public way, from 80 Allston Street to 43 Glenville Avenue.	21	7	9	1	02134	<b>Guernsey Street</b> , W.R., Public way, from opposite 1569 Centre Street to 24 Colbert Street.	20	7	6	6	02131
<b>Greymere Road,</b> Bri., Public way, from 506 Washington Street to approximately 328 feet southwesterly.	22	10	9	1	02135	Guest Street, Bri., Public way, from Arthur Street to opposite 135 Market Street.	20	5	9	4	02131

Street	Wd	Prec	Dist	PWI	D Zip	Street	Wd	Prec	Dist	PWI	D Zip
<b>Guild Row</b> , Rox., Public way, from 6 Malcolm X Boulevard to opposite 2430 Washington Street.	9	5	7	10	02119	<b>Note;</b> this street, goes in two different directions, one to Station Street and one to Tremont Street.	9	4	7	10	02120
<b>Guild Street,</b> Rox., Public way, from 46 Lambert Avenue to opposite 2574 Washington Street.	9	5	7	10	02119	<b>Gustin Street,</b> S.B., Public way, from 220 Old Colony Avenue to approximately 174 feet northeasterly.					
<b>Guilford Street,</b> Bri., Public way, from 4 Pomeroy Street to 21 Saunders Street.	21	6	9	4	02134	<b>Note;</b> there is a branch to Gustin Street, from a point approximately 32 feet southeast of Old Colony Avenue to approximately 45 feet					
<b>Gurney Street,</b> Rox., Public way, from 660 Parker Street to Station Street opposite 133 Halleck Street and also to near 1427 Tremont Street.						southeasterly. <b>Gwinnett Street,</b> H.P., Public way, from near 2 Marston Street to near 193 West Street.	7 18	5 22	2 5	5 8	02127 02136



Street	Wd 1	Prec	Dist	PWI	D Zip	Street	Wd	Prec	Dist	PWI	D Zip
<b>H Street,</b> S.B., Public way, from 1482 Columbia Road to opposite 462 East First Street. 1 - 29, 2 - 56	6	5	2	5	02127	Halleck Street, Rox., Public way, from Prentiss Street between Mindoro Street and Parker Street to Station Street between Mindoro Street and Parker Street.	9	4	7	10	02120
41 - 71, 60 - 84 94 - 138 95 - 209	6 6 7 7	4 6 3 2	2 2 2 2	5 5 5 5	02127 02127 02127 02127	Hallet Street, Dor., Public way, from 42 Minot Street to approximately 214 feet southeast of 4 Hill Top Street at the Southeast Expressway.					
<ul> <li>146 - 210</li> <li>*H Street Place, S.B., Private way, from 47 H Street to westerly.</li> </ul>	6	4	2	5	02127	1 - 35 2 - 30 34 - 72, 37 - 151	16 16 16	9 10 12	3 3 3	7 7 7	02122 02122 02124
Hackensack Circle, W.R., Public way, from opposite 69 Hackensack Road to approximately 295 feet southeasterly.	20	6	6	6	02167	Hallet-Davis Street, Dor., from 1 Hill Top Street to opposite 24 Marsh Street. Public way, from 1 Hill Top Street to 204					
Hackensack Court, W.R., Public way, from 70 Hackensack Road to approximately 350 feet southeasterly.	20	6	6	6	02167	Milton Street. *Private way, from opposite 24 Marsh Street to 204 Milton Street.	16	12	3	7	02124
Hackensack Road, W.R., Public way, from 8 Crehore Road to the Boston and Brookline Boundary Line.	20	6	6	6	02167	Halliday Street, W.R., Public way, from between 149 and 167 Bourne Street to between 92 and 100 Neponset Avenue.	19	12	6	2	02131
Hackensack Terrace, W.R., Public way, from 90 Hackensack Road to approximately 316 feet southerly.	20	6	6	6	02167	Hallowell Street, Dor., Public way, from 744 Cummins Highway to approximately 166 feet northeast of 2 Newcastle Street.	18	21	5	7	02126
Hadassah Way, B.P., Public way, from 220 Boylston Street to opposite 10 Park Plaza.	5	1	2	1	02116	Hallron Street, H.P., Public way, from 65 Deforest Street to approximately 175 feet north of MacDonald Street.	18	22	5	8	02136
Hadley Street, Chsn., Public way, from 35 Parker Street to the Boston and Somerville Boundary Line.	2	7	1	1	02129	Halsey Road, H.P., Public way, from opposite 31 Cranmore Road to 5 Van Brunt Street.	18	17	5	8	02136
Hadwin Way, W.R., Public way, from 10 Harding Road to between 580 and 598 Hyde Park Avenue.	18	7	5	6	02131	<ul><li>Hamblen Street, Chsn., Private way, from 90 Arlington Avenue to southwesterly.</li><li>Hamilton Park, H.P., bounded by Hyde Park</li></ul>	2	7	1	1	02129
Hagar Street, W.R., Public way, from 11 Eliot Street to 16 Thomas Street.	19	8	6	2	02130	Avenue, Clifford Street, Parkson Street and Stanbro Street. <b>Note;</b> this park, is under the care, control and					
Halborn Street, Dor., Public way, from 174 Delhi Street to 181 West Selden Street.	19	2	4	7	02126	custody of the D.C.R. <b>*Hamilton Place,</b> B.P., Private way, from	18	20	5	8	02136
<ul><li>Hale Street, H.P., from 103 Gordon Avenue to the Stony Brook Reservation.</li><li>Public way, from 103 Gordon Avenue to Emmet Street.</li></ul>						between 110 and 125 Tremont Street to southeasterly. Hamilton Street, Dor., Public way, from 333	3	6	1	1	02108
*Private way, from Emmet Street to the Stony Brook Reservation.	18	12	5	8	02136	Columbia Road to 132 Homes Avenue. 1 - 67, 2 - 68 69 - 160	15 15	1 2	3 4	3 3	02125 02125
<ul><li>Haley Street, Rox., Public way, from opposite 4 Dennison Street to 160 Harrishof Street.</li><li>Half Moon Place, B.P., Private way, from 297</li></ul>	11	3	7	10	02119	70 - 138 158 - 234, 187 - 229 162 - 185	15 15 15	3 7 2	3 3 4	3 3 3	02125 02122 02122
Franklin Street, Dor., Public way, from 257 Half Moon Street, Dor., Public way, from 16	3	6	1	1	02110	Hamilton Street, H.P., Public way, from 215 Neponset Valley Parkway to 16 Stanbro Street and after an interval, from 14 Parkson Street					
Lingard Street to 65 Magnolia Street. Halford Road, W.R., Public way, from 88	13	4	7	3	02125	to approximately 240 feet southwest of 47 Millstone Road.	18	20	5	8	02136
Church Street to 87 Theodore Parker Road. Halifax Street, W.R., Public way, from	20	19	6	6	02132	Hamlet Street, Dor., Public way, from 33 Belden Street to 622 Columbia Road.	7	10	7	3	02125
opposite 15 Pond View Avenue to 409 South Huntington Avenue. *Hall Place, S.B., Private way, from 645 East	19	3	6	2	02130	Hamlin Street, S.B., Public way, from 1440 Columbia Road to 467 East Eighth Street.	7	3	2	5	02127
Fifth Street to southerly. Hall Street, W.R., Public way, from 53	6	6	2	5	02127	Hammond Street, B.P., Rox., Public way, from Shawmut Avenue between Kendall Street and Windsor Street to 958 Tremont Street	0	2	7	1	02120
Boynton Street to 146 South Street. Hallam Street, Dor., Public way, from	11	10	6	2	02130	Street. <b>Hampden Street,</b> B.P., Rox., Public way, from 850 Albany Street to opposite 385 Dudley	9	3	7	1	02120
opposite 26 Auckland Street to 1064 Dorchester Avenue.	13	9	3	3	02125	Street. 1 - 191, 2 - 182 188 - 208, 193 - 207	8 8	3 7	7 7	10 10	02119 02119

Street	Wd	Prec	Dist	PW	D Zip	Street	Wd	Prec	Dist	PWI	D Zip
Hampstead Footway, W.R., Public way, from 15 Hampstead Road to 185 South Street.	11	10	6	2	02130	Harbor Point Boulevard, Dor., Private way, from 270 Mt. Vernon Street to South Point Drive.	13	3	3	3	02125
Hampstead Lane, W.R., Public way, from 14 Hampstead Road to 56 Hampstead Road.	11	10	6	2	02130	<b>*Harbor Shore Drive,</b> S.B., Private way, from Northern Avenue to approximately 420		-	-	-	
Hampstead Road, W.R., Public way, from 380 Arborway to approximately 173 feet northwest of Hampstead Lane.	11	10	6	2	02130	feet northeasterly and southeasterly. Harborview Lane, S.B., from Congress Street	6	1	2	5	02210
Hancock Square, Chsn., at the junction of Essex Street, Main Street and Tibbett's Town Way.	2	6	1	1	02129	to Northern Avenue. <b>Note;</b> this lane, is under the care, control and custody of the M.P.A.	6	1	2	5	02210
Hancock Street, B.P., Public way, from 156 Cambridge Street to 31 Mt. Vernon Street.	2	0	1	1	02129	Harbor View Street, Dor., Public way, from 978 Dorchester Avenue to opposite 159 Sydney Street.					
1 - 57, 2 - 40 59 - 77 and the State House.	3 5	6 3	1 8	1 1	02114 02114	Odd Even	13 13	8 7	3 3	3 3	02125 02125
Hancock Street, Chsn., Public way, from 61 Elm Street to 77 Green Street.	2	4	1	1	02129	Harcourt Street, B.P., Public way, from near 116 Huntington Avenue to approximately 266					
Hancock Street, Dor., Public way, from 531 Columbia Road to 1245 Dorchester Avenue.	12	F	7	2	02125	feet southeast of 38 St. Botolph Street at the M.B.T.A. Railroad.	4	2	2	1	02116
1 - 21, 2 - 92 27 - 83	13 15	5 1	7 3	3 3	02125 02125	Harding Road, W.R., from 290 Cummins					
85 - 319, 240 -296	15	4	3	3	02125	Highway to approximately 360 feet north and southeast of 10 Stella Road.					
96 - 218	13	6	3	3	02125	Public way, from 290 Cummins Highway to 10					
Hancock Street Stairs., Dor., Public way, from 58 Downer Avenue to 134 Hancock	12	ſ	2	2	02125	Stella Road. *Private way, from 10 Stella Road to approximately 360 feet north and					
Street. Hanlon Square, Rox.	13	6	3	3	02125	southeasterly. Hardwick Street, Bri., Public way, from	18	7	5	6	02131
Note; see Francis G. Hanlon Sqaure. Hannon Street, Dor., Public way, from 854						opposite 80 Bigelow Street to 70 Dunboy Street.	22	7	9	4	02135
Morton Street to 368 Norfolk Street. Hano Street, Bri., Public way, from between	14	5	4	7	02124	Hardwick Terrace, Bri., Public way, from 44 Hardwick Street to approximately 110 feet					
90 and 120 Braintree Street to 461 Cambridge Street.	22	2	9	4	02134	northeasterly. <b>Hardy Street,</b> S.B., Public way, from opposite	22	7	9	4	02135
Hanover Avenue, B.P., Public way, from 421 Hanover Street to 372 North Street.	3	1	1	1	02109	724 East Eighth Street to 164 Marine Road. Harlem Place, B.P., Private way, from 523	7	1	2	5	02127
Hanover Place, B.P., Private way, from 212 Hanover Street to northwesterly.	3	3	1	1	02113	Washington Street, Dor., Public way, from 106 Harlem Street, Dor., Public way, from 106	3	8	2	1	02111
Hanover Street, B.P., Public way, from Congress Street between North Street and						Glenway Street to 49 Greenwood Street.	14	2	4	3	02121
Sudbury Street to approximately 213 feet northeast of 409 Commercial Street. 139 - 153, 140 - 158	2	C	1	1	02109	Harleston Street, Rox., Public way, from 163 Calumet Street to 220 Parker Hill Avenue.	10	5	8	10	02120
159 - 155, 140 - 158 155 - 209, 160 - 196 198 - 352, 211 - 357	3 3 3	6 3 3	1 1 1	1 1 1	02108 02108 02113	Harley Street, Dor., Public way, from 58 Roslin Street to 31 Welles Avenue.	17	9	4	7	02124
354 - 464, 361 - 445 453 - 541, 466 - 500	3 3	1 2	1 1 1	1 1 1	02113 02113 02113	<b>Harlow Street,</b> Dor., Public way, from 15 Folsom Street to approximately 220 feet northwest of opposite 32 Howard Avenue.	13	2	7	3	02125
Hansborough Street, Dor., Public way, from 1071 Blue Hill Avenue to 468 Harvard Street.	14	11	4	7	02124	Harmon Street, Dor., Public way, from 731 Cummins Highway to 117 Greenfield Road.		2	5	8	02125
<b>Hansford Street,</b> Rox., Public way, from opposite 150 Warren Street to approximately 155 feet westerly.	12	1	7	10	02119	Harmony Street, E.B., Public way, from near 519 Bennington Street to opposite 2 Horace	10		5	0	
Hanson Street, B.P., Public way, from 269 Shawmut Avenue to 540 Tremont Street.	3	7	2	1	02118	Street. Harold Park, Rox., Public way, from 30	1	11	1	9	02128
<b>Harbell Terrace,</b> Dor., Public way, from opposite 38 Leonard Street to approximately 100 fort southwortedly.	15	o	2	2	02122	Harold Street to approximately 200 feet southeasterly.	12	5	7	10	02119
<ul><li>100 feet southwesterly.</li><li>Harbor Street, S.B., Private way, from Dry Dock Avenue to Northern Avenue.</li></ul>	15 6	8	3 2	3	02122						
Harbor Crest Court, Dor., Private way, from Peninsula Place to Peninsula Place.	13	3	3	3	02125						
	-	-		-	-	1					

Street	Wd	Prec	Dist	PWI	D Zip	Street	Wd	Prec	Dist	PW	D Zip
Harold Street, Rox., Public way, from Harold Park near Martin Luther King Jr. Boulevard to between 51 and 69 Holworthy Street and after an interval, from between 92 and 108 Waumbeck Street to between 32 and 56 Seaver Street.						Harry Agganis Way, B.P., from 925 Commonwealth Avenue to MassDOT. Public way, from 925 Commonwealth Avenue to approximately 220 feet northerly. Private way, from the end of the public way to MassDOT.	21	2	8	4	02215
1 - 49 2 - 50	12 12	3 5	7 7	10 10	02119 02119	Hart Place, S.B., Public way, from 642 East	21	2	0	-	02215
52 - 88 53 - 87 90 - 164	12 12 12 12	2 8 2	, 7 7 7	10 10 10 10	02119 02119 02119 02121	Eighth Street to approximately 124 feet northerly.	7	2	2	5	02127
166 - 208 210 - 250	12 12 12	8 9	, 7 7	10 10 10	02121 02121 02121	Hartford Court, Dor., Public way, from 62 Hartford Street to approximately 151 feet southeasterly.	13	4	7	3	02125
Harriet Street, Bri., Public way, from 200 Faneuil Street to 78 Parsons Street. 1 - 65, 2 - 82	22	12	9	4	02135	<b>Hartford Street,</b> Dor., Public way, from opposite 77 Howard Avenue to 23 Wayland Street.					
69 - 81 86 - 98, 87 - 99	22 22	11 10	9 9	4 4	02135 02135	1 - 67, 30 - 72	13	4	7 7	3	02125
<b>*Harrington Avenue,</b> Rox., Private way, from between 47 and 59 Centre Street to northwesterly.	11	1	7	10	02119	<ul> <li>2 - 16</li> <li>*Hartford Terrace, Dor., Private way, from 6 Hartford Street to northeasterly.</li> </ul>	13 13	2 2	7	3 3	02125 02125
Harris Avenue, W.R., Public way, from 17 Alveston Street to 726 Centre Street.	19	6	6	2	02130	Hartland Street, Dor., Public way, from 83 Saxton Street to 98 Sydney Street. Odd	13	10	2	3	02125
Harris Street, B.P., Public way, from 415						Even	13	8	3 3	3 3	02125
Hanover Street to 346 North Street. Harris Way, B.P.	3	1	1	1	02109	Hartlawn Road, W.R., Public way, from 157 Baker Street to opposite 6 Constance Road.	20	16	6	6	02132
Note; see Brannon-Harris Way. Harrishof Street, Rox., Public way, from between 81 and 112 Humboldt Avenue to						Hartley Terrace, Bri., Public way, from 56 Ashford Street to opposite 24 Wadsworth Street.	21	4	9	4	02134
approximately 89 feet northwest of 1 Haley Street.	10	2	-	10	02121	Hartwell Street, Rox., Public way, from 36 Georgia Street to 13 Schuyler Street.	12	+ 7	7	4 10	02134
81 - 131, 82 - 120 128 - 140, 133 - 147 150 - 186, 151 - 185	12 12 11	2 8 3	7 7 7	10 10 10	02121 02121 02119	Harvard Avenue, Bri., Public way, from 384 Cambridge Street to the Boston and Brookline	12	,	,	10	02121
Harrison Archways, B.P., Private way, from						Boundary Line. 1 - 91, 2 - 94	21	4	9	4	02134
opposite 660 Harrison Avenue to northwesterly.						101 - 243, 112 - 194	21	5	9	4	02134
Note; these archways, are under the care, control and custody of the B.H.A.	8	1	2	1	02118	202 - 230 Harvard Avenue, Dor., Public way, from 27	21	3	9	4	02134
Harrison Avenue, B.P., Rox., Public way, from 45 Essex Street to 78 Warren Street.	3	8	2	1	02111	Harvard Street to 285 Washington Street. Harvard Avenue, H.P., Public way, from 1148	14	2	4	3	02121
2 - 260, 5 - 261 262 - 400, 263 - 397	3	8	2	1	02118	Hyde Park Avenue to 1213 River Street. 1 - 29, 2 - 30	18	18	5	8	02136
403 - 561, 406 - 560 570 - 710, 587 - 681	3 8	7 1	2 2	1 1	02118 02118	31 - 89, 32 - 96	18	13	5	8	02136
697 - 853, 712 - 870 865 - 943, 874 - 960	8 8	2 3	2 7	1/10 10	02118 02118	Harvard Bridge, from James J. Storrow					
962 - 996	8	3	7	10	02119	Memorial Drive (in the City of Boston) to Memorial Drive (in the City of Cambridge).					
971 - 1191, 998 - 1192 1195 - 1211, 1196 - 1214	8 12	4 1	7 7	10 10	02119 02119	<b>Note;</b> this bridge, is under the care, control and custody of the D.C.R.	5	9	8	1	02115
<b>Harrison Avenue Extension,</b> B.P., Public way, from 7 Avenue De Lafayette to 44 Essex Street.	3	8	2	1	02111	Harvard Park, Dor., Public way, from 18 Harvard Street to approximately 150 feet southeasterly.	17	1	4	3	02124
Harrison Place, Chsn., Private way, from 55 Russell Street to northeasterly.	2	5	1	1	02129	Harvard Place, B.P., Private way, from 311 Washington Street to northwesterly.	3	6	1	1	02108
*Harrison Street, W.R., Private way, from 184 Florence Street to 28 Marion Street. 1 - 77, 2 - 62	19	13	5	2	02131	*Harvard Place, Chsn., Private way, from 20 Harvard Street to southwesterly.	2	1	1	1	02129
66 - 78 Harrow Street, Dor., Public way, from	19	11	5	$\frac{2}{2}$	02131	<b>*Harvard Place,</b> H.P., Private way, from 15 Harvard Avenue to northeasterly.	18	18	5	8	02136
Beckwith Street to 41 Humphreys Street.	7	10	7	3	02125	Harvard Square, Chsn., Public way, from 23 Harvard Street to approximately 80 feet easterly and after an interval, from 25 Harvard Square to 47 Harvard Street.	2	1	1	1	02129

Street	Wd	Prec	Dist	PW	D Zip	Street	Wd	Prec	Dist	PW	D Zip
Harvard Street, B.P., Public way, from between 136 and 150 Harrison Avenue to near						Haul Road, S.B. Note; see South Boston Haul Road.					
71 Hudson Street.	3	8	2	1	02111	Hautevale Street, W.R., from 519 Poplar					
Harvard Street, Chsn., Public way, from 1 City Square to 92 Main Street.	2	1	1	1	02129	Street to northwesterly. Public way, from 519 Poplar Street to approximately 209 feet northwest of 15					
Harvard Street, Dor., Public way, from 548 Cummins Highway to 345 Washington Street.						Claron Street. *Private way, from the end of the public way					
1 - 139 2 - 112	14 17	2 1	4 4	3 3	02124 02124	to northwesterly.	18	11	5	6	02131
114 - 190, 141 - 167 171 - 211, 192 - 248	14 14	2 7	4 4	3 3	02124 02124	Havana Street, W.R., Public way, from 270 Beech Street to approximately 446 feet					
215 - 337, 310 - 332 341 - 537, 342 - 538	14 14	9 11	4 4	3/7 7	02124 02124	northeasterly.	20	9	5	6	02131
541 - 739, 556 - 654	14	8	4	7	02126	<b>Havelock Street,</b> Dor., Public way, from 1117 Blue Hill Avenue to 640 Morton Street.	14	11	4	7	02124
544 - 552 674 - 942	14 18	14 3	4 5	7 7	02126 02126	Haven Street, B.P., Public way, from Rutland	14	11	7	,	02124
759 - 1145 944 - 1060	18	7 21	5 5	7 7	02126 02126	Street between Cumston Street and					
Austin Farm, Boston State Hospital.	18 14	21 11	3 4	7	02120	Washington Street to 446 Shawmut Avenue.	9	1	2	1	02118
Prendergast Camp. Harvard Terrace, Bri., Public way, from 67	18	21	5	7	02126	Haverford Street, W.R., Public way, from 15 Cornwall Street to 2 Germania Street.	11	6	1	2	02130
<ul><li>Harvard Street to approximately 285 feet westerly.</li><li>Harvard Way, Bri., Private way, from North</li></ul>	21	4	9	4	02134	Haverhill Street, B.P., Public way, from Anthony " Rip " Valenti Way between Canal Street and North Washington Street to Causeway Street between Canal Street and					
Harvard Street near Soldiers Field Road to southeasterly.	22	1	9	4	02134	Medford Street. Odd	3	4	1	1	02114
Harvest Street, Dor., Public way, from 174 Boston Street to 825 Dorchester Avenue. Odd	7	8	2	3	02125	Even Havey Street, W.R., Public way, from opposite	3	6	1	1	02114
Even	, 7	9	$\frac{1}{2}$	3	02125	11 Alder Street to 139 Durnell Avenue.	20	2	5	6	02131
<b>Harvest Terrace,</b> Dor., Public way, from 15 Harvest Street to approximately 147 feet northeasterly.	7	8	2	3	02125	Haviland Street, Rox., Public way, from 12 Hemenway Street to 151 Massachusetts Avenue.	4	6	8	10	02115
Harvester Street, Bri., Public way, from 14	/	0	2	5	02125	Haviland Terrace, Rox., Private way, from					
Everett Street to 1 Sinclair Road. *Harvey Steel Road, Bri., Private way, from	22	5	9	4	02134	Haviland Street between Massachusetts Avenue and Public Alley No. 909. <b>Note;</b> Haviland Terrace, is a 5 foot					
opposite 95 Everett Street (lower section) to approximately 72 feet northwesterly.	22	5	4	4	02134	passageway, running parallel, with a portion of Public Alley No. 909.	4	6	8	10	02115
<b>Harwood Street</b> , Dor., Public way, from between 106 and 116 Lucerne Street to 9 Willowwood Street.	14	12	4	7	02124	Havre Street, E.B., Public way, from 123 Bennington Street to 152 Sumner Street. 1 - 37, 2 - 38	1	3	1	9	02128
Haskel Street, Bri., Public way, from 20	14	12	4	7	02124	42 - 164, 51 - 165 171 - 309	1 1	4 5	1 1	9 9	02128 02128
Coolidge Road to 44 Hooker Street.	22	1	9	4	02134	171 - 309 174 - 290	1	6	1	9	02128
Haslet Street, W.R., Public way, from 14 Metcalf Street to 95 Roslindale Avenue.	20	2	5	6	02131	Hawes Street, B.P., Public way, from 50 Congress Street to opposite 44 Kilby Street.	3	6	1	1	02109
Hastings Street, W.R., Public way, from between 4 and 28 Corey Street to 26 Montview Street.						Hawkins Street, B.P., Public way, from Bowker Street to 25 New Chardon Street.	3	6	1	1	02114
Odd Even	20 20	18 12	6 6	6 6	02132 02132	<b>*Hawley Place,</b> B.P., Private way, from Arch Street between Franklin Street and Milk Street to Hawley Street.	3	6	1	1	02110
Hatch Street, S.B., Public way, from 625 East Eighth Street to 78 Marine Road.	7	2	2	5	02127	Hawley Street, B.P., Public way, from 21 Milk Street to approximately 124 feet					
Hathaway Street, W.R., Public way, from 15 Bardwell Street to 790 Centre Street.	19	9	6	2	02130	southwesterly and after an interval, from a point approximately 143 feet northeast of 40 Franklin Street to 32 Summer Street.	3	6	8	1	02110
Hatherly Road, Bri., Public way, from between 149 and 163 Chestnut Hill Avenue to opposite 21 Portina Road.	22	9	9	4	02135	Hawthorne Place, B.P., Private way, from William Cardinal O'Connell Way near Blossom Street to northeasterly.	5	0	0	1	02110
<b>*Hathon Square,</b> Chsn., Private way, from 201 Main Street to northeasterly.	2	1	1	1	02129	Note; not for public use.	3	5	8	1	02114
<b>*Hatton Footway,</b> Dor., Private way, from 20 Frost Avenue to northeasterly.	16	10	3	7	02122	Hawthorne Street, Rox., Public way, from 46 Cedar Street to 174 Highland Street.	11	2	7	10	02119

Street	Wd	Prec	Dist	PWI	O Zip	Street	Wd	Prec	Dist	PWI	D Zip
Hawthorne Street, W.R., from 37 Florence Street to approximately 287 feet southeast of opposite 28 Heathcote Street. Public way, from 37 Florence Street to opposite 28 Heathcote Street. *Private way, from opposite 28 Heathcote						Heathcote Street, W.R., from 220 Poplar Street to northeast of 78 Hawthorne Street. Public way, from 220 Poplar Street to 97 Hawthorne Street. Private way, from 78 Hawthorne Street to northeasterly.	19	10	5	6	02131
Street to approximately 287 feet southeasterly.	19	10	5	6	02131	Hebron Street, Dor., H.P., from Currier Street to 83 Mariposa Street.					
*Hawthorne Terrace, W.R., Private way, from near 8 Ashland Terrace to 102 Hawthorne Street.	19	10	5	6	02131	Public way, from 83 Mariposa Street to Yuletide Road at 201 Hebron Street. *Private way, from Yuletide Road at 201					
Hayden Street, Rox., Public way, from 136 Fisher Avenue to 225 Heath Street.	10	6	6	10	02120	Hebron Street to approximately 200 feet northeast of Canaan Street and after an interval, from a point approximately 180 feet					
Haydn Street, W.R., from 4581 Washington Street to northwest of 31 Nikisch Avenue. Public way, from 4581 Washington Street to opposite 31 Nikisch Avenue. *Private way, from 31 Nikisch Avenue to	•		_	_		southwest of Messinger Street to Currier Street. 1 - 79, 2 - 78 82 - 184, 83 - 185 192 - 284, 193 - 285	18 18 18	3 21 6	5 5 5	7 7 7	02126 02126 02126
northwesterly. Hayes Road, W.R., Public way, from 140	20	9	5	6	02131	Hecla Street, Dor., Public way, from 68 Adams Street to 1283 Dorchester Avenue.	15	4	3	3	02122
Birch Street to 4357 Washington Street. Hayes-Joyce Way, S.B. Note; see Joyce-Hayes Way.	20	2	5	6	02131	<b>Heldun Street,</b> W.R., Public way, from 75 Gardner Street to approximately 57 feet northeast of Long Terrace.	20	5	6	6	02132
Haymarket Square, B.P., at the junction of Blackstone Street, New Chardon Street, North						Helen Street, Dor., Public way, from 59 Bernard Street to 130B Talbot Avenue.	14	2	4	3	02124
Washington Street and Sudbury Street. Haynes Street, E.B., Public way, from 106	3	6	1	1	02111	Helena Road, Dor., Public way, from 671 Adams Street to opposite 26 Burgoyne Street.	16	8	7	7	02122
Marginal Street to 11 Orleans Street. <b>Hayward Place,</b> B.P., Public way, from Harrison Avenue Extension to 600	1	3	1	9	02128	<b>Hemenway Street,</b> Rox., Public way, from 1130 Boylston Street to between 409 and 465 Huntington Avenue.					
Washington Street.	3	8	2	1	02111	1 - 149, 70 - 110 2 - 64	4 4	7 6	8 8	10 10	02115 02115
Hazelmere Road, W.R., from 95 Knoll Street to Selwyn Street.						114 - 198 151 - 253, 204 - 246	4 4	8 9	7 7	10 10	02115 02115
Public way, from 95 Knoll Street to approximately 330 feet east of Robken Road. *Private way, from the end of the public way to Soluvin Street.	20	1	5	6	02131	*Hemenway Terrace, Rox., Private way, from 143 Hemenway Street to northwesterly.	4	7	8	10	02115
to Selwyn Street. <b>Hazelwood Court,</b> Rox., Public way, from opposite 42 Hazelwood Street to	20	1	3	0	02131	Hemlock Road, W.R., Public way, from opposite 51 Caledonian Avenue to 41 Gould Street.	20	16	6	6	02132
approximately 144 feet northwesterly. Odd Even	12 12	5 6	7 7	10 10	02119 02119	Hemman Street, W.R., Public way, from near 25 Highfield Road to 230 Kittredge Street.	18	10	5	6	02131
Hazelwood Street, Rox., Public way, from near 228 Townsend Street to 401 Warren						Henchman Street, B.P., Public way, from 35 Charter Street to 450 Commercial Street.	3	2	1	1	02113
Street. 10 - 52, 43 - 45 All odd numbers, (except 43 - 45).	12 12	6 5	7 7	10 10	02119 02119	*Henderson Avenue, S.B., Private way, from 496 East Sixth Street to northerly.	6	6	2	5	02127
<b>Hazleton Street,</b> Dor., Public way, from 1333 Blue Hill Avenue to 652 Harvard Street.	14	8	4	7	02126	*Henderson Road, Dor., Private way, from 780 Adams Street to northeast of Ross Rd.	16	9	3	7	02122
<b>*Head Place,</b> B.P., Private way, from opposite 40 Boylston Street to between 178 and 182	2	0	2	1	02116	Hendry Street, Dor., Public way, from 348 Bowdoin Street to approximately 114 feet northwest of 3 Clarkson Street.	15	4	3	3	02122
Tremont Street. Heath Square, Rox. Note; see General Heath Square.	3	8	2	1	02116	Henley Street, Chsn., Public way, from near 27 Harvard Square to the junction of 30 Park Street and 34 Warren Street.	2	1	1	1	02129
<b>Heath Street,</b> Rox., Public way, from Columbus Avenue between Centre Street and New Heath Street to 100 South Huntington						*Henrici Street, Dor., Private way, from 59 West Selden Street to approximately 109 feet northwesterly.	18	2	4	7	02126
Avenue. 1 - 11	11	1	7	10	02130	Henry Street, E.B., Public way, from 16 Maverick Square to 11 Paris Street.	1	3	1	9	02128
2 - 12 16 - 130, 17 - 65 69 - 105	11 10 10	4 7 5	6 6 8	10 10 10	02130 02130 02130	*Henry Sterling Square, S.B., Private way, from General Lawrence J. Logan Way to		2	-	-	=-
107 - 249, 136 - 212 214 - 288, 249A - 287	10 10	6 8	6 8	10 10	02130 02130	Monsignor Denis F. O'Callaghan Way.	7	7	2	5	02127

Street	Wd	Prec	Dist	PW	D Zip	Street	Wd	Prec	Dist	PW	D Zip
Henshaw Street, Bri., Public way, from Cambridge Street between Elko Street and Washington Street to 386 Market Street.	22	3	9	4	02135	*High Road, W.R., Private way, from 7 Cross Road to Fall Road opposite 19 Overlook Road.	20	15	6	6	02132
<b>*Henshaw Terrace,</b> W.R., Private way, from 88 Corey Street to southwesterly.	20	18	6	6	02132	<b>High Street,</b> B.P., Public way, from Atlantic Avenue opposite Rowe's Wharf to opposite 125 Summer Street.	3	6	1	1	02110
Herald Street, B.P., Public way, from near 217 Albany Street to 400 Tremont Street. 36 - 69, 40 - 70 87 - 157, 88 - 156	3 5	8 1	2 2	1 1	02118 02118	<b>High Street,</b> Chsn., Public way, from 36 Monument Square to between 21 and 27 Walker Street.					
Herbert Street, Dor., Public way, from 536 Park Street to 39 West Tremlett Street.	17	3	4	7	02124	17 - 53, 24 - 54 55 - 103A 56 - 76 80 - 142, 105 - 143	2 2 2 2	3 5 1 6	1 1 1 1	1 1 1 1	02129 02129 02129 02129 02129
Herbert P. Shaughnessy Square, Rox., at the junction of Walnut Avenue and Warren Street.	12	2	7	10	02119	High Street, Dor., Public way, from 40 Church Street to 201 Hancock Street.	15	4	3	3	02122
Herbertson Road, W.R., Public way, from 19 Eldridge Road to 30 Northbourne Road.	19	12	6	2	02130	Highcrest Road, W.R., Private way, from Blue Ledge Drive to southeast of Blue Ledge			5	5	02122
Hereford Street, B.P., from Back Street to 941 Boylston Street.						Drive. Highcrest Terrace, W.R., Private way, from	18	11	5	6	02131
Public way, from 433 Beacon Street to 941 Boylston Street. *Private way, from 448 Beacon Street to Back						Highcrest Road to southeasterly. Highfield Road, W.R., Public way, from 92	18	11	5	6	02131
Street.	5	9	8	1	02115	Hemman Street to 215 Metropolitan Avenue.	18	10	5	6	02131
<ul> <li>*Herman Street, Rox., Private way, from 29 Circuit Street to opposite 57 Regent Street.</li> <li>*Heron Street, W.R., Private way, from 2</li> </ul>	12	1	7	10	02119	*Highfield Terrace, W.R., Private way, from 7 Highfield Road to approximately 156 feet northwesterly.	18	10	5	6	02131
Eagle Street, W.K., Filvate way, non 2 Eagle Street to 4907 Washington Street. Herrick Street, Bri., Public way, from	20	10	6	6	02132	<b>Highgate Street,</b> Bri., Public way, from between 334 and 372 Cambridge Street to 14 Farrington Avenue.	21	4	9	4	02134
opposite 50 Hichborn Street to 97 North Beacon Street.	22	5	9	4	02135	Highland Avenue, Rox., Public way, from 5 Alvah Kittredge Park to 26 Centre Street.	9	5	7	10	02119
<b>Hesston Terrace,</b> Dor., Public way, from 69 Pleasant Street to approximately 244 feet southwesterly.	13	9	3	3	02125	<b>Highland Street,</b> H.P., Public way, from 955 Metropolitan Avenue to 36 Williams Avenue. 1 - 9	18	17	5	0	02136
<b>*Hester Street,</b> Bri., Private way, from 38 Beechcroft Street to 47 Turner Street.	22	10	9	4	02135	12 - 134, 15 - 131	18	16	5 5	8 8	02136
*Hestia Park, Rox., Private way, from 67 Walnut Avenue to northwesterly.	12	3	7	10	02119	Highland Street, Rox., Public way, from near 162 Centre Street to 48 John Eliot Square. 1 - 43, 2 - 70 59 - 307, 260 - 308	9 11	5 1	7 7	10 10	02119 02119
Hewes Street, Rox., Public way, from 120 Regent Street to opposite 24 Wakullah Street.	12	3	7	10	02119	72 - 254	11	2	7 7	10	02119
Hewins Street, Dor., Public way, from 47 Columbia Road to opposite 58 Erie Street.	14	6	4	3	02121	<ul> <li>*Highland Terrace, Rox., Private way, from 24 Highland Avenue to southwesterly.</li> <li>Highland Park Avenue, Rox., Public way,</li> </ul>	9	5	7	10	02119
<b>Hewlett Street,</b> W.R., Public way, from 1468 Centre Street to 6 Walter Street.	20	1	5	6	02131	from 87 Fort Avenue to opposite 17 Highland Park Street.	11	1	7	10	02119
Hiawatha Road, Dor., Public way, from opposite 1372 Blue Hill Avenue to 50 Fottler Road.	18	3	5	7	02126	Highland Park Street, Rox., from 14 Cedar Park to 31 Fort Avenue. Public way, from 31 Fort Avenue to 38					
<b>Hichborn Street</b> , Bri., Public way, from 123 North Beacon Street to approximately 97 feet	22	~	0	4	02125	<ul> <li>Highland Park Avenue.</li> <li>*Private way, from 38 Highland Park Avenue to 14 Cedar Park.</li> </ul>	11	1	7	10	02119
southeast of Arthur Street. <b>*Hickory Avenue,</b> Chsn., Private way, from 85 Ferrin Street to southeast of Ferrin Way.	22 2	5 2	9	4	02135 02129	High Rock Way, Bri., Public way, from 44 Gordon Street to 42 Imrie Road. Odd	21	6	9	4	02134
Higgins Street, Bri., from 23 Allston Street to	2	2	1	1	0212)	Even	21	7	9	4	02134
222 Brighton Avenue. Public way, from 23 Allston Street to 222 Brighton Avenue.						High View Avenue, W.R., from 4995 Washington Street to northwest of Cowan Avenue. Public way, from 4995 Washington Street to					
<ul><li>Private way, from the end of the public way (near 27 Higgins Street) to Griggs Place.</li><li>Higginson Circle, Rox., at the junction of</li></ul>	21	6	9	4	02134	approximately 565 feet northwesterly. *Private way, from the end of the public way to northwest of Cowan Avenue.					
Avenue Louis Pasteur, Fenway and Park Drive.	4/21	1/10	8	10	02215	Odd Even	20 20	10 3	6 6	6 6	02132 02132

Street	Wd	Prec	Dist	PW	D Zip	Street	Wd	Prec	Dist	PWI	D Zip
*Hilary Street, Chsn., Private way, from 26 Cedar Street to 29 Cross Street.	2	3	1	1	02129	<b>*Hilton Terrace,</b> Rox., Private way, from Walnut Avenue to northwesterly.	11	3	7	10	02119
*Hilburn Place, W.R., Private way, from 320 Poplar Street to northeasterly.	19	10	5	6	02131	Hinckley Street, Dor., Public way, from opposite 11 Bakersfield Street to 19 Pleasant					
Hilburn Street, W.R., Public way, from 220 Metropolitan Avenue to 309 Poplar Street.	18	9	5	6	02131	Street. Hobart Street, Bri., Public way, from 56	13	6	3	3	02125
Hildreth Street, Dor., Public way, from 20 Wildwood Street to approximately 384 feet	14	5	4	7	02124	Brooks Street to 16 Falkland Street. 17 - 93, 18 - 86 88 - 100	22 22	11 7	9 9	4 4	02135 02135
southeasterly. <b>Hill Street,</b> Chsn., Public way, from opposite 31 Cook Street to 27 Sackville Street.	14	5	4	/	02124	Hobson Square, Dor., at the junction of Milton Avenue and Woodrow Avenue.	17	5/7	4	7	02124
<b>Note;</b> this street, is a dead end street at the Sackville Street end.	2	5	1	1	02129	Hobson Street, Bri., Public way, from 297 Faneuil Street to 77 Hobart Street. 1 - 55	22	10	9	4	02135
Hillcrest Street, W.R., Public way, from 30 Elgin Street to 39 Temple Street.	20	5	6	6	02132	2 - 76 59 - 77	22 22 22	7 11	9 9	4 4	02135 02135 02135
<b>Hillcroft Road,</b> W.R., from 925 Centre Street to approximately 784 feet northwesterly and southwesterly.						*Hobson Street, W.R., Private way, from 762 West Roxbury Parkway to northeasterly.	20	9	5	6	02131
Public way, from 925 Centre Street to approximately 706 feet northwesterly and southwesterly.						Hodgdon Terrace, W.R., from 12 Garth Road to 8 Midvale Road. Public way, from 8 Midvale Road to approximately 235 feet southeasterly.					
*Private way, from the end of the public way to approximately 78 feet southwesterly.	19	2	6	2	02130	*Private way, from the end of the public way to 12 Garth Road.	20	18	6	6	02132
Hillis Road, H.P., Public way, from 1503 River Street to approximately 220 feet southwest of 26 Church Street.	18	19	5	8	02136	<b>Hoffman Street,</b> Rox., Public way, from 46 Chestnut Avenue to 83 Lamartine Street.	10	7	6	2	02130
<b>Hillock Street,</b> W.R., Public way, from 347 Cornell Street to 105 Walworth Street.	20	0	-		02121	*Holborn Park, Rox., Private way, from opposite 25 Holborn Street to northeasterly.	12	6	7	10	02121
2 - 34 11 - 35 38 - 68, 43 - 67	20 20 20	9 2 8	5 5 5	6 6 6	02131 02131 02131	Holborn Street, Rox., Public way, from 315 Blue Hill Avenue to 468 Warren Street.	12	6	7	10	02121
Hillsboro Road, Dor., Public way, from 119 Hazleton Street to opposite 145 Ormond						*Holbrook Avenue, Dor., Private way, from 398 Neponset Avenue to northeasterly.	16	10	3	7	02122
Street. 1 - 15, 2 - 16 19 - 69, 20 - 70	14 14	8 14	4 4	7 7	02126 02126	Holbrook Street, W.R., Public way, from 793 Centre Street to opposite 1 Dane Street.	19	8	6	2	02130
*Hillsboro Street, Dor., Private way, from Beckwith Street at 9 Harrow Street to						<ul> <li>Holden Court, B.P., Private way, from 402 Commercial to southwesterly.</li> <li>*Holden Row, Chsn., Private way, from</li> </ul>	3	2	1	1	02109
approximately 156 feet northwest of 19 Groom Street.	7	10	7	7	02125	Salem Hill Court to Wesley Street. Holden Street, Dor., Public way, from	2	6	1	1	02129
<b>Hillsdale Street</b> , Dor., Public way, from near 973 Adams Street to approximately 490 feet northwest of 5 Richview Street.	16	11	3	7	02124	opposite 48 Belden Street to 644 Columbia Road.	7	10	7	3	02125
*Hillside Avenue, W.R., Private way, from 26 Crandall Street and 29 Hillview Avenue to						<b>Holiday Street,</b> Dor., Public way, from 85 Bowdoin Street to 67 Topliff Street.	15	5	4	3	02122
221 Poplar Street. *Hillside Avenue, W.R., Private way, from 81	18	9	5	6	02130	Hollander Street, Rox., Public way, from 151 Crawford Street to Holworthy Street. 1 - 45, 2 - 48	12	2	7	10	02121
Wenham Street to southeasterly. Hillside Street, Rox., Public way, from 789	19	7	6	2	02130	49 - 69, 52 - 66 <b>Hollingsworth Street,</b> Dor., H.P., from 821	12	8	7	10	02121
Parker Street to 22 Parker Hill Avenue. 1 - 67, 2 - 140 69 - 151	10 10	5 3	8 8	10 10	02120 02120	Cummins Highway to approximately 86 feet southwest of 30 Caton Street. Public way, from 821 Cummins Highway to 30					
144 - 210, 155 - 209 <b>Hill Top Street,</b> Dor., Public way, from 132	10	4	8	10	02120	Caton Street. *Private way, from 30 Caton Street to					
Granite Avenue to Hallet Street at Hallet- Davis Street at Hallet Square.	16	12	3	7	02124	approximately 86 feet southwesterly. 1 - 119, 2 - 120 121 - 161, 128 - 162	18 18	4 5	4 5	8 8	02126 02126
<b>Hillview Avenue,</b> W.R., Public way, from 26 Crandall Street at Hillside Avenue to opposite 49 Whitford Street.	18	9	5	6	02131	<b>*Hollis Place,</b> Bri., Private way, from 38 Allston Street to southeasterly.	21	6	9	4	02134
<b>Hilton Street,</b> H.P., Public way, from 112 Arlington Street to 111 West Street.		14	5	8	02131	Holly Road, W.R., Public way, from 46 Jewett Street to approximately 330 feet	10	7	5	n	02121
			-	2		southeasterly.	18	7	5	2	02131


Holgwood Rood, W.R., Public way, from 38 Need.         20         9         6         6         0.2132 (1.1.1)         Physics Nates, Dor., Physics way, from 19 Panne Rood No submerset?         18         4         7         0.2126 (2.1.1)           Holms Street, BR, Public way, from 75 Raymond Street, Dr., Public way, from 76 Raymond Street, Dr., Public way, from 70 Prating Street, Dr., Public way, from 107 Prating Street, Dr., Public way, from 107 Prating Street, Dr., Public way, from 108 Prating Street, Dr., Public way, from 107 Prating Street, Dr., Public way, from 108 Prating Street, Dr., Public way, from 108 P	Street	Wd	Prec	Dist	PWI	D Zip	Street	Wd	Prec	Dist	PW	D Zip
Steer.         20         19         6         0         0.212         Papeline Road, W.R. Pable Way, From 35         Cooling Alley, Private Way, From 70         Steer         Papeline Road, W.R. Pable Way, From 70         Steer         Papeline Road, W.R. Pable Way, From 70         Steer         Papeline Road, W.R. Pable Way, From 70         Papeline Road, W.R. Pable Way, From 70 </td <td>opposite 93 Willowdean Avenue to the Boston</td> <td></td> <td></td> <td></td> <td></td> <td></td> <td></td> <td>18</td> <td>4</td> <td>4</td> <td>7</td> <td>02126</td>	opposite 93 Willowdean Avenue to the Boston							18	4	4	7	02126
Idofum Street, Bci., Public way, from 3 $1$ $2$		20	19	6	6	02132						
Courts northerly.         5         6         1         0         2114         Contest Street, Del Normer, St		22	1	9	4	02134	Boundary Line at St. Paul's Avenue (in the	19	2	6	2	02130
Raymond Street to northeasterly.       22       2       9       4       02134         Street to northeast of 140 Wordsworth Street.       northeasterly.       3       1 <td< td=""><td></td><td>3</td><td>6</td><td>1</td><td>1</td><td>02114</td><td>Hopkins Street, Dor., Public way, from 29 Corbet Street to 123 Evans Street.</td><td>17</td><td>10</td><td>4</td><td>7</td><td>02124</td></td<>		3	6	1	1	02114	Hopkins Street, Dor., Public way, from 29 Corbet Street to 123 Evans Street.	17	10	4	7	02124
		22	2	9	4	02134	Street to northeast of 140 Wordsworth Street.					
**Indian Street, Chan, Private way, from consisted Cross Street, Br. Public way, from to approximately 235 (2) (2) (2) (2) (2) (2) (2) (2) (2) (2)	River Street to the Neponset River	18	5	5	8	02126	opposite 150 Byron Street. *Private way, from 140 Wordsworth Street to					
Hordan Way, Rox., Public way, from 100       Hordan Way, Rox., Public way, from 649       Hordan Way, Rox., Public way, from 649         1 - 47, 28       22       2       9       4       02135         1 - 55, 2-56       10       1       8       10       02120         1 - 55, 2-56       22       2       9       4       02135         Holworthy Street, Rox., Public way, from 25       22       5       9       4       02135         Holworthy Street, Box, Public way, from 126       12       2       7       10       02121         1 - 55, 2-56       10       7       6       2       02130         1 - 55, 2-56       10       7       6       2       02130         1 - 55, 2-56       10       7       6       2       02130         1 - 55, 2-56       10       7       6       2       02130         1 - 55, 2-56       10       7       6       2       02130         1 - 55, 2-56       10       7       6       2       02130         1 - 55, 2-56       10       10       10       10       10       10       10       10       10       10       10       10       10       10	Cedar Street at the rear of 6 Bartlett Street to	2	3	1	1	02120	1 - 97, 2 - 98					
$ \begin{array}{c c c c c c c c c c c c c c c c c c c $	Holton Street, Bri., Public way, from 100	2	5	1	1	02129	Parker Street to 34 St. Alphonsus Street.	10	2	8	10	02120
125. 145, 128. 146       22       5       9       4       02135         Holworthy Street, Rox., Public way, from 25       Holander Street to 165       10       7       6       2       02130         2-60, 51 - 67       10       6       2       02130       2       0, 51 - 67       10       6       6       2       02130         2-60, 51 - 67       10       6       2       02130       2       0, 51 - 67       10       6       2       02130         More Street, BP, Public way, from 169       11       1       9       02128       *Horin Street, Dor, Public way, from 1248       14       14       4       7       02126         Homes Vereet, ER, Public way, from 169       15       5       4       3       02127       16       5       3       7       02126         Homes Vereet, ER, Public way, from 169       15       5       4       3       02122       16       5       3       7       02126         Homes Vereet, BR, Public way, from 155       11       1       9       02121       16       5       3       7       02122         10       1.3       2       7       10       02121       17       3	1 - 47, 2 - 48											
Holworthy Street, Rox. Public way, from 25 Hollander Street to 165 Crawford Street and 286 Wainut Avenue.         12         2         7         10         02121 0         1-49 2-60, 51-67         10         7         6         2         02130           Holyorthy Street, Se. 54.         12         2         7         10         02121         1-49 2-60, 51-67         10         7         6         2         02130           Holyock Street, B.P., Public way, from 169 Byron Street to 07 More Street.         1         1         1         9         02128         Bine Hill Avenue to 481 Nordel Xereet.         14         4         4         7         02126           Homer Street, Dor, Public way, from 169 Byron Street, Name to 587 Nut Ida Road.         15         5         4         3         02122         Houghon Street, Dor, Public way, from 105         14         4         4         7         02126           Homes Arenue, Dor, Public way, from 79         15         5         4         3         02122         Houghon Street, Dor, Public way, from 105         16         5         3         7         02122           Homestaf Street, Nor, Public way, from 79         12         7         7         10         02121         14         5         4         7         3         02122     <			2				*Horan Way, Rox., Private way, from					
$\begin{array}{c c c c c c c c c c c c c c c c c c c $	Holworthy Street, Rox., Public way, from 25 Hollander Street to 165 Crawford Street and		U	-		02100	Bickford Street between Heath Street and Parker Street to opposite 19 Walden Street. 1 - 49	10				02130
Holyoke Street, B.P., Public way, from Carleton Street to opposite 418 Columbus Avenue.       4       3       2       1       02126         Homer Street, E.B., Public way, from 169 Byron Street to 107 Moore Street.       1       11       1       9       02128         Homer Street, D.D., Public way, from 109 Brondin Street to 87 ML Ida Road.       15       5       4       3       02122         Homes Avenue, Dor., Public way, from 105 Bowdoin Street to 87 ML Ida Road.       15       5       4       3       02122         Homes Avenue, Dor., Public way, from 105 Bowdoin Street to 87 ML Ida Road.       15       5       4       3       02122         Homest Street, D.T., Public way, from 4 1 - 67, 2 - 68       15       5       4       3       02122         Homest Street, Dor., Public way, from 4 1 - 39, 2 - 38       12       9       7       10       02121         1.39, 2 - 38       12       9       7       10       02121       10       11       1       20       12       6       0       02132         Homeword Road, W.R., Public way, from 09       12       9       7       10       02121       10       13       1       7       3       02125         Shoth Park Dirke, Chan, Private way, from 09       20       14       <		12	2	7	10	02121		10	6	6	2	02130
Carleton Street to opposite 418 Columbus Avenue.432102116Homer Street, E.B., Public way, from 169 Byron Street to 107 Moore Street.1111902128Homes Avenue, Dor., Public way, from 105 Bowdoin Street to 87 Mt. Ida Road.111902128I - 67, 2 + 68 To - 136, 73 - 1471554302122 To - 136, 73 - 1471554302122 To - 136, 73 - 147I - 67, 2 + 68 To - 136, 73 - 1471554302122 To - 136, 73 - 1471554302122 To - 136, 73 - 147I - 67, 2 + 68 To - 136, 73 - 1491554302122 To - 136, 73 - 1471554302122 To - 136, 73 - 147I - 67, 2 + 68 To - 136, 73 - 1491554302122 To - 136, 73 - 1471653702126Homested Street, Na, Public way, from 50 St. Theresa Avenue to approximately 351 feet northeasterly.12771002121 To -136, 731317302125 To -136, 73Hooker Street, Dor, Public way, from 07 feet southwesterly.20146602132161317302125Mooker Street, Dor, Public way, from 07 feet southwesterly.20146602132161317302125Mooker Street, Dor, Public way, from 07 feet northeast of Windom Street.2771	Holyoke Street, B.P., Public way, from	12	8	7	10	02121	Gordon Avenue to the Stony Brook	18	12	5	8	02136
Homer Street, E.B., Fublic way, from 105 Byron Street to 107 Moore Street.111902128 EvenOdd14144702126 OtdHomes Avenue, Dor, Public way, from 105 Bowdoin Street to 87 Mt. Ida Road.1554302122 Otd1653702126 Even1 $1 - 67, 2 - 68$ T 0.5 7, 7 1471573302122 OtdHoughton Street, Dor, Public way, from 4 Pope's Hill Street to opposite 50 Victory Road.1653702126 OtdHomestead Street, Rox., Public way, from 79 Elm Hill Avenue to 360 Walnut Avenue.12871002121 Otd1653702126 ToHomewood Road, W.R., Public way, from 60 St. Theresa Avenue to approximately 351 feet roortheast of A North Harvard Street.271002127 T1002121 Otd1734702126 ToHooper Street, Dor, Public way, from opposite 30 Royal Street to approximately 378 feet northeast of Al North Harvard Street.271102129 T*Howard Place, Chsn., Private way, from 171 Eim Street, Dor,, Public way, from 120 Readed Street, Bri., Public way, from 171 Everett Street to southwesterly.1327302125 Otd*Hower Chreet, Dor, Public way, from 120 feet northeast of Windom Street.1734702126*Howard Place, Dor, Public way, from 120 feet northeast of Windom Street.1734702126	Avenue.	4	3	2	1	02116	Hosmer Street, Dor., Public way, from 1248	10	12	5	0	02150
Bowdoin Street to 87 Mt. Ida Road.11554302122149159157330212214915915933021221491591593302122149159159330212214915912971002121139, 220, 43297100212110919912771002121109199127710021211091991277100212110919912771002121109199127710021211091317302125*Hood Park Drive, Chsn., Private way, from 601317302125*Hood Park Drive, Chsn., Private way, from 175271102129*Hooper Street, Dor., Public way, from 1761347302125*Hooper Street, Dor., Public way, from 177251102129*Hooten Court, E.B., Private way, from 1761543302125*Hooten Court, E.B., Private way, from 170111902124Hopeskill Street, Dor., Public way, from 3261734702124Hopeskill Street, Dor, P		1	11	1	9	02128	Odd					
70 - 156, 73 - 147 149 - 15915733 $02122$ 149 - 159Road.16537 $02122$ 12Homestead Street, Rox., Public way, from 79 Elm Hill Avenue to 360 Walnut Avenue. 1 - 39, 2 - 38128710 $02121$ 109 - 199Houston Street, W.R., Public way, from opposite 65201266 $02132$ Homewood Road, W.R., Public way, from 60 St. Theresa Avenue to approximately 351 feet northeasterly.127710 $02121$ 109 - 199Howard Avenue, bor., Public way, from opposite 61613273 $02125$ Montriew Street.Hooker Street, Bri., Public way, from opposite 30 Royal Street to approximately 378 feet southwesterly.27111 $02129$ Hooten Court, E.B., Pivate way, from 171 Evertt Street to southeasterly.11119 $02124$ Hopedal Street, Dor., Public way, from 20 Melville Avenue to 25 Tremlett Street.17347 $02124$ Hopetal Street, Dor., Public way, from 120 feet northeast of Windom Street.22194 $02134$ Hopetal Road, H.P., Public way, from 24 Aspinwal Road of H.P., Public way, from 24 Aspinwal Road of H.P., Public way, from 24 Aspinwal Road of H.P., Public way, from 24 Kanad Road, H.P., Public way, from 24 Aspinwal Road of H.P., Public way, from 24 <td>Bowdoin Street to 87 Mt. Ida Road.</td> <td>15</td> <td>5</td> <td>4</td> <td>3</td> <td>02122</td> <td></td> <td></td> <td></td> <td></td> <td></td> <td></td>	Bowdoin Street to 87 Mt. Ida Road.	15	5	4	3	02122						
Honestial Street, Rox., Public way, from 79 Elm Hill Avenue to 360 Walnut Avenue. $1 \cdot 39, 2 \cdot 38$ $42 \cdot 200, 43 \cdot 99$ 	70 - 156, 73 - 147	15	7	3	3	02122	Road.	16	5	3	7	02122
In Hill Avenue, 10 300 wallt Avenue. $1 - 39, 2 - 38$ 12871002121 $42 - 200, 43 - 99$ 12971002121 $109 - 199$ 12771002121Howard Avenue, Dor., Public way, from opposite 616 Dudley Street to opposite 185St. Theresa Avenue to approximately 351 feet northeasterly.20146602132*Hood Park Drive, Chsn., Private way, from 480 Rutherford Avenue to approximately 753 feet southwesterly.271102129Hooker Street, Bri., Public way, from opposite 	Homestead Street, Rox., Public way, from 79	15	9	3	3	02122	opposite 65 Grayfield Avenue to 57	20	12	6	6	02132
42 - 200, 43 - 99 $12$ $9$ $7$ $10$ $02121$ opposite 616 Dudley Street to opposite 185 $109 - 199$ $12$ $7$ $7$ $10$ $02121$ opposite 616 Dudley Street to opposite 185Homewood Road, W.R., Public way, from 60 $12$ $7$ $7$ $10$ $02121$ Northeasterly. $20$ $14$ $6$ $6$ $02132$ *Hood Park Drive, Chsn., Private way, from 480 Rutherford Avenue to approximately 753 feet southwesterly. $2$ $7$ $1$ $1$ $02129$ Hooker Street, Bri., Public way, from opposite 30 Royal Street to approximately 378 feet northeast of 40 North Harvard Street. $22$ $1$ $9$ $4$ $02134$ Hooper Street, Dor., Public way, from 20 Melville Avenue to 25 Tremlet Street. $17$ $3$ $4$ $7$ $02124$ Hoopedale Street, Bri., Public way, from 171 Everett Street to southwesterly. $1$ $1$ $1$ $9$ $02124$ Hopedale Street, Dor., Public way, from 326 North Harvard Street to approximately 120 feet northeast of Windom Street. $22$ $1$ $9$ $4$ $02134$ Hopewell Road, H.P., Public way, from 24 Aspinwall Road to 17 Souther Avenue. $17$ $3$ $4$ $7$ $02124$ Hopewell Road, H.P., Public way, from $17$ $3$ $4$ $7$ $02124$ Hopewell Road, H.P., Public way, from $17$ $3$ $4$ $7$ $02124$ Howell Street, Dor., Public way, from 24 Aspinwall Road to 17 Souther Avenue. $17$ $3$ $4$ $7$ $02124$ <td></td> <td>12</td> <td>8</td> <td>7</td> <td>10</td> <td>02121</td> <td></td> <td>20</td> <td></td> <td>0</td> <td>0</td> <td>02102</td>		12	8	7	10	02121		20		0	0	02102
St. Theres Avenue to approximately 351 feet northeasterly.301317302125*Hood Park Drive, Chsn., Private way, from 480 Rutherford Avenue to approximately 753 feet southwesterly.271102129Hooker Street, Bri., Public way, from opposite 30 Royal Street to approximately 378 feet northeast of 40 North Harvard Street.271102129Hooper Street, Dor., Public way, from 20 Melvile Avenue to 25 Tremlett Street.1734702124Hooper Street, Bri., Public way, from 171 Everett Street to southwesterly.111902124Hopedale Street, Bri., Public way, from 172 Everett Street to approximately 120 feet northeast of Windom Street.111902128Hopestill Street, Dor., Public way, from 24 Aspinwall Road to 17 Southern Avenue.1734702124Hopewell Road, H.P., Public way, from24 T7302125Hopewell Road, H.P., Public way, from25 T433T3 <td></td> <td></td> <td></td> <td></td> <td></td> <td></td> <td>opposite 616 Dudley Street to opposite 185 Quincy Street.</td> <td>10</td> <td></td> <td>_</td> <td></td> <td></td>							opposite 616 Dudley Street to opposite 185 Quincy Street.	10		_		
20       14       6       6       02132         *Hood Park Drive, Chsn., Private way, from 480 Rutherford Avenue to approximately 753 feet southwesterly.       2       7       1       1       02129         Hooker Street, Bri., Public way, from opposite 30 Royal Street to approximately 378 feet northeast of 40 North Harvard Street.       2       7       1       1       02129         Hooper Street, Dor., Public way, from 20 Melville Avenue to 25 Tremlett Street.       22       1       9       4       02124         Hooper Street, Bri., Public way, from 20 Melville Avenue to 25 Tremlett Street.       17       3       4       7       02124         Hooper Street, Bri., Public way, from 20 Melville Avenue to 25 Tremlett Street.       17       3       4       7       02124         Hopedale Street, Bri., Public way, from 326 North Harvard Street.       1       1       1       9       02128         Hopestill Street, Dor., Public way, from 326 Aspinwall Road to 17 Southern Avenue.       2       1       9       02124         Howell Street, Dor., Public way, from 24 Aspinwall Road, H.P., Public way, from       2       1       9       02124         Hopewell Road, H.P., Public way, from       17       3       4       7       02124         Hopewell Road, H.P., Public way, from       2       1       9												
<ul> <li>*Hood Park Drive, Chsn., Private way, from 480 Rutherford Avenue to approximately 753 feet southwesterly.</li> <li>2 7 1 1 02129</li> <li>Hooker Street, Bri., Public way, from opposite 30 Royal Street to approximately 378 feet northeast of 40 North Harvard Street.</li> <li>22 1 9 4 02134</li> <li>Hooper Street, Dor., Public way, from 20 Melville Avenue to 25 Tremlett Street.</li> <li>17 3 4 7 02124</li> <li>Howard Place, Chsn., Private way, from 17 Everett Street to southwesterly.</li> <li>1 1 1 9 02129</li> <li>Howard Street, Rox., Public way, from 148 Gerard Street.</li> <li>Hopedale Street, Bri., Public way, from 326 North Harvard Street.</li> <li>Hopedale Street, Bri., Public way, from 22 1 9 4 02134</li> <li>Hopestill Street, Dor., Public way, from 24 Aspinwall Road to 17 Southern Avenue.</li> <li>Hopewell Road, H.P., Public way, from</li> </ul>		20	14	6	6	02132	78 - 130	13	4	7	3	02125
Hooker Street, Bri., Public way, from opposite 30 Royal Street to approximately 378 feet northeast of 40 North Harvard Street.2219402134Hooper Street, Dor., Public way, from 20 Melville Avenue to 25 Tremlett Street.2219402134*Hooten Court, E.B., Private way, from 171 Everett Street to southwesterly.111902128Hopedale Street, Bri., Public way, from 326 North Harvard Street to approximately 120 feet northeast of Windom Street.111902124Hopestill Street, Dor., Public way, from 24 Aspinwall Road to 17 Southern Avenue.211902124Hopewell Road, H.P., Public way, from243302125Hopewell Road, H.P., Public way, from2434702124	480 Rutherford Avenue to approximately 753						178 - 214					
northeast of 40 North Harvard Street.2219402134Howard Avenue to approximately 205 feet northwesterly.1327302125Hooper Street, Dor., Public way, from 20 Melville Avenue to 25 Tremlett Street.1734702124Howard Avenue to approximately 205 feet northwesterly.1327302125Hooten Court, E.B., Private way, from 171 Everett Street to southwesterly.111902124Howard Street, Dor., Public way, from 148 Gerard Street to 134 Hampden Street.8371002119Hopedale Street, Bri., Public way, from 326 North Harvard Street to approximately 120 feet northeast of Windom Street.2219402134Howe Terrace, Dor., Public way, from opposite 45 Howe Street to southeasterly.1543302125Hopestill Street, Dor., Public way, from 24 Aspinwall Road to 17 Southern Avenue.1734702124Howell Street, Dor., Public way, from 120 Boston Street to 749 Dorchester Avenue.782302125	Hooker Street, Bri., Public way, from opposite	2	7	1	1	02129	Elm Street to southeasterly.	2	5	1	1	02129
Melville Avenue to 25 Tremlett Street.1734702124Howard Street, Rox., Public way, from 148 Gerard Street, Rox., Public way, from 148 Gerard Street, Dor., Public way, from 117 Hancock Street to Howe Terrace.8371002119Hopedale Street, Bri., Public way, from 326 North Harvard Street to approximately 120 feet northeast of Windom Street.111902128Howe Street, Dor., Public way, from 117 Hancock Street to Howe Terrace.1543302125Hopestill Street, Dor., Public way, from 24 Aspinwall Road to 17 Southern Avenue.1734702124Howell Street, Dor., Public way, from 120 Boston Street to 749 Dorchester Avenue.782302125	northeast of 40 North Harvard Street.	22	1	9	4	02134	Howard Avenue to approximately 205 feet	13	2	7	3	02125
<b>Hooten Court,</b> E.B., Private way, from 1/1 Everett Street to southwesterly.111902128 <b>Hopedale Street,</b> Bri., Public way, from 326 North Harvard Street to approximately 120 feet northeast of Windom Street.111902128 <b>Hopestill Street,</b> Dor., Public way, from 24 Aspinwall Road to 17 Southern Avenue.2219402134Howe Street, Dor., Private way, from opposite 45 Howe Street to southeasterly.1543302125 <b>Hopewell Road,</b> H.P., Public way, from1734702124Howell Street, Dor., Public way, from 120 Boston Street to 749 Dorchester Avenue.782302125	Melville Avenue to 25 Tremlett Street.	17	3	4	7	02124		8	3	7	10	02119
Hopedale Street, Bri., Public way, from 326 North Harvard Street to approximately 120 feet northeast of Windom Street.2219402134*Howe Terrace, Dor., Private way, from opposite 45 Howe Street to southeasterly.1543302125Hopestill Street, Dor., Public way, from 24 Aspinwall Road to 17 Southern Avenue.1734702124Howell Street, Dor., Public way, from 120 Boston Street to 749 Dorchester Avenue.782302125	Everett Street to southwesterly.	1	1	1	9	02128	Howe Street, Dor., Public way, from 117					
Aspinwall Road to 17 Southern Avenue.1734702124Note: Select, Boil, Fable way, fromHopewell Road, H.P., Public way, from1734702124	North Harvard Street to approximately 120	22	1	9	4	02134	*Howe Terrace, Dor., Private way, from		·			
		17	3	4	7	02124		7	8	2	3	02125
		18	5	5	8	02126						

Street	Wd	Prec	Dist	PWI	D Zip	Street	Wd	Prec	Dist	PWI	) Zip
Howes Street, Dor., Public way, from 969 Dorchester Avenue to 8 Pleasant Street. Odd	13	7	3	3	02125	*Hummingbird Lane, W.R., Private way, from West Main Street to northwest of Lark Drive.	14	9	4	7	02124
Even	13	8	3	3	02125	Humphreys Place, Dor., Public way, from 49					
Howitt Road, W.R., Public way, from 195 Bellevue Street to 140 St. Theresa Avenue. 1 - 79, 2 - 30	20	14	6	6	02132	Humphreys Street to approximately 350 feet northwesterly.	7	10	7	3	02125
32 - 64 64 - 80	20 20	10 5	6 6	6 6	02132 02132	<b>Humphreys Street</b> , Dor., Public way, from opposite 693 Dudley Street to 83 East Cottage Street.	7	10	7	3	02125
Howland Street, Rox., Public way, from 180 Harold Street to 615 Warren Street. 1 - 23, 2 - 24	12	2	7	10	02121	Hunnewell Avenue, Bri., from 14 Champney Street to the Boston and Newton Boundary Line.					
25 - 99, 26 - 100 102 - 128, 103 - 129	12 12	9 8	7 7	10 10	02121 02121	Public way, from 14 Champney Street to 29 Burton Street.					
<b>Hoyt Street,</b> Dor., from 1246 Dorchester Avenue to approximately 327 feet southeasterly.						*Private way, from 32 Burton Street to the Boston and Newton Boundary Line.	22	13	9	4	02135
Public way, from 1246 Dorchester Avenue to approximately 327 feet southeasterly. *Private way, from the rear of 1246						Hunter Street, Chsn., Public way, from near 15 Bunker Hill Street to Vine Street between Decatur Street and Moulton Street.	2	2	1	1	02129
Dorchester Avenue to approximately 46 feet southeasterly.	15	6	3	3	02125	*Hunter Street, W.R., Private way, from 36 Florian Street to 370 Hyde Park Avenue.	19	12	6	2	02131
Hubbard Street, W.R., Public way, from 180 Chestnut Avenue to 207 Lamartine Street.	19	4	6	2	02130	Huntington Avenue, B.P., Rox., Public way, from 230 Dartmouth Street to the Boston and Brookline Boundary Line.					
<b>Hubbardston Road,</b> Dor., Public way, from 135 Savin Hill Avenue to approximately 396 feet southwesterly.	13	10	3	3	02125	1 - 53, 2 - 144 55 - 149	4 4	2 2	2 2 7	1 1	02116 02199
<b>Huckins Street,</b> Rox., Public way, from 30 Blue Hill Avenue to opposite 14 Dennis Street.						150 - 242, 151 - 245 244 - 370, 247 - 369 387 - 505, 406 - 576 511 - 721, 584 - 634	4 4 4 4	5 8 9 10	7 7 7 8	1/10 10 10 10	02115 02115 02115 02115 02115
Odd Even	8 8	5 7	7 7	3 3	02119 02119	636 - 672 682	10 10	1 2	8 8	10 10	02115 02115
<b>Hudson Street,</b> B.P., Public way, from 67 Beach Street to opposite 249 Harrison Avenue.	3	8	2	1	02111	690 - 782, 727 - 779 783 - 929, 784 - 834 836 - 926	10 10 10	3 4 8	8 8 8	10 10 10	02115 02115 02115
Hulbert Street, Rox., Public way, from 91 Regent Street to 113 Regent Street.	9	5	7	10	02119	Huntington Avenue, H.P., Public way, from 21 Collins Street to between 961 and 977 River Street.					
Hull Street, B.P., Public way, from 600 Commercial Street to 178 Salem Street. 1 - 73, 2 - 54	3	2	1	1	02113	216 - 396, 219 - 387 404 - 500, 405 - 495	18 18	8 15	5 5	10 10	02136 02136
58 - 80 Hull Street Court, B.P., Private way, from 4	3	3	1	1	02113	<b>Huntington Road,</b> Bri., Private way, from opposite 5 Glenley Terrace to the Boston and Newton Bounday Line.	22	4	9	4	02135
Hull Street to southwesterly. *Humarock Way, H.P., Private way, from 220	3	2	1	1	02113	Huntoon Street, Dor., from 18 Medway Street to northeast of 40 Butler Street.					
Wood Avenue to northeasterly. Humboldt Avenue, Rox., Public way, from	18	6	5	8	02136	Public way, from 18 Medway Street to 43 Butler Street. *Private way, from 40 Butler Street to					
108 Seaver Street to 132 Walnut Avenue. 1 - 41, 2 - 36	12	3	7	10	02119	northeasterly. Hurd's Lane, Chsn., Public way, from 39	17	13	3	7	02124
38 - 90 43 - 67 69 - 79	12 12 12	6 5 2	7 7 7	10 10 10	02119 02119 02119	Harvard Square to 58 Main Street.	2	1	1	1	02129
81 - 153A, 98 - 160 155 - 209	12 12	2 8	7 7	10 10	02121 02121	<b>Hurlcroft Avenue,</b> Dor., Public way, from 2005 Dorchester Avenue to approximately 282 feet northwesterly.	17	4	3	7	02124
162 - 224, 211 - 249 226 - 294, 257 - 293	12 12	9 7	7 7	10 10	02121 02121	Huron Circle, Dor., Public way, from 372 Gallivan Boulevard to 372 Gallivan					
<b>Humboldt Court,</b> Rox., Public way, from opposite 65 Humboldt Avenue to approximately 215 feet southeasterly and northeasterly.	12	5	7	10	02119	Boulevard. <b>Huron Path</b> , Dor., Public way, from opposite 41 Huron Circle, running parallel with the	16	11	3	7	02124
<b>Humboldt Place, S.B.</b> , Private way, from opposite 542 Dorchester Avenue to	-	,	2	~	02127	M.B.T.A. Railroad to 27 Beale Street. Hutchings Street, Rox., Public way, from 99	16	11	3	7	02124
southwesterly. <b>Humes Road,</b> Dor., Public way, from 495	7	6	2	5	02127	Elm Hill Avenue to 250 Harold Street. 1 - 107, 2 - 10 109 - 137, 112 - 134	12 12	7 9	7 7	10 10	02121 02121
Ashmont Street to 50 Nahant Avenue.	16	9	3	7	02122	I					

Street	Wd Prec Dist PWD Zip Street	Wd	Prec	Dist	PWI	) Zip
<ul> <li>Hutchinson Street, Dor., from 329 Gallivan Boulevard to approximately 139 feet southeast of 36 Brookvale Street.</li> <li>Public way, from 329 Gallivan Boulevard to 36 Brookvale Street.</li> <li>*Private way, from 36 Brookvale Street to approximately 139 feet southeasterly.</li> </ul>	Hyde Park Avenue, H.P., W.R., Public way, from 3724 Washington Street at Tower Street to approximately 290 feet southwest of 25 Millstone Road.         16       11       3       7       02124         16       11       3       7       02124         16       11       3       7       02124         16       11       3       7       02124         16       11       3       7       02124         16       11       3       7       02124         16       11       3       7       02124         16       11       3       7       02124         16       11       3       7       02124         16       11       3       7       02124         16       11       3       7       02124         16       11       3       7       02124         16       11       3       7       02124         16       11       3       7       02124         16       11       290, 38 - 300       2       -36         303 - 335, 306 - 336       337 - 439, 338 - 410       416 - 604, 441 - 593         597 - 749, 610 - 748       750 - 873, 752	19 11 19 18 18 18 18 18 18 18 18	7 8 12 7 8 8 14 13 18 20	666655555555555555555555555555555555555	2 2 2 2 2 2 8 8 8 8 8 8 8 8 8 8 8 8 8 8	02130 02130 02131 02131 02131 02136 02136 02136 02136



Street	Wd	Prec	Dist	PWI	D Zip	Street	Wd	Prec	Dist	PWI	D Zip
<b>I Street,</b> S.B., Public way, from 1520 Columbia Road to 485 East First Street. 1 - 69, 2 - 102 81 - 95	6 6	5 4	2 2 2	5 5	02127 02127	<b>Ipswich Street,</b> B.P., Rox., Public way, from 1091 Boylston Street to 1249 Boylston Street. 2 - 30 105 - 203, 134 - 160	5 5	10 2	8 8	10 10	02215 02215
101 - 149, 104 - 146 151 - 225, 154 - 212	6 7	6 2	2 2	5 5	02127 02127	<b>Irena Road,</b> Dor., Public way, from between 977 and 1001 Adams Street to approximately	16	11	2	7	02124
<b>Ida Street,</b> E.B., Public way, from 6 Brigham Street to Ruth Street at the rear of 6 Brigham Street.	1	1	1	9	02128	160 feet northwesterly. <b>Irene Lowney Lane,</b> H.P., Public way, from 1224 Hude Park Avanue to approximately 145	16	11	3	7	02124
Idaho Street, Dor., Public way, from opposite 213 Manchester Street to 121 River Street.	17	14	3	7	02126	1234 Hyde Park Avenue to approximately 145 feet northeasterly. Odd	18	13	5	8	02136
Iffley Road, W.R., Public way, from 451 Walnut Avenue to 3190 Washington Street.	11	5	7	2	02130	Even Irma Street, Dor., Public way, from 186	18	18	5	8	02136
<b>Imbaro Road,</b> H.P., Public way, from Neponset Valley Parkway at the rear of 1724 River Street to approximately 400 feet southwest of 34 Norton Street. <b>Note;</b> the portion of Imbaro Road, from						<ul> <li>Callender Street to 195 Woodrow Avenue.</li> <li>*Iron Street, S.B., Private way, from A Street between Mt. Washington Way and Richards Street to Medallion Avenue.</li> <li>Iroquois Street, Rox., Public way, from 149</li> </ul>	14 6	12	4 2	7 5	02124 02210
Bunker Street to Neponset Valley Parkway, is pedestrian access only. <b>Imrie Road, Bri., Public way, from 526</b>	18	19	5	8	02136	Calumet Street at Judge Street to Sachem Street at Waymount Street opposite Wait Street between Hillside Street and Parker Hill					
Cambridge Street to approximately 60 feet southeast of 2 High Rock Way at the Stanley A. Ringer Playground. 1 - 7, 2 - 42	21	6	9	4	02134	Avenue. 1 - 79, 2 - 76 80 - 88, 81 - 87	10 10	5 4	8 8	10 10	02120 02120
17 - 49 Independence Drive, W.R., Public way, from	21	7	9	4	02134	Irving Street, B.P., Public way, from 218 Cambridge Street to 45 Myrtle Street. Odd	5	4	0	1	02114
685 Veterans of Foreign Wars Parkway to the Boston and Brookline Boundary Line.	20	20	6	6	02167	Even Irving W. Adams Park, W.R., bounded by	5 3	4 6	8 1	1 1	02114 02114
<b>India Street,</b> B.P., Public way, from the John F. Fitzgerald Expressway Surface Road at Atlantic Avenue to 131 State Street.						<ul> <li>Poplar Street, South Street and Washington Street.</li> <li>*Irwin Avenue, H.P., Private way, from 55</li> </ul>	20	2	5	6	02131
1 - 5 21 - 47 48	3 3 3	6 6 6	1 1 1	1 1 1	02110 02110 02109	Farrar Avenue, Rox., Public way, from 109	18	8	5	8	02136
49 - Out. Industrial Drive, H.P., Private way, from	3	6	1	1	02109	Blue Hill Avenue to approximately 315 feet northwesterly.	12	4	7	3	02119
below Milton Street, near its junction with Neponset Valley Parkway and Sprague Street to the Boston and Dedham Boundary Line.	18	20	5	8	02136	<b>Isabella Street,</b> B.P., Public way, from 131 Arlington Street to 200 Columbus Avenue.	5	1	2	1	02116
<b>Ingleside Street,</b> Rox., Public way, from 208 Blue Hill Avenue to between 86 and 108 Dacia Street.	13	1	7	3	02125	Island Street, Rox., Public way, from 895 Massachusetts Avenue to Reading Street. 1 - 63, 2 - 74 65 - 155, 76 - 154	8	3	7 7	10 10	02119 02119
<b>*Inman Street,</b> S.B., Private way, from 451 D Street to southeasterly.	6	1	2	5	02127	<b>Island View Place</b> , Dor., Private way, from North Point Drive to Peninsula Place.	13	3	3	5	02125
Intervale Street, Dor., Rox., Public way, from 284 Columbia Road to 570 Warren Street. 1 - 27, 2 - 22	12	2	7	3	02121	<b>Islington Street,</b> Bri., Public way, from opposite 20 Armington Street to 254 Brighton Avenue.	21	6	9	4	02134
30 - 220, 35 - 219 *Intervale Terrace, Dor., Private way, from	14	1	4	3	02121	<b>Islington Terrace,</b> Bri., Private way, from opposite 26 Armington Street to northeasterly.	21	6	9	4	02134
<ul><li>102 Intervale Street to northeasterly.</li><li>Inwood Street, Dor., Public way, from opposite 10 Norton Street to 15 Olney Street.</li></ul>	14 15	1 2	4 4	3	02121 02125	Itasca Street, Dor., Public way, from 682 Cummins Highway to 78 Mattapan Street. 1 - 173, 2 - 174	18	3	5	7	02126
<b>Iona Street,</b> W.R., Public way, from 106 Beech Street to 330 Belgrade Avenue.	20	8	5	6	02131	179 - 279, 180 - 280 <b>*Ivanhoe Street,</b> B.P., Private way, from 46	18	21	5	, 7	02120
<b>Iowa Street,</b> Dor., Public way, from 116 Dakota Street to 109 Westville Street.	15	5	4	3	02124	Upton Street, W.R., Public way, from 20 Dent	9	1	4	1	02118
* <b>Ipswich Place,</b> E.B., Private way, from 223 Everett Street to southwesterly.	1	1	1	9	02128	Street to opposite 92 Temple Street.	20	13	6	6	02132
				,	52120	*Ivy Lane, Bri., Private way, from North Harvard Street to South Campus Drive.	22	1	9	4	02134




Street	Wd	Prec	Dist	PWI	D Zip	Street	Wd	Prec	Dist	PWI	D Zip
<ul> <li>*Jackson Avenue, B.P., Private way, from 75 Charter Street to 500 Commercial Street.</li> <li>Jackson Avenue, Bri. Note; see William Jackson Avenue.</li> </ul>	3	2	1	1	02113	James J. Storrow Memorial Drive, B.P., from David G. Mugar Way to Soldiers Field Road near University Road. Note; this is a park road, under the care,					
*Jackson Place, B.P., Private way, from 10						control and custody of the D.C.R. James O'Neill Street, S.B., Public way, from	5/21				
Winter Street to southwesterly. Jackson Square, Bri., at the junction of	3	8	2	1	02108	Columbia Road between Mercer Street and Old Colony Avenue to Patterson Way.	7	6	2	5	02127
Chestnut Hill Avenue, Union Street and Winship Street.	21	13	9	4	02135	Jamestown Terrace, Dor., Public way, from 27 Dania Street to approximately 130 feet	10	1		7	00106
<b>Jackson Square,</b> Bri., at the junction of Dunboy Street and Perthshire Road.	22	7	9	4	02135	southeasterly. Jan Karski Way, S.B., Public way, from	18	1	4	7	02126
Jackson Street, H.P., Private way, from 21 Factory Street to Folsom Street at Dana Avenue.	18	18	5	8	02136	Enterprise Street to Frontage Road at the Southeast Expressway.	7	8	2	3	02125
Jacob Street, Dor., Public way, from opposite						*Jarvis Place, Rox., Private way, from 106 George Street to northeasterly.	8	5	7	10	02119
126 Ballou Avenue to 32 Jones Avenue. Jacobbe Road, E.B.	14	13	4	7	02124	*Jason Terrace, S.B., Private way, from 123 G Street to westerly.	7	3	2	5	02127
Note; see Monsignor Albert J. Jacobbe Road. Jacqueline Road, W.R., Public way, from						Jay Street, S.B., Public way, from 534 East Fifth Street to approximately 85 feet northerly.		6	6	2	5
opposite 49 Ansonia Road to opposite 31 Birchland Avenue. Jaeger Terrace, W.R., Public way, from 285	20	16	6	6	02132	*Jeanne Drive, Dor., Private way, from 22 Beechwood Street to opposite 209 Geneva Avenue.	14	1	4	3	02121
Pond Street to approximately 353 feet northerly and northeasterly.	19	2	6	2	02130	Jeffers Street, W.R., Public way, from 25 Alpheus Road to 2 Bateman Street.	18	22	5	8	02131
Jalleison Street, H.P., Private way, from near and opposite 940 American Legion Highway	10	0	-	0	00126	*Jefferson Avenue, Chsn., Private way, from 3 Bartlett Street to 166 Bunker Hill Street.	2	4	1	1	02129
to 72 Navarre Street. *Jamaica Place, W.R., Private way, from 224 Arborway to 55 Jamaica Street.	18	8	5	8	02136	Jefferson Street, B.P., Public way, from 8 Fayette Street to opposite 350 Tremont Street at Charles Street South.	5	1	2	1	02116
<b>Note;</b> there is a branch to Jamaica Place, from 1 Jamaica Place to southwesterly.	11	9	6	2	02130	<ul> <li>*Jeffrey Street, B.P., Private way, from opposite 79 East Canton Street to near 75 East</li> </ul>	3	1	2	1	02110
Jamaica Street, W.R., Public way, from 97 South Street to 97 South Street. 1 - 97, 18 - 104	11	0	C	2	02120	Dedham Street.	8	1	2	1	02118
2 - 16	11 11	9 10	6 6	2 2	02130 02130	Jeffries Street, E.B., Public way, from 300 Marginal Street to 389 Maverick Street.	1	1	1	9	02128
Jamaicaway, Rox., W.R., from 914 Huntington Avenue to 116 Prince Street. Note; this is a park road, under the care,						Jenkins Street, S.B., Public way, from 326 Dorchester Street to 287 Old Colony Avenue.	7	6	2	5	02127
control and custody of the D.C.R. 2 - 220	10	8	8	2	02130	Jennett Avenue, W.R., Public way, from 533 La Grange Street to opposite 76 Potomac Street.	20	12	6	6	02132
224 - 252 From Lochstead Avenue to Perkins Street, Odd.	10 19	9 3	6 6	2 2	02130 02130	<b>*Jenton Way</b> , B.P., Private way, from 55 Batterymarch Street to 274 Franklin Street.	3	6	1	1	02110
332 - 414 From Burroughs Street to Lochstead	19	3	6	2	02130	Jerome Street, Dor., Public way, from opposite 26 Everett Avenue to 26 Hancock Street.	10	-	-	2	00105
Avenue, Odd. 424 - 480 From Burroughs Street to Orchard	19 19	5 5	6 6	2 2	02130 02130	1 - 11, 2 - 26 13 - 27	13 13	5 6	7 3	3 3	02125 02125
Street, Even. From Orchard Street to Prince Street,	19	8	6	2	02130	<b>Jersey Street,</b> B.P., Public way, from opposite 65 Brookline Avenue to 95 Park Drive.	5	2	8	1	02215
Even. North side only, Odd.	19 19	9 3	6 6	2 2	02130 02130	Jerusalem Place, B.P., Private way, from 112 Salem Street to southwesterly.	3	4	1	1	02113
<ul> <li>*Jamaicaway Court, W.R., Private way, from between 434 and 476 Jamaicaway to opposite 31 Lakeville Road.</li> <li>*James Street, W.R., Private way, from between 427 and 495 Cummins Highway</li> </ul>	19	5	6	2	02130	Jeshurun Street, W.R., from opposite 321 Grove Street to southeasterly. Public way, from opposite 321 Grove Street to approximately 646 feet northeasterly. *Private way, from the end of the public way to					
between Mt. Calvary Road and Pleasantview Street to southwesterly.						southeasterly. Jess Street, W.R., Public way, from 9 Porter Stre	20 et	3	6	6	02132
<b>Note;</b> this street, is an entrance to Oak Lawn Cemetery.	18	8	5	2	02131	to approximately 229 feet southwesterly. Jette Court, Bri., Private way, from opposite 12	11	6	6	2	02130
						Fidelis Way to opposite 34 Fidelis Way.	21	9	9	4	02135

Street	Wd	Prec	Dist	PWI	) Zip	Street	Wd	Prec	Dist	PWI	D Zip
Jewett Street, W.R., Public way, from opposite 15 Mt. Hope Street to 29 Neponset Avenue.	18	7	5	2	02131	*Johnson Avenue, Rox., Private way, from opposite 8 Buckley Avenue to 306 Centre Street.	10	7	6	10	02130
Jewish War Veterans Drive, W.R., from Forest Hills Entrance Drive to Forest Hills						Johnson Square, B.P. Note; see Francis B. Johnson Square.					
Entrance Drive. <b>Note;</b> this is a park road, under the care, control and custody of the Boston Parks and Recreation Department.	12	7	7	2	02130	Johnson Street, W.R., Public way, from 67 Baker Street to 85 Baker Street. Note; there is a branch to Johnson Street, from 56 Johnson Street to Miami Avenue.	20	16	6	6	02132
<b>Jimmy Fund Way</b> , Rox., Public way, from opposite 43 Binney Street to 440 Brookline Avenue.	4	10	8	10	02215	<b>Johnson Terrace,</b> Dor., Public way, from 40 Woodrow Avenue to approximately 186 feet southeasterly at the M.B.T.A. Railroad.	14	10	4	7	02124
Joan Road, H.P., Public way, from 19 Dodge Road to 5 Leighton Road.	18	19	5	8	02136	Johnston Road, Dor., Public way, from 1089 Blue Hill Avenue to 492 Harvard Street.	14	11	4	7	02124
<b>Jo-Anne Terrace,</b> Dor., Public way, from 903 Adams Street to approximately 300 feet southwesterly.	16	11	3	7	02124	Johnswood Footway, W.R., Public way, from opposite 44 Johnswood Road at the rear of 144 Cummins Highway to 7 Sherwood Street.	19	10	5	2	02121
John A. Andrew Street, W.R., Public way, from opposite 113 Carolina Avenue to 11 Newbern Street.	19	6	6	6	02130	Johnswood Road, W.R., Public way, from 14 Prospect Avenue to 14 Prospect Avenue.	19	10	5	2	02131
John Alden Road, W.R., Public way, from 232 La Grange Street to St. Theresa Avenue						Joiner Street, Chsn., Public way, from opposite 75 Constitution Road to 23 Park Street.	2	1	1	1	02129
between Howitt Road and Myles Standish Road. John Eliot Square, Rox., at the junction of Bartlett Street, Centre Street, Dudley Street,	20	5	6	6	02132	Jones Avenue, Dor., Public way, from 27 Ballou Avenue to 16 Mascot Street. 1 - 31 2 - 54, 33 - 35	14 14	10 13	4 4	7 7	02124 02124
Highland Street and Roxbury Street. <b>Note;</b> within John Eliot Square, is the Veterans Memorial Circle Safety Island.	9	5	7	10	02119	Jones Avenue Footway, Dor., Public way, from 28 Ballou Avenue to 197 Norfolk Street. From Ballou Avenue to the M.B.T.A. Railroad.	14	12	4	7	02124
John F. Fitzgerald Expressway, B.P., Chsn., Rox., from the vicinity of City Square (in Charlestown) to its connection with the						From Norfolk Street to the M.B.T.A. Railroad.	14	13 7	4	7 7	02124
General Casimir Pulaski Skyway in the vicinity of Massachusetts Avenue and Southampton Street, also with a connection north of Causeway Street to David G. Mugar						Jordan Road, Bri., Public way, from 249 Corey Road to the Boston and Brookline Boundary Line.	21	8	9	4	02146
Way and another connection from the vicinity of City Square (in Charlestown) to the Tobin						*Joseph Court, Rox., Private way, from 6 Bickford Avenue to northwesterly.	10	6	6	10	02120
Bridge. <b>Note;</b> portions of the John F. Fitzgerald Expressway are surface roads, from New						<b>Joseph Street,</b> Dor., Public way, from 89 Brent Street to 100 Welles Avenue.	10	3	3	7	02124
Chardon Street to High Street and from Summer Street to Kneeland Street. <b>Note;</b> this expressway, is under the care, control and custody of the MassDOT.						<b>Joseph Agri Street,</b> S.B., Public way, from opposite 267 Old Colony Avenue to Reverend Richard A. Burke Street between Dorchester Street and Patterson Way.	7	5/6	2	5	02127
John F. Gilmore Bridge, from Austin Street (in the City of Boston) to Monsignor McGrath Highway (in the City of Cambridge).						Joseph F. Sullivan Square, Bri., at the junction of Blenford Road, Colborne Road, Melton Road and Nottingham Road.	21	3/11	9	4	02135
<b>Note;</b> this bridge, is under the care, control and custody of the D.C.R.	2	1	1	1	02129	Joseph Warren Square, Rox., at the junction of Regent Street, St. James Street an Warren Street.	12	1	7	10	02119
John F. Lindsay Square, B.P., at the junction of Causeway Street, Lomasney Way, Merrimac Street and Staniford Street	3	6	1	1	02114	<b>Josephine Street,</b> Dor., Public way, from 14 Ditson Street to 450 Geneva Avenue.	15	8	3	3	02122
John T. Marr Bridge, Dor., from 120 Savin Hill Avenue near Sydney Street to 126 Savin Hill Avenue near Hubbardston Road. Note; this bridge, is under the care, control and custody of the MassDOT.	13	10	3	3	02125	Joslin Place, Rox., Public way, from opposite 440 Brookline Avenue to Pilgrim Road between Deaconess Road and Longwood Avenue.	3	10	8	10	02215
Johnny Court, B.P., Public way, from 219						*Joy Place, B.P., Private way, from opposite 1 Joy Street to northeasterly.	5	3	8	1	02108
Harrison Avenue to Maple Place. <b>Johnray Road,</b> H.P., Private way, from 713 River Street to northwesterly.	3 18	8 5	2 5	1 8	02111 02126	<b>Joy Street</b> , B.P., Public way, from 34 Beacon Street to 172 Cambridge Street. 1 - 7, 2 - 6	5	3	8	1	02108
						8 - 24, 9 - 25 32 - 90, 33 - 91	5 3	3 6	8 8	1 1	02114 02114

Street	Wd	Prec	Dist	PWI	D Zip
<b>Joyce Road,</b> H.P., Public way, from near 48 George Street to opposite 247 Wood Avenue.	18	6	5	8	02136
*Joyce-Hayes Way, S.B., Private way, from Flaherty Way to opposite 51 West Seventh Street.					
Odd Even	6 6	2 1	2 2	5 5	02127 02127
<b>Joyce Kilmer Road,</b> W.R., Public way, from 60 Baker Street to 65 Northdale Road.	20	16	6	6	02132
*Judge Street, Rox., Private way, from 149 Calumet Street to 210 Parker Hill Avenue.	10	5	8	10	02115
Judson Street, Dor., Public way, from 28 Brookford Street to 46 West Cottage Street.	13	1	7	3	02125
<b>Julian Street,</b> Rox., Dor., Public way, from 156 Blue Hill Avenue to 63 Howard Avenue.	13	1	7	3	02125
<b>Juliette Street,</b> Dor., Public way, from 12 Fox Street to Linden Street at Ronan Park.	15	9	3	3	02122
June Street, W.R., from 437 Beech Street to Blue Ledge Drive.					
Public way, from 437 Beech Street to approximately 426 feet southwesterly. Private way, from the end of the public way to Blue Ledge Drive.	18	11	5	6	02131
<b>Juniper Street,</b> Rox., Public way, from between 3 and 16 Cedar Street to 12 Thornton Street.	9	5	7	10	02119
Juniper Terrace, Rox., Public way, from 29 Juniper Street to 2609 Washington Street.	9	5	7	10	02119
Justin Road, Bri., Public way, from 41 Atkins Street to 30 Bigelow Street.	22	13	9	4	02135
*Justinian Way, Bri., Private way, from 115 Litchfield Street to Telford Street.			_		
1 - 10 11 - 20	22 22	2 5	9 9	4 4	02135 02135


Street



Street	Wd	Prec	Dist	PWI	D Zip	Street	Wd	Prec	Dist	PWD	Zip
<b>K</b> Street, S.B., Public way, from 1612 Columbia Road to Power House Street.		-	2	~	02127	Kenberma Road, Dor., Public way, from 7 Elwyn Road to 443 Washington Street.	17	1	4	3	02124
1 - 247, 2 - 246 258 - 308, 267 - 305	6 6	5 6	2 2	5 5	02127 02127	Kendall Street, B.P., Public way, from					
311 - 383, 312 - 384 389 - 417, 390 - 410	7 7	2 1	2 2	5 5	02127 02127	Shawmut Avenue between Hammond Street and Lenox Street to Lenox Street near Tremont Street.	9	3	7	1	02118
<b>*K Street Place,</b> S.B., Private way, from 210 K Street to easterly.	6	5	2	5	02127	Kenilworth Street, Rox., Public way, from 27 Dudley Street to 69 Dudley Street.	9	5	7	10	02119
*Kalada Park, Rox., Private way, from 30 Holborn Street to northeasterly.	12	6	7	10	02121	Kenmare Road, Dor., Public way, from 478 Gallivan Boulevard to 236 Minot Street.	16	11	3	7	02124
Kane Street, Dor., Public way, from 51 Bellevue Street to 52 Stanley Street.	15	1	3	3	02125	<b>Kenmore Square,</b> B.P., at the junction of Beacon Street and Commonwealth Avenue.	5	10	8	10	02215
<b>Kardon Road,</b> H.P., Public way, from opposite 5 Dietz Road to approximately 300 feet southeasterly.	18	19	5	8	02136	Kenmore Street, B.P., Public way, from 496 Commonwealth Avenue to 545 Newbury Street.	5	10	8	10	02215
Karski Way, S.B. Note; see Jan Karski Way.						Kennebec Street, Dor., H.P., from near and	5	10	0	10	02215
<b>Kavanaugh Way,</b> Rox., Public way, from 9 Holborn Street to approximately 138 feet southwesterly.	12	6	7	10	02121	opposite 59 Currier Street to 69 Mariposa Street. Public way, from 69 Mariposa Street to 615 Cummins Highway.					
Keane Road, W.R., Public way, from 335 Corey Street to opposite 670 Veterans of Foreign Wars Parkway.	20	20	6	6	02132	*Private way, from 610 Cummins Highway to approximately 200 feet northeast of Canaan Street and after an interval, from a point approximately 548 feet southwest of					
Keany Square, B.P., at the junction of Causeway Street, Endicott Street and North						Currier Street to near and opposite 59 Currier Street.	18	2	5	7	02126
Washington Street. Kearsarge Avenue, Rox., Public way, from	3	2	1	1	02114	1 - 81, 2 - 80 84 - 210, 85 - 205 220 - 274, 223 - 275	18 18 18	3 21 6	5 5 5	7 7/8 7	02126 02126 02126
90 Warren Street to 20 Winthrop Street. Keegan St. Rox., Public way, from 121	12	1	7	10	02119	Kenneth Street, W.R., Public way, from 59 Beech Street to 64 Stratford Street.	20	11	6	6	02132
Hampden Street to approximately 590 feet northwest of 10 Adams Street.	8	3	7	10	02119	Kenney Street, Rox., Public way, from 83 Day Street to approximately 498 feet					
Keenan Road, Bri., Public way, from 265 Market Street to 32 Ryan Road.	22	12	9	4	02135	northwesterly. <b>Kenrick Street,</b> Bri., Public way, from 172	10	8	8	2	02130
<b>Keith Street,</b> W.R., Public way, from 447 Baker Street to 672 La Grange Street.	20	17	6	6	02132	Lake Street to the Boston and Newton Boundary Line. 1 - 57	22	10	9	4	02135
Kelly Square, E.B. Note; see William C. Kelly Square.						2 - 200 71 - 199	22 22 22	8 4	9 9	4 4	02135 02135 02135
<b>Kelley Court,</b> Bri., Public way, from 474 Western Avenue to approximately 270 feet southeasterly.	22	5	9	4	02135	Kensington Park, Rox., Public way from opposite 10 Rockland Street near Sherman Street to approximately 228 feet					
*Kelley Court, Chsn., Private way, from 10 Hill Street to 340 Medford Street.	2	5	1	1	02129	northwesterly and from opposite 10 Rockland Street near Sherman Street to approximately 210 feet southeasterly.	12	3	7	10	02119
Kelton Street, Bri., Public way, from 1426 Commonwealth Avenue to the Boston and Brookline Boundary Line.						Kensington Street, Rox., Public way, from 22 Elmore Street to Martin Luther King Jr. Boulevard between Walnut Avenue and					
141 - 165, 148 - 178 184 - 264, 193 - 263	21 21	9 8	9 9	4 4	02134 02134	Washington Street. <b>Note;</b> this street, for vehicular traffic only,					
<b>*Kemble Place,</b> S.B., Private way, from 11 P Street to westerly.	6	7	2	5	02127	does not pass through to Martin Luther King Jr. Boulevard. Odd	11	2	7	10	02119
<b>Kemble Street</b> , Rox., Public way, from Gerard Street between Farnham Street and National Automatics Street						Even	12	3	, 7	10	02119
Norfolk Avenue to 100 Magazine Street. 66 - 110, 67 - 111	8	6	7	10	02119	Kenton Road, W.R., Public way, from 3458 Washington Street to approximately 451 feet southeast of Shurland.	11	7	6	2	02130
<b>Kemp Street,</b> S.B., Public way, from 690 Dorchester Avenue to Monsignor Dennis F. O'Callaghan Way.		_				Kenwood Street, Dor., Public way, from 16 Allston Street to 570 Washington Street.	17	6	4	7	02124
Odd Even	7 7	8 7	2 2	5 5	02127 02127	Kerna Road, W.R., Public way, from 14 Tobin Road to approximately 369 feet					
<b>Kempton Street,</b> Rox., Private way, from 44 Fenwood Road to Mission Park Drive.	10	4	8	10	02115	southwesterly.	20	15	6	6	02132

Street	Wd	Prec	Dist	PW	D Zip	Street	Wd	Prec	Dist	PWD	Zip
<b>Kerr Place,</b> Rox., Public way, from Dewitt Drive to Sojourner Truth Court.	9	4	7	10	02120	*Kingbird Road, W.R., Private way, from American Legion Highway to Sandpiper Lane.	14	9	4	7	02124
<b>Kershaw Road,</b> W.R., Private way, from 5075 Washington Street to northwesterly.	20	3	6	6	02132	Kingsboro Park, W.R., Public way, from	14	,	-	,	02124
Kerwin Street, Dor., Public way, from 51 Bernard Street to 112 Talbot Avenue.	14	2	4	3	02124	488 Centre Street to approximately 528 feet southeasterly.	19	3	6	2	02130
Keswick Street, B.P., Public way, from 909 Beacon Street to opposite 18 Medfield Street.	21	1	8	1	02215	Kingsdale Street, Dor., Public way, from between 9 and 37 Standish Street to 92 Wales Street. 1 - 29, 2 - 24	14	2	4	3	02124
Kevin Road, Dor., Public way, from 78 Sumner Street to approximately 170 feet easterly.	13	6	3	3	02125	30 - 86, 31 - 89 <b>Kingsland Road,</b> W.R., Public way, from 96 Lasell Street to 840 Veterans of Foreign	14	7	4	3	02124
<b>Keyes Street Place,</b> W.R., Private way, from near 26 Rossmore Road, running parallel with Meehan Street to northeasterly.	11	8	6	2	02130	Wars Parkway. <b>Kingsley Street,</b> Bri., Public way, from 222 North Harvard Street to 25 Travis Street.	20 22	17 1	6 9	6	02132 02134
<b>Keystone Street,</b> W.R., Public way, from 43 Fairlane Road to 36 Glenhaven Road. 1 - 77, 2 - 78	20	16	6	6	02132	<b>Kingston Street,</b> B.P., Public way, from opposite 27 Edinboro Street to 79 Summer Street.	3	8	2	1	02101
82 - 138, 83 - 137 <b>Kiernan Road,</b> W.R., from 25 Furbush Road to 785 Veterans of Foreign Wars	20	15	6	6	02132	<b>Kinross Road,</b> Bri., Public way, from 1762 Commonwealth Avenue to 96 Sutherland Road.	21		9	4	02146
Parkway. Public way, from 785 Veterans of Foreign Wars Parkway to approximately 270 feet northwest of 81 Brook Farm Road.						<b>Kinsale Lane,</b> H.P., Public way, from opposite 143 Milton Avenue to approximately 318 feet northeasterly.	18	16	5	8	02136
<ul> <li>*Private way, from the end of the public way to 25 Furbush Road.</li> <li>Kilby Place, B.P., Public way, from 44</li> </ul>	20	17	6	6	02132	<b>Kirk Street,</b> W.R., Public way, from opposite 70 Crest Street to 25 Montview Street.	20	12	6	6	02132
Kilby Street to approximately 63 feet northeasterly.	3	6	1	1	02109	<b>Kirkwood Road,</b> Bri., Public way, from 225 Chestnut Hill Avenue to 272 Foster Street.	22	9	9	4	02135
<b>Kilby Street,</b> B.P., Public way, from near 100 Milk Street to 67 State Street.	3	6	1	1	02109	<b>Kittredge Court,</b> W.R., Public way, from 196 Kittredge Street to approximately 220					
Kilmarnock Street, B.P., Public way, from 148 Brookline Avenue to 151 Park Drive. Odd	21	1	8	10	02215	feet southeasterly. Kittredge Park, Rox.	18	10	5	6	02131
Even Kilmer Road, W.R.	5	2	8	10	02215	Note; see Alvah Kittredge Park. Kittredge Street, W.R., Public way, from					
Note; see Joyce Kilmer Road.						444 Beech Street to 4278 Washington Street.	18	10	5	6	02131
Kilsyth Road, Bri., Public way, from 16 Lanark Road to the Boston and Brookline Boundary Line. 71 - 115, 74 - 158	21	12	9	4	02146	*Kittredge Terrace, W.R., Private way, from 11 Kittredge Street to westerly.	18	10	5	6	02131
<ul><li>123 - 161</li><li>Kilsyth Terrace, Bri., Public way, from 143 Kilsyth Road to approximately 269 feet</li></ul>	21	14	9	4	02146	Knapp Street, B.P., Public way, from 15 Beach Street to 18 Kneeland Street. Note; there is a branch to Knapp Street, from 29 Knapp Street to 83 Harrison					
southwesterly.	21	14	9	4	02146	Avenue. Kneeland Street, B.P., Public way, from	3	8	2	1	02111
<b>Kimball Street,</b> Dor., Public way, from 1358 Dorchester Avenue to 111 Freeport Street.	15	6	3	3	02122	769 Atlantic Avenue to 702 Washington Street.	3	8	2	1	02111
<b>Kineo Street,</b> Dor., Private way, from 197 Magnolia Street to 6 Mascoma Street.	14	1	4	3	02121	<b>Knight Street,</b> H.P., Private way, from opposite 37 Readville Street to near 1600 River Street.	18	19	5	8	02136
<b>King Square,</b> Dor., at the junction of Adams Street and Neponset Avenue.	16	1	3	7	02122	Knoll Street, W.R., Public way, from 1420 Centre Street to 60 Walter Street.	10	17	5	0	02150
<b>King Street,</b> Dor., Public way, from between 1688 and 1712 Dorchester Avenue to 119 Neponset Avenue.						1 - 45 2 - 118, 57 - 95	20 20	4 1	5 5	6 6	02131 02131
1 - 67, 2 - 60 62 - 134, 71 - 173	16 16	4 5	3 3	7 7	02122 02122	<b>*Knowles Street,</b> Bri., Private way, from 4 Lake Street to southwesterly.	22	8	9	4	02135
<b>King Street,</b> Rox., Public way, from 1 Malcolm X Boulevard to 227 Roxbury Street.	9	5	7	10	02119	<b>Knowlton Street,</b> S.B., Public way, from 260 East Eighth Street to 25 Telegraph Street.	7	5	2	5	02127

Street	Wd	Prec	Dist	PW	D Zip	Street	Wd	Prec	Dist	PWE	) Zip
<b>Knox Street,</b> B.P., Public way, from 20 Church Street to approximately 133 feet southwesterly.	5	1	2	1	02116	<b>Kovey Road,</b> H.P., Public way, from 29 Raldne Road to approximately 940 feet northeasterly and southeasterly.	18	19	5	8	02136
<b>Kosciuszko Circle,</b> Dor., at the junction of Columbia Road, William J. Day Boulevard and William T. Morrissey Boulevard.	13	3	3	3	02125	*Kreson Terrace, Chsn., Private way, from 18 Park Street to northwesterly. Kristin Court, H.P., Public way, from 6	2	1	1	8	02129
<b>Kovey Court,</b> H.P., Public way, from opposite 11 Kovey Road to approximately 145 feet northeasterly.	18	19	5	8	02136	Dodge Road to approximately 155 feet southwesterly.	18	19	5	8	02136



Street	Wd	Prec	Dist	PW	D Zip	Street	Wd	Prec	Dist	PWI	D Zip
L Street, S.B., Public way, from 1662 Columbia Road to between 687 and 701 East						*Lamartine Terrace, W.R., Private way, from 269 Lamartine Street to northwesterly.	19	4	6	2	02130
Second Street. 20 - 88 35 - 81	6 6	7 5	2 2 2	5 5	02127 02127	Lambert Avenue, Rox., Public way, from 73 Cedar Street to Kenilworth Street at 27					
83 - 131, 92 - 170 139 - 233	6 7 7	6 2 1	2 2 2	5 5	02127 02127	Dudley Street. 1 - 45, 2 - 90 55 - 73	9 11	5 2	7 7	10 10	02119 02119
172 - 244, 237 - 251 Laban Pratt Road, Dor., Public way, from 32	/	1	2	5	02127	Lambert Street, Rox., Public way, from 36		_			
Boutwell Street to 76 Westglow Street. La Fayette Avenue, B.P., Public way, from	16	7	3	7	02122	Highland Street to 27 Lambert Avenue. Lamson Court, E.B., Public way, from 16	9	5	7	10	02119
185 Endicott Street to 138 Prince Street.	3	4	1	1	02113	Lamson Street to approximately 180 feet northwesterly.	1	1	1	9	02128
La Fayette Mall, B.P., on the Boston Common, running parallel with Tremont Street, from Boylston Street to Park Street.	5	3	8	1	02111	Lamson Street, E.B., Public way, from 307 Maverick Street to opposite 199 Webster Street.					
<b>Lafield Street,</b> Dor., Public way, from 334 Centre Street to 41 Dix Street.	16	4	3	7	02122	1 - 75, 2 - 26 32 - 80	1 1	1 2	1 1	9 9	02128 02128
*La Grange Place, Rox., Private way, from opposite 30 Blue Hill Avenue to northwesterly.	8	7	7	1	02119	Lanark Road, Bri., Public way, from 30 Kinross Road to the Boston and Brookline Boundary Line.					
La Grange Street, B.P., Public way, from 216 Tremont Street to 681 Washington Street.	3	8	2	1	02116	1 - 15, 2 - 14, in the Town of Brookline. 16 - 64, 19 - 85 80 - 84	21 21	12 14	9 9	4 4	02146 02146
La Grange Street, W.R., Public way, from near 4765 Washington Street to the Boston and Newton Boundary Line.						86 - 128, 97 - 127 Lancaster Street, B.P., Public way, from 59	21	13	9	4	02146
1 - 235, 2 - 198 200 - 246 237 - 397, 250 - 396	20 20 20	10 5 14	6 6 6	6 6 6	02132 02132 02132	Causeway Street to near 107 Merrimac Street. Landing Street, E.B., Public way, from Border Street between Maverick Street and Sumner	3	6	1	1	02114
409 - 439, 410 - 442 453 - 481, 458 - 548 487 - 643, 554 - 632	20 20 20	5 13 12	6 6 6	6 6 6	02132 02132 02132	Street to Liverpool Street between Maverick Street and Sumner Street.	1	4	1	9	02128
640 - 776, 651 - 913 1100 - 1400	20 20	17 17	6 6	6 6	02132 02167	Landor Road, Dor., Public way, from 1206 Blue Hill Avenue to 15 Leston Street.	14	5	4	7	02126
Lake Street, Bri., Public way, from 2193 Commonwealth Avenue to 480 Washington						Lands Court, B.P., Private way, from near 227 North Street to southeasterly.	3	1	1	1	02113
Street. 1 - 219, 2 - 174 180 - 260, 223 - 261	22 22	8 10	9 9	4 4	02135 02135	Landseer Street, W.R., Public way, from 119 Bellevue Street to 2048 Centre Street.	20	14	6	6	02132
St. John's Seminary. *Lake Shore Court, Bri., Private way, from	22	8	9	4	02135	Landseer Terrace, W.R., Public way, from 104 Landseer Street to approximately 133 feet southwesterly.	20	14	6	6	02132
204 Lake Shore Road to approximately 365 feet northwesterly.	22	8	9	4	02135	Lane Park, Bri., Public way, from 249 Foster Street to 257 Foster Street.	22	8	9	4	02135
Lake Shore Road, Bri., from 150 Kenrick Street to 138 Lake Street. Public way, from 138 Lake Street to approximately 1,245 feet southwesterly.						*Lanesville Terrace, W.R., Private way, from opposite 22 Arboretum Road to 3859 Washington Street.	19	7	6	2	02131
*Private way, from the end of the public way to 150 Kenrick Street.	22	8	9	4	02135	*Langdon Place, B.P., Private way, from opposite 220 North Street to southeasterly.	3	, 1	1	-	02131
*Lake Shore Terrace, Bri., Private way, from 144 Lake Shore Road to approximately 260 feet southwesterly.	22	8	9	4	02135	Langdon Street, Rox., Public way, from opposite 457 Dudley Street to 173 Norfolk	5	1	1	1	02113
*Lakeside Avenue, H.P., Private way, from 82 Sprague Street to the Boston and Dedham Boundary Line.	18	20	5	8	02136	Avenue. 1 - 43, 2 - 68 45 - 85, 70 - 86	8 8	5 6	7 7	3 3	02119 02119
Lakeville Road, W.R., Public way, from 30 Beaufort Road to opposite 572 Centre Street.	19	5	6	2	02130	Langford Park, Rox., Public way, from 45 Copeland Street to approximately 203 feet southeasterly.	12	4	7	10	02119
Lamartine Place, W.R., Public way, from 266 Lamartine Street to Lawndale Terrace.	19	6	6	2	02130	Langley Road, Bri., Public way, from 14 Breck Avenue to 530 Washington Street.	22	7	9	4	02135
Lamartine Street, Rox., W.R., Public way, from 270 Centre Street to 92 Green Street.		_	_	-	0017	Lansdowne Street, B.P., Public way, from 62 Brookline Avenue to 145 Ipswich Street.	5	2	8	10	02215
1 - 107, 2 - 206 112 - 252, 113 - 291 252 - 340, 297 - 339	10 19 19	7 4 6	7 6 6	2 2 2	02130 02130 02130	Lantern Lane, W.R., Public way, from opposite 234 Weld Street to approximately 275 feet northeasterly.	20	6	6	6	02131
						'					

Street	Wd	Prec	Dist	PWI	O Zip	Street	Wd	Prec	Dist	PW	D Zip
Larch Place, W.R., Public way, from 375 Hyde Park Avenue to approximately 185 feet northwesterly at the M.B.T.A. Railroad.	19	12	6	2	02131	Lawn Street, Rox., Public way, from 163 Heath Street to 251 Heath Street. 1 - 97, 2 - 110 101 - 111	10 10	6 8	6 8	10 10	02120 02120
Larch Street, Bri., Public way, from 79 Kenrick Street to 19 South Crescent Circuit. 1 - 17 2 - 82, 19 - 75	22 22	10 4	9 9	4 4	02135 02135	Lawndale Terrace, W.R., Public way, from 260 Lamartine Street to 9 Oakdale Street.	19	6	6	2	02120
Larchmont Street, Dor., Public way, from 90 Greenbrier Street to 62 Waldeck Street.						<b>Lawnwood Place,</b> Chsn., Public way, from 251 Main Street to approximately 222 feet northeasterly.	2	6	1	1	02129
Odd Even	17 17	2 3	4 4	3 3	02124 02124	<b>Lawrence Avenue,</b> Dor., Public way, from 320 Blue Hill Avenue to 239 Magnolia Street.	14	1	4	3	02121
Laredo Street, Dor., Public way, from 107 Devon Street to 120 Stanwood Street.	14	1	4	3	02121	<b>Lawrence Court,</b> S.B., Private way, from 107 West Third Street to southwesterly.	6	1	2	5	02127
*Lark Drive, W.R., Private way, from Hummingbird Lane to approximately 156 feet westerly.	14	9	4	7	02124	*Lawrence Place, Bri., Private way, from between 200 and 214 Market Street to southeasterly.	22	6	9	4	02135
Lark Street, S.B., Public way, from 210 Old Colony Avenue to near 10 Frederick Street and after an interval, from 179 West Eighth Street to 184 West Ninth Street.	7	5	2	5	02127	Lawrence Street, B.P., Public way, from 62 Berkeley Street to 87 Dartmouth Street. 1 - 27, 2 - 26 28 - 50, 29 - 49	5 4	1 1	2 2	1 1	02116 02116
<ul><li>Larkhill Road, W.R., Public way, from 287 Bellevue Street to 123 La Grange Street.</li><li>Larose Place, Bri., Public way, from 25</li></ul>	20	10	6	6	02132	<b>Lawrence Street,</b> Chsn., Public way, from Phipps Street to West School Street and after an interval, from 26 Austin Street to 26 Union					
Monastery Road to approximately 354 feet northwesterly.	21	11	6	4	02135	Street.	2	1	1	1	02129
Lasell Street, W.R., Public way, from 101 Addington Road at Bonair Street to 485						*Lawson Place, E.B., Private way, from 305 Princeton Street to southeasterly.	1	10	1	9	02128
Baker Street. Lathrop Place, B.P., Private way, from 309	20	17	6	6	02132	<b>Lawton Street,</b> H.P., Public way, from opposite 17 Colchester Street to approximately 612 feet southeasterly.	18	20	5	8	02136
Hanover Street to southeasterly. Latin Road, W.R., Public way, from near 102 St. Theresa Avenue to approximately 380 feet	3	3	1	1	02113	Lawton Terrace, H.P., Public way, from 24 Lawton Street to approximately 220 feet northeasterly.	18	20	5	8	02136
northeasterly. *Lattimore Court, B.P., Private way, from	20	14	6	6	02132	Leahaven Road, Dor., Public way, from 23 Meadowbank Avenue to between 260 and 280					
Kendall Street to opposite 85 Lenox Street. Laurel Avenue, H.P., Private way, from 15	9	3	7	1	02118	River Street. Leamington Road, Bri., Public way, from	18	1	4	7	02126
Trelawney Street, Chsn., Public way, from To	18	6	5	8	02126	1725 Commonwealth Avenue to 21 Wallingford Road.			_		
opposite 20 Cedar Street to 31 Monument Square.	2	3	1	1	02129	1 - 9 2 - 52, 11 - 67	21 21	11 13	9 9	4 4	02135 02135
Laurel Street, Rox., Public way, from 48 Dale Street to 12 Humboldt Avenue. Odd	12	3	7	10	02119	Lebanon Street, Dor., from 30 Magnolia Street to the M.B.T.A. Railroad. Public way, from 30 Magnolia Street to near 31 Alexander Street.					
Even Lauriat Street, Dor., Public way, from	11	5	7	10	02119	*Private way, from near 26 Alexander Street to the M.B.T.A. Railroad.					
opposite 49 Callender Street to 49 Woodrow Avenue.	14	10	4	7	02124	Odd Even	13 13	4 2	7 7	3 3	02125 02125
Laurie Avenue, W.R., Public way, from 104 Baker Street to 80 Caledonian Avenue.	20	16	6	6	02132	*Ledge Way, W.R., Private way, from Blue Ledge Road to East Boundary Road.	18	11	5	6	02131
Lauten Place, S.B., Private way, from 874 East Second Street to northerly.	6	7	2	5	02127	Ledgebrook Road, Dor., Public way, from 41 Meadowbank Avenue to 296 River Street.	18	1	4	7	02126
Laval Street, H.P., Public way, from 103 Arlington Street to 142 Central Avenue.	18	14	5	8	02136	Ledgedale Road, W.R., Public way, from 80 Buchanan Road to 127 Weld Street.	20	6	6	6	02131
<b>Lawley Street,</b> Dor., Public way, from opposite 12 Ericsson Street to opposite 36 Water Street at Franklin Street near Tenean Street.	16	10	3	7	02122	Ledge Hill Road, W.R., from 250 Spring Street to Walnut Street. Public way, from 250 Spring Street to opposite 95 Laurie Avenue.					
Lawn Avenue, E.B., Private way, from 19 Leverett Avenue to 20 Palermo Street.	1		1	9	02128	*Private way, from 95 Laurie Avenue to Walnut Street.	20	16	6	6	02132


Street	Wd	Prec	Dist	PWI	D Zip	Street	Wd	Prec	Dist	PWI	D Zip
<b>Ledgemere Road,</b> Bri., Public way, from 106 Chestnut Hill Ave. to approximately 200 feet southeasterly.	21	13	9	4	02135	Note; this is a park road, under the care, control and custody of the D.C.R. 1 - 273, 130 - 274	22	12	9	4	02135
Ledgewood Road, W.R., Public way, from 361 Corey Street to opposite 47 Cricket Lanen.	20	20	6	6	02132	2 - 120 *Leonard Court, Dor., Private way, from 45	22	5	9	4	02135
Lee Street, W.R., Public way, from 95 Carolina Avenue to 96 McBride Street.	11	9	6	2	02130	Leonard Street to southeasterly. Leonard Place, S.B., Private way, from 799	15	8	3	3	02122
Lee Hill Road, W.R., Public way, from 675 South Street at 4155 Washington Street to						East Fourth Street to southeasterly. Leonard Street, Dor., Public way, from 218	6	8	2	5	02127
approximately 269 feet northwesterly. Odd Even	19 20	11 2	5 5	2 2	02131 02131	Adams Street to 57 Clayton Street. Odd Even	15 15	8 6	3 3	3 3	02122 02122
<b>Leeds Street,</b> S.B., Public way, from 558 Dorchester Avenue to 51 Woodward Street.	7	6	2	5	02127	<b>Leroy Street,</b> Dor., Public way, from 34 Ditson Street to 430 Geneva Avenue.	15	8	3	3	02122
Leedsville Street, Dor., Public way, from 124 Adams Street to 1331 Dorchester Avenue.	15	9	3	3	02122	Leseur Road, H.P., Public way, from 281 Fairmount Avenue to approximately 175 feet southwesterly.	18	16	5	8	02136
*Legends Way, B.P., Private way, from 80 Causeway Street to approximately 365 feet northwesterly.	3	5	8	1	02114	Lesher Street, W.R., Public way, from 576 South Street to 4011 Washington Street.	19	11	5	2	02130
*Legion Place, W.R., Private way, from 907 Canterbury Street to approximately 228 feet	10	7	F	2	02121	*Leslie Park, Rox., Private way, from 101 Walnut Avenue to northwesterly.	12	3	7	10	02119
northwest of 809 American Legion Highway. Leicester Street, Bri., Public way, from 385 Washington Street to approximately 613 feet	18	7	5	2	02131	Leslie Street, Dor., Public way, from 356 Centre Street to 57 Dix Street. Odd	16	4	3	7	02122
northeast of 25 Arlington Street. 1 - 59, 2 - 80	22	3	9	4	02135	Even <b>*Lester Place,</b> W.R., Private way, from 630	16	5	3	7	02122
63 - 125, 84 - 126 Leighton Road, H.P., Public way, from 26	22	12	9	4	02135	Centre Street to easterly.	19	6	6	2	02130
Alwin Street to 56 Dietz Road.	18	19	5	8	02136	*Lester Street, Rox., Private way, from opposite 15 Clifton Street to northeasterly.	8	6	7	3	02119
Leland Road, W.R., Public way, from a point approximately 86 feet southeast of 47 Crehore Road to the Boston and Brookline Boundary Line.	20	6	6	6	02167	Leston Street, Dor., Public way, from 749 Morton Street to 14 Woolson Street.	14	5	4	7	02126
*Leland Street, W.R., Private way, from 11	20	0	0	0	02107	*Leterfine Terrace, Dor., Private way, from 116 Howard Avenue to southeasterly.	13	4	7	3	02125
Wachusett Street to approximately 194 feet northwesterly and from 10 Wachusett Street to approximately 203 feet southeasterly.	19	7	6	2	02130	Letitia Way, Bri., Public way, from 105 Brayton Road to 92 Nonantum Street.	22	4	9	4	02135
<b>Leman Place,</b> B.P., Private way, from 184 High Street to northwesterly.	3	6	1	1	02110	Levant Street, Dor., Public way, from 324 Geneva Avenue to 31 Topliff Street. 1 - 37, 2 - 14		5			02122
*Lena Terrace, Dor., Private way, from a point approximately 155 feet southeast of 90						16 - 30 *Leverett Avenue, E.B., Private way, from	15	2	4	3	02122
Lorna Road to northwest of 85 West Selden Street.	18	1	4	7	02126	1229 Bennington Street to near 8 Lawn Avenue.	1	12	1	9	02128
<b>Leniston Street</b> , W.R., Public way, from 328 Beech Street to 165 Walworth Street at 266 Cornell Street.	20	9	5	6	02131	Leverett Circle, B.P., at the junction of Charles Street, Charles River Dam, Martha Road and Nashua Street.					
<b>Lennoco Road,</b> W.R., Public way, from 74 Orchardhill Road to approximately 232 feet northeasterly.	11	8	6	2	02130	Note; this circle, is under the care, control and custody of the D.C.R. Leverett Street, E.B., Private way, from	3	5	8	1	02114
*Lennon Court, S.B., Private way, from Columbia Road between Farragut Road and P	ć	0	2	_	00107	opposite 1229 Bennington Street to the M.B.T.A. Railroad.	1	12	1	9	02128
Street to northerly. <b>Lenox Street</b> , B.P., Public way, from near 892 Tremont Street to 1855 Washington Street.	6 9	9 3	2 7	5	02127 02118	<b>Lewis Place,</b> Rox., Public way, from 449 Dudley Street to approximately 177 feet southwesterly.	8	5	7	10	02119
Lenoxdale Avenue, Dor., Public way, from	,	5	,	1	02110	Lewis Street, B.P., Public way, from 210 Commercial Street to opposite 14 Moon					
525 Gallivan Boulevard to Hill Top Street between Granite Avenue and Myrtlebank Avenue.	16	12	3	7	02124	Street. Lewis Street, E.B., Public way, from 1	3	1	1	1	02109
Leo M. Birmingham Parkway, Bri., from North Beacon Street at 1850 Soldiers Field Road to near 530 Western Avenue.						Marginal Street to approximately 455 feet southwesterly.	1	3	1	9	02128

Street	Wd	Prec	Dist	PW	D Zip	Street	Wd	Prec	Dist	PWI	) Zip
<b>Lewis Wharf</b> , B.P., Private way, from 28 Atlantic Avenue to southeasterly.	3	1	1	1	02110	*Private way, from 77 Guest Street to approximately 272 feet northeasterly.	22	5	9	4	02135
Lewiston Street, H.P., Public way, from opposite 18 Frazer Street to 125 Safford						Lila Road, W.R., Public way, from 19 Calvin Road to 73 Whitcomb Avenue.	19	2	6	2	02130
Street. 1 - 39, 2 - 38 42 - 108, 43 - 109	18 18	8 15	5 5	8 8	02136 02136	*Lilac Terrace, W.R., Private way, from 115 Kittredge Street to approximately 204 feet northwesterly.	18	10	5	6	02131
*Lexington Avenue, Chsn., Private way, from 126 Bunker Hill Street to 7 Concord Avenue.	2	4	1	1	02129	<b>Lillian Street,</b> E.B., Public way, from 144 Bayswater Street to 101 St. Andrew Road.	1	12	1	9	02128
*Lexington Avenue, E.B., Private way, from 37 Lexington Street to southeasterly.	1	7	1	9	02128	<b>Lillie Way</b> , W.R., Private way, from 307 Veterans of Foreign Wars Parkway to					
Lexington Avenue, H.P., Public way, from 987 River Street to 89 Westminster Street.	18	15	5	8	02136	northwesterly. *Lilly Street, S.B., Private way, from 191	20	19	6	6	02167
*Lexington Place, E.B., Private way, from 53 Lexington Street to southeasterly.	1	7	1	9	02128	Tudor Street to 182 West Seventh Street. Lime Street, B.P., Public way, from near 50	6	3	2	5	02127
Lexington Square, E.B., at the junction of East Eagle Street, Lexington Street, Shelby Street.	1	9	1	9	02128	Brimmer Street to 44 River Street. *Lincoln Place, Bri., Private way, from 74	5	5	8	1	02108
Lexington Street, Chsn., Public way, from	1	,	1	,	02120	Lincoln Street to northeasterly. Lincoln Place, Chsn., Private way, from 25	22	5	9	4	02135
opposite 113 Bunker Hill Street to 15 Monument Square and 2 Tremont Street.	2	4	1	1	02129	Elm Street to northeasterly.	2	5	1	1	02129
Lexington Street, E.B., from 265 Border Street to 325 East Eagle Street. Public way, from 325 East Eagle Street to 303						Lincoln Plaza, B.P., at the junction of Essex Street, Lincoln Street and Tufts Street.	3	8	2	1	02111
Meridian Street. *Private way, from 300 Meridian Street to 265 Border Street. 1 - 17	1	6	1	9	02128	<b>Lincoln Street,</b> B.P., Public way, from Kneeland Street between Albany Street and Utica Street to 125 Summer Street at Church Green.	3	8	2	1	02111
2 - 194, 19 - 131 135 - 317, 198 - 306	1 1	0 7 9	1 1	9 9	02128 02128 02128	<b>Lincoln Street</b> , Bri., Public way, from 259 Cambridge Street to opposite 83 Leo M.					
Leyden Street, E.B., Public way, from 1144 Bennington Street to 115 Boardman Street.	1	13	1	9	02128	Birmingham Parkway. 1 - 203, 2 - 130 140 - 360, 205 - 359	22 22	5 2	9 9	4 4	02135 02134
Leyland Street, Dor., Public way, from Burgess Street to 11 East Cottage Street.	8	5	7	3	02125	Lincoln Street, Dor., Public way, from 265 Adams Street to 1492 Dorchester Avenue.	16	1	3	7	02122
<b>Libbey Street,</b> W.R., Public way, from opposite 14 Keith Street to 261 Vermont Street.	20	17	6	6	02132	Lincoln Street, H.P., Public way, from near 85 Harvard Street to 1093 River Street.	18	13	5	8	02136
*Liberty Drive, S.B., Private way, from Courthouse Way to Marina Park Drive.	6	1	2	5	02210	<b>Lincoln Triangle</b> , B.P., at the junction of Columbus Avenue and Eliot Street.	5	1	2	1	02116
<b>Liberty Mall</b> , B.P., from opposite 24 Beacon Street (the Massachusetts State House) at the						<b>Linda Lane,</b> Dor., Private way, from 366 Savin Hill Avenue to southwesterly.	13	10	3	3	02125
Shaw Monument, passing thru the Boston Common to the La Fayette Mall.	5	3	8	1	02108	Lindall Court, B.P., Private way, from 83 Phillips Street to northerly.	5	4	8	1	02114
<b>Liberty Place,</b> S.B., Public way, from 77 Preble Street to approximately 130 feet southeasterly.	7	6	2	5	02127	*Lindall Place, B.P., Private way, from 326 Cambridge Street to southerly.	5	4	8	1	02114
<b>Liberty Square,</b> B.P., at the junction of Batterymarch Street, Kilby Street and Water		0	-	U	02127	Lindall Street, W.R., Public way, from 44 Cummins Highway to opposite 48 Murray Hill Road.	19	13	5	2	02131
Street. *Lieutenant Pamela Donovan Road, Bri.,	3	6	1	1	02109	*Linden Avenue, H.P., Private way, from opposite 19 Tileston Street to southwesterly.	18	5	5	8	02126
Private way, from opposite 170 Washington Street to approximately 260 feet northeasterly.	21	11	9	4	02135	*Linden Court, Dor., Private way, from 14 Linden Street to southwesterly.	15	6	3	3	02122
						*Linden Road, W.R., Private way, from 2470 Centre Street to Dana Road near Walnut Road.	20	15	6	6	02132
Life Street, Bri., from 155 North Beacon Street to approximately 272 feet northeast of						<b>Linden Street,</b> Bri., Public way, from 334 Cambridge Street to 1197 Commonwealth Avenue.					
77 Guest Street. Public way, from 77 Guest Street to 155 North Beacon Street.						1 - 61, 2 - 62 71 - 109, 72 - 110	21 21	4 5	9 9	4 4	02134 02134

Street	Wd	Prec	Dist	PWI	D Zip	Street	Wd	Prec	Dist	PW	D Zip
Linden Street, Dor., Public way, from near 79 Freeport Street to 48 Juliette Street. 1 - 19, 2 - 20 25 - 75, 26 - 74 From Adams Street to Juliette Street.	15 15 15	6 9 9	3 3 3	3 3 3	02122 02122 02122	<ul> <li>Public way, from 568 Cummins Highway to approximately 100 feet northeast of 28 Stonecrest Road.</li> <li>*Private way, from the end of the public way to Hebron Street between Currier Street and</li> </ul>					
<b>Linden Street,</b> S.B., Public way, from opposite 502 East Fourth Street to 9 Thomas Park.	7	3	2	5	02127	Messinger Street. 1 - 25, 2 - 38 27 - 135, 42 - 124	18 18	3 21	5 5	7 7	02126 02126
Lindsay Square, B.P. Note; see John F. Lindsay Square.						<b>Liverpool Street,</b> E.B., Public way, from Central Square near 154 Meridian Street to 90					
<b>Lindsey Street,</b> Dor., Public way, from 86 Greenbrier Street to 70 Waldeck Street.	17	2	4	3	02124	Sumner Street. Livingstone Street, Dor., Public way, from	1	4	1	9	02128
<b>Lingard Street,</b> Dor., Public way, from 32 Hartford Street to opposite 52 Magnolia Street.	13	4	7	3	02125	1138 Blue Hill Avenue to 125 Lucerne Street. Odd Even	14 14	13 12	4 4	7 7	02124 02124
<b>Linley Terrace,</b> S.B., Public way, from 507 East Third Street to approximately 185 feet southerly.	6	5	2	5	02127	*Lochdale Road, W.R., Private way, from 3933 Washington Street to approximately 421 feet northwesterly at the M.B.T.A. Railroad.					
<b>Linnet Street,</b> W.R., Public way, from 145 Bellevue Street to 287 La Grange Street.	20	14	6	6	02132	Odd Even	19 19	7 11	6 5	2 2	02131 02131
<b>Linvale Terrace,</b> Dor., Public way, from between 18 and 34 Gladeside Avenue to						Lochland Road, H.P., Public way, from 136 Milton Avenue to 24 Summit Street.	18	16	5	8	02136
opposite 15 Mamelon Circle. Odd Even	18 18	4 1	4 4	7 7	02126 02126	Lochstead Avenue, W.R., Public way, from 515 Centre Street to 414 Jamaicaway. Odd Even	19 19	3	6 6	2 2	02130 02130
<b>Linwood Square,</b> Rox., from 27 Linwood Street to opposite 41 Centre Street near Highland Avenue.						*Locke Place, S.B., Private way, from 592 East Fourth Street to northerly.	6	4	2	5	02130
Public way, from 27 Linwood Street to approximately 218 feet northeasterly. *Private way, from the end of the public way						*Locksley Street, W.R., Private way, from 6 Parley Vale to 87 Robinwood Avenue.	19	5	6	2	02130
to opposite 41 Centre Street near Highland Avenue.	9	5	7	10	02119	<b>Lockwood Street,</b> H.P., Public way, from 375 Huntington Avenue to 612 Metropolitan Avenue.	18	8	5	8	02136
<ul><li>Linwood Street, H.P., Public way, from 58 Child Street to 1323 River Street.</li><li>Linwood Street, Rox., Public way, from</li></ul>	18	12	5	8	02136	<b>Locust Street,</b> Dor., Public way, from 808 Dorchester Avenue to approximately 200 feet east of 135 Buttonwood Street and after an					
opposite 75 Centre Street to opposite 64 Highland Street. Odd	9 11	5 1	7 7	10	02119	interval, from Von Hillern Street to approximately 195 feet easterly at the M.B.T.A. Railroad.	7	8	2	3	02125
Even *Lisbon Street, E.B., Private way, from Monsignor Albert A. Jacobbe Road to 123	11	1	/	10	02119	Locust Street, H.P., Private way, from 51 Blake Street to 48 Tileston Street. Odd	19	5	5	8	02126
Sumner Street. Liszt Street, W.R., Public way, from 4615	1	3	1	9	02128	Even	18 18	5 6	5	8 8	02126
Washington Street to the West Roxbury Parkway between Nikisch Avenue and						Lodgehill Road, H.P., Public way, from 751 Beechmont Street to 267 West Street.	18	22	5	8	02136
Schubert Street. Litchfield Court, E.B., Private way, from 346	20	9	5	6	02131	Logan Street, Rox., Public way, from 80 Lambert Avenue to 33 Thornton Street.	9	5	7	10	02119
Sumner Street to northeasterly. Litchfield Street, Bri., Public way, from	1	1	1	9	02128	Logan Way, S.B. Note; see General Lawrence J. Logan Way.					
between 106 and 130 Lincoln Street to 408 Western Avenue. Lithgow Street, Dor., Public way, from 15	22	5	9	4	02135	<b>Lomasney Way</b> , B.P., Public way, from Causeway Street at 150 Staniford Street to near 65 Martha Road.	3	5	8	1	02114
Wainwright Street to 630 Washington Street. 1 - 35, 2 - 64 43 - 61	17 16	6 3	4 3	7 7	02124 02124	<b>Lombard Place,</b> B.P., Private way, from 84 Prince Street to 4 Thacher Street.	3	4	1	1	02113
<b>Littledale Street,</b> W.R., Public way, from 62 Dale Street to approximately 315 feet						<b>Lombard Street,</b> Dor., Public way, from 22 Bushnell Street to 13 Carruth Street.	16	8	3	7	02124
northeasterly. Livermore Street, Dor., from 568 Cummins	18	9	5	8	02131	London Court, E.B., Private way, from 193 London Street to southeasterly.	1	6	1	9	02128
Highway to Hebron Street between Currier Street and Messinger Street.						London Street, E.B., Public way, from 73 Bennington Street to 120 Sumner Street. 44 - 160, 45 - 161 165 - 235, 166 - 216	1 1	4 6	1 1	9 9	02128 02128

Street	Wd	Prec	Dist	PWI	D Zip	Street	Wd	Prec	Dist	PW	D Zip
<b>Long Avenue,</b> Bri., Public way, from near 84 Allston Street to 1315 Commonwealth Avenue.	21	7	9	4	02134	Lothian Road, Bri., Public way, from 146 Chiswick Road to 163 Strathmore Road.	21	15	9	4	02135
Long Island, Boston Harbor.	1	/	9	4	02134	Lothrop Street, Bri., Public way, from 46 Leo M. Birmingham Parkway to 15 Portsmouth					
Long Island Head, Boston Harbor.	1					Street.	22	5	9	4	02135
<b>Long Terrace,</b> W.R., Private way, from 17 Heldun Street to southeasterly.	20	5	6	6	02132	Lotus Avenue, W.R., Private way, from 33 Lotus Street to northeasterly.	11	8	6	2	02130
<b>Long Wharf</b> , B.P., Private way, from 200 Atlantic Avenue to southeasterly.	3	1	1	1	02110	*Lotus Street, W.R., Private way, from 319 Forest Hills Street to northwest of Lotus Avenue.	11	8	6	2	02130
<b>Longfellow Bridge</b> , from Charles Street (in the City of Boston) to Main Street (in the City of Cambridge). <b>Note;</b> this bridge, is under the care, control and custody of the D.C.R.	3	5	8	1	02114	<ul> <li>Louder's Lane, W.R., from 1011 Centre Street to northwesterly.</li> <li>Public way, from 1011 Centre Street to approximately 100 feet northwest of Calvin Road.</li> </ul>		0	0	2	02130
<b>Longfellow Place,</b> B.P., Private way, from 64 Staniford Street to northwesterly.						*Private way, from the end of the public way to northwesterly.	19	2	6	2	02130
Note; this street, is not for public use. Longfellow Street, Dor., Public way, from 50	3	5	8	1	02114	*Louis Terrace, Dor., Private way, from 382 Ashmont Street to northwesterly.	16	6	3	7	02124
Draper Street to 74 Topliff Street. Longmeadow Street, Dor., Public way, from near 28 Batchelder Street to 38 Clifton Street.	15	7	3	3	02122	<b>Louisburg Square,</b> B.P., Private way, from opposite 88 Mt. Vernon Street to opposite 81 Pinckney Street.	5	3	8	1	02108
Odd Even	8 8	5 6	7 7	3 3	02119 02119	Louis D. Brown Way, Dor., Public way, from 49 Corona Street to 66 Westville Street.	15	5	4	3	02124
<b>Longwood Avenue,</b> Rox., Public way, from opposite 46 St. Alphonsus Street to the Boston and Brookline Boundary Line.						<b>Louis Prang Street,</b> Rox., Public way, from 230 Fenway to 499 Huntington Avenue. Odd	4	9	7	10	02115
130 - 144, 135 - 139 153 - 349, 156 - 350 350 - 386, 351 - 385	10 4 4	1 10 10	8 8 8	10 10 10	02115 02115 02115	Even Lourdes Avenue, W.R., Public way, from 143	4	10	8	10	02115
Lonsdale Street, Dor., Public way, from 531 Adams Street to 1758 Dorchester Avenue. Odd Even	16 16	6 4	3 3	7 7	02124 02124	Forest Hills Street to 159 Forest Hills Street. Lovejoy Wharf, B.P., from opposite 239 Causeway Street to the D.C.R. Locks at the Charles River.	11	7	6	2	02130
<b>Lorenzo Street,</b> Dor., Public way, from 36 Walnut Street to opposite 11 Woodworth Street.	16	10	3	7	02122	<ul><li>Note; this Street, is under the care, control and custody of the D.C.R.</li><li>Lovell Street, E.B., Public way, from a point</li></ul>	3	4	1	1	02114
Lorette Street, W.R., from 2081 Centre Street to the M.B.T.A. Railroad. Public way, from 2081 Centre Street to						approximately 300 feet southwest of Neptune Road to approximately 100 feet northeast of Neptune Road.	1	10	1	9	02128
opposite 15 Hillcrest Street. *Private way, from 15 Hillcrest Street to the						Lovell's Island, Boston Harbor.	1				
M.B.T.A. Railroad. *Loring Place, H.P., Private way, from 47	20	5	6	6	02132	<b>Lovis Street,</b> S.B., Public way, from opposite 188 Gold Street to opposite 197 West Fifth Street.	6	3	2	5	02127
Loring Street, H.P., Public way, from opposite	18	18	5	8	02136	<b>Lowell Court,</b> B.P., Private way, from Tamworth Street to southeasterly.	3	8	2	1	02116
47 Tyler Street to 55 Williams Avenue. Odd Even	18 18	18 17	5 5	8 8	02136 02136	*Lowland Place, E.B., Private way, from 103 Everett Street to southwesterly.	1	1	1	9	02128
Loring Street, S.B., Public way, from 174 West Eighth Street to 173 West Seventh						Lowney Lane, H.P., Note; see Irene Lowney Lane.					
Street. Lorna Road, Dor., Public way, from 943 Morton Street to approximately 750 feet	6	2	2	5	02127	Lowney Way, Chsn., Public way, from 1 Bunker Hill Street to 15 Chestnut Street. Note; the portion of Lowney Way, from the					
southwest of Lena Terrace. Lorne Street, W.R., Public way, from 337	18	1	4	7	02126	junction of Adams Street and Mt. Vernon Street to 15 Chestnut Street, is under the care, control and custody of the MassDOT.	2	2	1	1	02129
Harvard Street to approximately 56 feet northwest of Wilson Street.	14	9	4	7	02124	<b>Loyola Circle,</b> W.R., Public way, from 148 La Grange Street to approximately 530 feet					
<b>Lorraine Street,</b> W.R., Public way, from 103 Colberg Avenue to 30 Iona Street.	20	8	5	6	02131	southeasterly. Lubec Street, E.B., Public way, from 128	20	10	6	6	02132
<b>Lorraine Terrace,</b> Bri., Private way, from opposite 162 Kelton Street to southwesterly.	21	9	9	4	02134	Gove Street to near 191 Porter Street.	1	2	1	9	02128

Street	Wd	Prec	Dist	PW	D Zip	Street	Wd	Prec	Dist	PWI	D Zip
Lucerne Street, Dor., Public way, from 740 Morton Street to 53 Stratton Street. 1 - 127, 34 - 132	14	12	4	7	02124	<b>Lynde Street,</b> Chsn., Public way, from Arrow Street to New Rutherford Avenue between Austin Street and Rutherford Avenue.	2	1	1	1	02129
2 - 30 133 - 191, 138 - 192	14 14	10 13	4 4	7 7	02124 02124	<b>Lyndeboro Place,</b> B.P., Private way, from Charles Street South to northeasterly.	5	1	2	1	02116
*Lucy Street, Dor., Private way, from District Avenue to Enterprise Street.	7	8	2	3	02125	Lyndeboro Street, Chsn., Public way, from opposite 14 Essex Street to opposite 11	5	1	2	1	02110
<b>Ludlow Street,</b> Chsn., Public way, from 16 Eden Street to near 25 Mead Street.	2	6	1	1	02129	Middlesex Street.	2	6	1	1	02129
Lyall Street, W.R., Public way, from 58 Brook Farm Road to 47 Vermont Street.	20	17	6	6	0212)	<b>Lyndhurst Street,</b> Dor., Public way, from opposite 29 Allston Street to 554 Washington Street.	17	6	4	7	02124
*Lyall Terrace, W.R., Private way, from 92 Lyall Street to southwesterly.	20	17	6	6	02132	Lyne Road, Bri., Public way, from opposite 95 Union Street to approximately 271 feet southwesterly.	21	13	9	4	02135
Lydon Way, Dor. Note; see Monsignor Patrick J. Lydon Way.						Lynn Street, B.P., Public way, from 51 Cooper Street to 34 Thacher Street.	3		7	4	02133
Lyford Street, Dor., Public way, from opposite 180 Stratton Street to opposite 112 Woodrow						*Lynnville Terrace, Dor., Private way, from	3	4	1	1	02113
Avenue.	14	10	4	7	02124	opposite 202 Washington Street to the M.B.T.A. Railroad.	14	2	4	3	02121
Lynde Street, B.P., Public way, from 131 Cambridge Street to approximately 134 feet northerly. Odd Even	3 3	6 5	1 8	1 1	02114 02114	Lyon Street, Dor., Public way, from 80 Adams Street to 1287 Dorchester Avenue. Odd Even	15 15	4 9	3 3	3 3	02122 02122



Street	Wd	Prec	Dist	PWI	) Zip	Street	Wd	Prec	Dist	PWI	D Zip
<b>M Street,</b> S.B., Public way, from 1730 Columbia Road to between 621 and 849 East First Street.						Main Street, Chsn., Public way, from 8 City Square to the Boston and Somerville Boundary Line.					
1 - 91, 2 - 66	6	7	2	5	02127	1 - 229, 2 - 258	2	1	1	1	02129
72 - 160	6	8	2	5	02127	233 - 399, 264 - 398	2	6	1	1	02129
101 - 163	6	6	2	5	02127	401 - 663, 402 - 626	2	7	1	1	02129
166 - 232, 167 - 239	7	1	2	5	02127	Maitland Street, B.P., Public way, from near					
*M Street Place, S.B., Private way, from 131 M Street to westerly.	6	6	2	5	02127	and opposite 806 Beacon Street to Overland Street at David Ortiz Drive.	21	1/2	8	1	02215
MacDonald Street, H.P., Public way, from 112 Bateman Street to 78 Hallron Street.	18	22	5	8	02136	Major Michael J. O'Connor Way, S.B., Public way, from 636 Dorchester Avenue to					
Mackin Street, Bri., Public way, from 26 Waverly Street to 516 Western Avenue.	22	5	9	4	02135	opposite 10 Kemp Street. Odd Even	7 7	8 7	2 2	5 5	02127 02127
Macullar Road, W.R., Public way, from 19 Ansonia Road to approximately 300 feet southeasterly.	20	16	6	6	02132	Malbert Road, Bri., from 461 Washington Street to approximately 114 feet southwest of 11 Egan Way.					
Madeline Street, Bri., Public way, from 148 Faneuil Street to 19 Harriet Street.						Public way, from 461 Washington Street to opposite 11 Egan Way. *Private way, from 11 Egan Way to					
1 - 49, 2 - 36 40 - 50	22 22	12 11	9 9	4 4	02135 02135	approximately 114 feet southwesterly.	22	10	9	4	02135
*Madison Street, H.P., Private way, from 1502 Hyde Park Avenue to the Neponset	10	10	_	0		Malcolm Road, W.R., Public way, from 76 Whitcomb Avenue to 143 Whitcomb Avenue.	19	2	6	2	02130
River Reservation. Madison Park Court, Rox., Private way, from Dewitt Drive to Shawmut Avenue between	18	18	5	8	02136	Malcolm X Boulevard, Rox., Public way, from 1350 Tremont Street to 2387 Washington Street	12	5	7	10	02120
Marvin Street and Vernon Street. Maffa Way, Chsn., Public way, from near 33	9	5	7	10	02120	Malden Street, B.P., Public way, from 519 Albany Street to 618 Harrison Avenue at					
Cambridge Street to the Boston and Somerville Boundary Line.	2	7	1	1	02129	Wareham Street. Malia Terrace, Bri., Public way, from 330	8	1	2	1	02118
Magazine Street, Rox., Public way, from opposite 409 Dudley Street to 1003 Massachusetts Avenue.	0	-	_			Reservoir Road to the Boston and Newton Boundary Line. Mallard Avenue, Dor., Public way, from near	21	16	9	4	02167
1 - 55 2 - 24 30 - 68	8 8 8	5 7 3	7 7 7	1/10 1/10 1/10		145 Millet Street near Talbot Avenue to 18 New England Avenue.	17	5	4	7	02124
57 - 149, 70 - 150	8	6	, 7	1/10	02119	Mallet Street, Dor., Public way, from 555 Adams Street to 50 Florida Street.	16	6	3	7	02124
Magdala Street, Dor., Public way, from 352 Gallivan Boulevard to 9 Van Winkle Street.	16	11	3	7	02124	Mallon Road, Dor., Public way, from 32 Bowdoin Avenue to 91 Rosseter Street.	14	4	4	3	02121
Magee Street, H.P., Public way, from 154 Austin Street to 7 Lodgehill Road.	18	22	5	8	02136	Malta Street, Dor., Public way, from between 73 and 89 Edgewater Drive to 614 River					
*Magnolia Place, Dor., Private way, from 171 Magnolia Street to northwesterly.	13	4	7	3	02125	Street. Malvern Street, Bri., Public way, from	18	4	4	8	02126
Magnolia Square, Dor., Public way, from 111 Magnolia Street to approximately 270 feet northwesterly.	13	4	7	3	02125	opposite 74 Ashford Street to 1 Brighton Avenue at Commonwealth Avenue. 1 - 53, 2 - 24	21	3	9	4	02134
Magnolia Street, Dor., Public way, from						30 - 54	21	4	9	4	02134
Dudley Street between Alexander Street and Folsom Street to opposite 141 Intervale Street.						Malverna Road, W.R., Public way, from 18 Ethel Street to 149 Metropolitan Avenue.	18	10	5	6	02131
1 - 39, 2 - 28 30 - 188, 43 - 187 190 - 270, 191 - 275	13 13 14	2 4 1	7 7 4	3 3 3	02125 02125 02121	Mamelon Circle, Dor., Public way, from 383 River Street to 397 River Street.	18	4	4	7	02126
Mahler Road, W.R., Public way, from 3947 Washington Street to approximately 441 feet						Manchester Street, Dor., Public way, from opposite 44 Standard Street to 71 Temple Street.				_	
northwesterly at the M.B.T.A. Railroad Mahoney Square, B.P., at the junction of	19	11	5	6	02131	1 - 233, 2 - 198 236 - 256, 237 - 257	17 18	14 1	3 4	7 7	02126 02126
Atlantic Avenue and Fleet Street. Maida Terrace, H.P., Public way, from 968	3	1	1	1	02113						
River Street to approximately 200 feet southwesterly.	18	15	5	8	02136						
						I					

Street	Wd	Prec	Dist	PWI	D Zip	Street	Wd	Prec	Dist	PWI	D Zip
Manila Avenue, H.P., from near 11 Bunker Street to opposite 70 Chesterfield Street. Public way, from opposite 70 Chesterfield Street to 24 Norton Street.						Maple Street, Rox., Public way, from opposite 59 Georgia Street to 236 Seaver Street. 1 - 21 2 - 120, 23 - 121	12 12	2 7	7 7	10 10	02121 02121
Private way, from opposite 24 Norton Street to near 11 Bunker Street. Odd Even	18 18	20 19	5 5	8 8	02136 02136	Maple Street, W.R., Public way, from 1829 Centre Street to 307 Corey Street. 1 - 159, 2 - 142 150 - 260, 163 - 259	20 20	18 20	6 6	6 6	02132 02132
<ul><li>Manion Road, H.P., Public way, from 65 Safford Street to 140 Westminster Street.</li><li>Manley Street, Dor., Public way, from</li></ul>	18	8	5	8	02136	Maple Street Footway, W.R., Public way, from 245 Maple Street to 630 Veterans of Foreign Wars Parkway.	20	20	6	6	02132
opposite 10 Newkirk Street to 34 Victory Road.	16	2	3	7	02122	*Maple Terrace, W.R., Private way, from 119 Maple Street to approximately 326 feet	20				
*Mann Street, W.R., Private way, from 71 Running Brook Road to 5080 Washington Street.	20	3	6	6	02132	northeasterly. *Maple Leaf Drive, H.P., Private way, from 88 Turtle Pond Parkway to approximately 700	20	18	6	6	02132
Manning Street, W.R., Public way, from 16 Gilman Street to 27 Mt. Calvary Road.	18	7	5	2	02131	feet southwesterly. <b>Mapleton Street,</b> Bri., Public way, from	18	19	5	8	02136
<ul><li>Manor Street, Dor., Public way, from 24 Rosselerin Road to 42 Westglow Street.</li><li>Mansen Court, H.P., Public way, from 10</li></ul>	16	7	3	7	02122	between 294 and 310 Market Street to 44 Murdock Street. Maplewood Street, W.R., Public way, from	22	3	9	4	02135
Kovey Road to approximately 185 feet northwesterly.	18	19	5	8	02136	225 St. Theresa Avenue to 4873 Washington Street.	20	10	6	6	02132
Mansfield Street, Bri., Public way, from 76 Easton Street to near 350 Lincoln Street. 1 - 41, 2 - 48 45 - 57, 52 - 58	22 22	2	9 9	4	02134 02134	Marbury Terrace, Rox., Public way, from 175 Amory Street to approximately 341 feet northwesterly at the M.B.T.A. Railroad.	11	4	6	2	02130
*Mansur Street, H.P., W.R., Private way, from near 115 Grew Avenue to 340 Metropolitan Avenue.	18	9	5	8	02131	Marcella Street, Rox., Public way, from opposite 153 Centre Street to 2849 Washington Street. 1 - 71, 2 - 44	11	2	7	10	02119
Manthorne Road, W.R., Public way, from 1739 Centre Street to 530 Veterans of Foreign						75 - 147, 80 - 144 <b>March Avenue,</b> W.R., Public way, from 30 Bellevue Street to 143 Park Street.	11 20	1 11	7 6	10 6	02119 02132
Wars Parkway. 1 - 83 2 - 112 85 - 171	20 20 20	7 18 19	6 6 6	6 6 6	02132 02132 02132	*March Terrace, W.R., Private way, from 30 March Avenue to southeasterly.	20	11	6	6	02132
116 - 260, 179 - 259 <b>Manton Terrace</b> , Bri., Public way, from 30	20	20	6	6	02132	*March Way, W.R., Private way, from 20 March Avenue to southeasterly.	20	11	6	6	02132
<ul><li>Brainerd Road to the Boston and Brookline Boundary Line.</li><li>Mapes Street, Dor., Public way, from opposite</li></ul>	21	5	9	4	02134	Marcy Road, Dor., Public way, from 565 River Street to approximately 335 feet northerly.	18	4	4	8	02126
51 Park Street to approximately 410 feet southeasterly.	16	2	3	7	02122	<b>Marden Avenue,</b> Dor., Public way, from opposite 50 Willowwood Street to approximately 271 feet southwesterly.	14	13	4	7	02124
<ul><li>Maple Court, Rox., Private way, from opposite 77 Maple Street to southeasterly.</li><li>Maple Lane, W.R., Private way, from 23</li></ul>	12	7	7	10	02121	Margaret Street, B.P., Public way, from opposite 88 Prince Street to 8 Sheafe Street.	3	3	1	1	02124
Maple Street to northeasterly. Maple Place, B.P., from 29 Oak Street to near	20	18	6	6	02132	*Margaretta Drive, H.P., Private way, from Georgetowne Drive to southeasterly.	18	23	5	8	02136
<ul><li>16 Pine Street.</li><li>Public way, from near 16 Pine Street to 9 Johnny Court.</li><li>*Private way, from 9 Johnny Court to 29 Oak</li></ul>						*Margin Street, H.P., Private way, from opposite 24 Fulton Street to opposite 1391 Hyde Park Avenue.	18	18	5	8	02136
Street. <b>*Maple Place,</b> W.R., Private way, from 21	3	8	2	1	02111	Marginal Road, B.P., Public way, from 152 Arlington Street to 249 Harrison Avenue.	3	8	2	1	02111
Seaverns Avenue to southwesterly. *Maple Road, W.R., Private way, from 2484 Centre Street to 9 Dana Road.	19 20	6 15	6 6	2	02130 02132						
Maple Street, H.P., Public way, from 1220 River Street to Walnut Street below Fairmount Avenue.		18	5	8	02132						

Street	Wd	Prec	Dist	PWE	) Zip	Street	Wd	Prec	Dist	PW	D Zip
Marginal Street, E.B., from Lewis Street to approximately 470 feet southeast of 56						Market Street, Bri., Public way, from 100 Leo M. Birmingham Parkway to 365 Washington					
Jeffries Street. Public way, from Lewis Street to approximately 380 feet southeasterly and after an interval, from near 9 Orleans Street to approximately 137 feet southeast of Ruth						Street. 124 - 170 125 - 359 190 - 274 276 - 422, 363 - 439	22 22 22 22 22	5 12 6 3	9 9 9 9	4 4 4 4	02135 02135 02135 02135
Street and after an interval, from a point approximately 250 feet northwest of 56 Jeffries Street to approximately 470 feet						Marksdale Street, Rox., Public way, from 91 Harrishof Street to 171 Townsend Street.	12	2	7	10	02119
southeast of 56 Jeffries Street. Private way, from a point approximately 137 feet southeast of Ruth Street to a point compressionately 250 feat porthugat of 56						Marlborough Street, B.P., Rox., Public way, from 6 Arlington Street to 10 Charlesgate East.					
approximately 250 feet northwest of 56 Jeffries Street. 1 - 119, 2 - 118 120 - 338, 121 - 337	1	3	1	9 9	02128 02128	1 - 99, 2 - 100 101 - 199, 102 - 198 200 - 324, 201 - 325	5 5 5 5	6 7 8	8 8 8	1 1 1/10	02116 02116 02116 02115
Margo Road, Bri., Public way, from opposite	1	1	1	,	02120	334 - 470, 335 - 469 Marlin Road, W.R., from 360 Corey Street to	5	9	8	1/10	02115
53 Brayton Road to the Boston and Newton Boundary Line.	22	4	9	4	02135	Seymour Road, Public way, from 360 Corey Street to approximately 333 feet southwesterly.					
Maria Lane, W.R., Public way, from 146 Roslindale Avenue to approximately 490 feet southeasterly.	20	9	5	6	02131	Private way, from the end of the public way to Seymour Road.	20	17	6	6	02132
Marie Street, Dor., Public way, from 42 Mt. Ida Road to opposite 54 Percival Street.	15	9	3	3	02122	*Marlin Way, Dor., Private way, from 20 Fenton Street to 21 Orchardfield Street.	15	6	3	3	02122
*Marina Park Drive, S.B., Private way, from near 60 Northern Avenue to Waterside Avenue.	6	1	2	5	02210	*Marlou Terrace, W.R., Private way, from 307 Lamartine Street to northwesterly.	19	6	6	2	02130
Marine Road, S.B., Public way, from opposite 1520 Columbia Road near 208 I Street to	0	1	2	5	02210	Marlowe Street, Dor., Public way, from 239 Park Street to 12 Vinson Street.	16	1	3	7	02124
1756 Columbia Road. 1 - 161, 102 - 188	7 7	1 2	2 2	5 5	02127	Marmion Street, W.R., Public way, from 33 Cornwall Street to 8 Germania Street.	11	6	6	2	02130
2 - 96 Marion Court, E.B., Private way, from 197	/	Z	Z	3	02127	Marotta Way, S.B. Note; see Orton-Marotta Way.					
Marion Street to southwesterly.	1	5	1	9	02128	Marr Bridge, Dor. Note; see John T. Marr Bridge.					
Marion Place, E.B., Public way, from 43 Marion Street to approximately 164 feet southwesterly.	1	7	1	6	02128	Marsh Lane, B.P., Public way, from Creek Square to 35 Union Street.	3	6	1	1	02108
Marion Street, E.B., Public way, from between 220 and 236 Bremen Street to 417 Meridian Street.						Marsh Street, Dor., Public way, from 639 Gallivan Boulevard to Hallet-Davis Street.	16	12	3	7	02124
1 - 25, 2 - 30 27 - 111, 34 - 114	1	8 7	1	6 6	02128 02128	*Marshall Block, Chsn., Private way, from 50 Chappie Street to northwesterly.	2	7	1	1	02129
113 - 189, 116 - 188 191 - 255, 192 - 258	1 1	6 5	1 1	6 6	02128 02128	Marshall Place, Chsn., Private way, from 40 Chappie Street to northwesterly.	2	7	1	1	02129
Marion Street, H.P., Private way, from 8 Ernest Avenue to the Boston and Dedham Boundary Line.	18	20	6	8	02136	Marshall Street, B.P., Public way, from 149 Hanover Street to 41 Union Street.	3	6	1	1	02108
*Marion Street, W.R., Private way, from 200 Florence Street to near 19 Harrison Street.	19	13	5	2	02131	<b>Marshall Street,</b> W.R., Private way, from 97 Spring Street to northwesterly.	20	5	6	6	02132
Mariposa Street, H.P., Public way, from 94 Blake Street to 114 Wood Avenue.	18	6	5	8	02126	Marshfield Street, Dor., Rox., Public way, from 28 Clifton Street to 279 Norfolk Avenue.	8	6	7	3	02119
Mark Street, Rox., Public way, from 124 Day Street to approximately 204 feet	10	0	-	10		*Marston Street, H.P., Private way, from 175 Austin Street to the M.B.T.A. Railroad.	18	22	5	8	02136
southeasterly. Market Square, Bri., at the junction of Market	10	9	6		02130	Martha Road, B.P., Public way, from Charles Street at Leverett Circle to Lomasney Way.	3	5	8	1	02114
Street and Washington Street. Market Street, B.P., Public way, from 48	22	3	9	4	02135	*Martha Williams Way, Rox., Private way, from 35 Edgewood Street to approximately 314 feet southeasterly.	12	4	7	10	02119
Canal Street to near 155 Friend Street.	3	6	1	1	02114	Martin Street, W.R., Public way, from 157 La Grange Street to 355 Park Street.		10	6	6	02132

Street	Wd	Prec	Dist	PWI	D Zip	Street	Wd	Prec	Dist	PWI	) Zip
Martin A. Coughlin Bypass Road, E.B., from Chelsea Street to Frankfort Street. Note; this roadway, is under the care, control and custody of the M.P.A.	1	2	1	9	02128	Massachusetts Avenue, B.P., Dor., Rox., Public way, from between 704 and 716 Columbia Road at Edward Everett Square to Harvard Bridge at the Charles River. Note; the portion of Massachusetts Avenue,					
*Martin Luther Road, W.R., Private way, from Baker Street between Veterans of Foreign Wars Parkway (in the City of Boston) and Spiers Road (in the Town of Newton) to Gethsemane Cemetery.	20	17	6	6	02132	from Boylston Street to Newbury Street, is under the care, control and custody of the MassDOT. 1 - 61, 2 - 128 83 - 127	5 5	9 10			02115 02115
Martin Luther King Jr. Boulevard, Rox., Public way, from 401 Warren Street to opposite 2805 Washington Street. 1 - 167	11	2	7	10	02119	134 - 152, 135 - 199 156 - 284, 201 - 221 225 - 295 290 - 378	4 4 4 4	6 5 7 5	8 7 8 7	1/10 1/10 1/10 1/10	02115 02115 02115 02115
169 - 300	12	5	7	10	02119	299 - 367 390 - 400	4 9	8 2			02115 02115
*Martinwood Road, W.R., Private way, from 28 Asticou Road to 316 South Street.	19	7	6	2	02130	391 - 635 402 - 630 648 - 840, 649 - 841	9 9 8	3 2 2	7	1/10	02115 02118 02118
Marvin Street, Rox., Public way, from Shawmut Avenue between Malcolm X Boulevard and Vernon Street to 2315 Washington Street.	9	5	7	10	02119	842 - 1086, 851 - 1085 1087 - 1097 1088 - 1180 1101 - 1309, 1182 - 1310	8 7 7 7	6 9 8 9			02118 02118 02125 02125
Maryanna Road, W.R., Private way, from 27 Grew Avenue to southwesterly.	18	9	5	8	02131	Massachusetts Turnpike, B.P., Bri., from near 75 Kneeland Street to the Boston and					
Mary Boyle Way, S.B., Public way, from General Jozef Pilsudski Way to Joseph Agri Street.	7	6	2	5	02127	Brookline Boundary Line and after an interval, from the Boston and Brookline Boundary Line to the Boston and Newton Boundary Line.					
Maryknoll Street, Dor., Public way, from 233 Manchester Street to between 1061 and 1082 Morton Street.						Note; this turnpike, is under the care, control and custody of the MassDOT.					
Odd Even	18 17	1 14	4 3	7 7	02126 02126	Massasoit Street, H.P., Public way, from 706 River Street to the Neponset River Reservation.	18	5	5	8	02126
Maryknoll Terrace, Dor., Public way, from 27 Maryknoll Street to approximately 180 feet northwesterly.	18	1	4	7	02126	Matchett Street, Bri., from 20 Bellamy Street to 687 Washington Street. Public way, from 687 Washington Street to 95					
Maryland Street, Dor., Public way, from near 34 Bay Street to between 77 and 87 Savin Hill Avenue.	15		2	2	02125	Perthshire Road. *Private way, from 95 Perthshire Road to 20 Bellamy Street.	22	13	9	4	02135
Odd Even	15 13	6 10	3 3	3 3	02125 02125	*Mather Court, Dor., Private way, from 56 Mather Street to opposite 42 Sharp Street.	17	6	4	7	02124
Mascoma Street, Dor., Public way, from 76 Lawrence Avenue to 209 Quincy Street. 2 - 20, 15 - 21 5 - 9	14 13	1 1	4 7	3 3	02121 02121	Mather Street, Dor., Public way, from 29 Allston Street to 1635 Dorchester Avenue. 1 - 11, 2 - 36 15 - 59, 38 - 60	16 17	3	3 4	7 7	02124 02124
<b>Mascot Street,</b> Dor., Public way, from opposite 15 Mountain Avenue to 339 Norfolk Street.	14	13	4	7	02124	Matignon Road, Dor., Public way, from 47 Manor Street to 131 Train Street.	16	7	3	7	02124
*Mason Court, Chsn., Private way, from 63 Sullivan Street to southeasterly.	2	5	1	1	02121	Mattakeeset Street, H.P., Public way, from between 99 and 123 Edgewater Drive to 644					
Mason Street, B.P., Public way, from Avery Street near Tremont Street to 30 West Street.	3	8	2	1	02111	River Street. Odd Even	18 18	5 4	5 4	8 8	02126 02126
Mason Street, H.P., Public way, from 1484 Hyde Park Avenue to the Neponset River Reservation.	18	18	5	8	02136	Mattapan Square, Dor., at the junction of Blue Hill Avenue, Cummins Highway and River Street.	18 !	/4/21	4/5	7/8	02126
						Mattapan Street, Dor., Public way, from 205 Almont Street to 1387 Blue Hill Avenue.	18	3	5	7	02126
						*Matthew Street, Dor., Private way, from opposite 278 Norfolk Street to northeasterly.	17	7	4	7	02124
						Matthews Street, B.P., Public way, from 209					

Matthews Street, B.P., Public way, from 209 Congress Street to between 100 and 150 Federal Street.

3 6 1 1 02110

Street	Wd	Prec	Dist	PWI	D Zip	Street	Wd	Prec	Dist	PWI	D Zip
<b>Maurice J. Tobin Bridge,</b> Chsn., Chelsea, from Chelsea Street near Henley Street (in the City of Boston) over the Mystic River to Fourth Street (in the City of Chelsea).	2	2	1	1	02129	<ul> <li>McCraw Street Footway, W.R., Public way, from opposite 87 Guernsey Street to 2 McCraw Street.</li> <li>*McDonald Avenue, Bri., Private way, from</li> </ul>	20	8	5	6	02131
<b>Maverick Square,</b> E.B., Public way, from between 127 and 147 Maverick Street to between 190 and 202 Sumner Street.	1	3	1	9	02128	305 Everett Street to opposite 15 Speedway Avenue.	22	1	9	4	02134
Maverick Street, E.B., Public way, from opposite 40 New Street to approximately 387	-	0		,	02120	<ul> <li>*McDonough Court, H.P., Private way, from 87 Readville Street to northwesterly.</li> <li>McDonough Way, S.B.</li> </ul>	18	20	5	8	02136
feet southeast of 2 Jeffries Street. 1 - 25, 2 - 118 41 - 177, 140 - 180	1 1	43	1 1	9 9	02128 02128	Note; see Colonel Michael J. McDonough Way.					
181 - 305, 184 - 306 307 - 409, 312 - 410 <b>Maxfield Street,</b> W.R., Public way, from 97	1 1	2 1	1 1	9 9	02128 02128	McGovern Footbridge, Dor. Note; see Reverend James L. McGovern Footbridge.					
Bellevue Street, W.K., Fubic way, from 97 Bellevue Street to 333 La Grange Street. Maxwell Street, Dor., Public way, from 93	20	14	6	6	02132	McGreevey Way, Rox., Public way, from 629 Parker Street to approximately 296 feet					
Milton Avenue to 60 Nelson Street. May Street, W.R., Public way, from 917	17	10	7	7	02124	northwest of 21A Cornelia Street. Odd Even	10 10	1 2	8 8	10 10	02120 02120
Centre Street to opposite 257 Pond Street. Maybrook Street, Dor., Public way, from 132	19	2	6	2	02130	McKay Place, E.B., Public way, from 212 Maverick Street to approximately 126 feet	10	2	0	10	02120
Glenway Street to 83 Greenwood Street. Maybury Street, Rox., Public way, from 22	14	2	4	3	02121	northeasterly. *McKenna Terrace, W.R., Private way, from	1	2	1	9	02128
Holborn Street to 35 Quincy Street. Mayfair Street, Rox., Public way, from	12	6	7	3	02121	1940 Centre Street to the M.B.T.A. Railroad. McKinley Square, B.P., Public square, the	20	12	6	6	02132
opposite 45 Elmore Street to near 165 Martin Luther King Jr. Boulevard. <b>Note;</b> the portion of Mayfair Street at Martin Luther King Jr. Boulevard, is a set of stairs.	12	3	7	10	02119	open space around the Custom House between 74 Central Street and 175 State Street.	3	6	1	1	02109
<b>Mayfield Street,</b> Dor., Public way, from 40 Bakersfield Street to 1011 Dorchester Avenue. 1 - 41, 2 - 40	13	8	3	3	02125	McKone Street, Dor., Public way, from 280 Neponset Avenue to 961 William T. Morrissey Boulevard.	16	10	3	7	02122
64 - 80, 65 - 81	13	6	3	3	02125	McLellan Street, Dor., Public way, from 682 Blue Hill Avenue to 27 Bradshaw Street.		-		2	00101
Mayhew Street, Dor., Public way, from 230 Boston Street to 70 Roseclair Street.	7	9	2	3	02125	Odd Even	14 14	7 6	4 4	3 3	02121 02121
Maynard Street, W.R., Public way, from 40 Dale Street to 402 Poplar Street.	18	9	5	8	02131	McManus Court, Chsn., Private way, from 28 St. Martin Street to northwesterly.	2	7	1	1	02129
*Maywood Park, Rox., Private way, from 18 Maywood Street to northeasterly.	12	4	7	10	02119	*McNulty Court, Chsn., Private way, from 118 Medford Street to O'Reilly Way between Monument Street and Tufts Street.	2	2	1	1	02129
Maywood Street, Rox., Public way, from 249 Blue Hill Avenue to 368 Warren Street. Odd Even	12 12	6 4	7 7	10 10	02119 02119	*Meacham Street, H.P., Private way, from American Legion Highway near Clare Avenue to southeast of 130 Bradlee Street.	18	8	5	8	02136
*Maywood Terrace, Rox., Private way, from 13 Maywood Street to southwesterly.	12	6	7	10	02119	*Mead Street, Bri., Private way, from 86 Raymond Street to northeasterly.	22	2	9	4	02134
McArdle Bridge, E.B., Chelsea. Note; see Andrew P. McArdle Bridge.						Mead Street, Chsn., Public way, from 332 Bunker Hill Street to opposite 364 Main					
<b>McBride Street</b> , W.R., Public way, from 114 South Street to opposite 3520 Washington Street.						Street. <b>Note;</b> there is a portion of Mead Street, betweet Bunker Hill Street and Russell Street, that is a stairway.					
1 - 129 2 - 128 130 - 174, 130 - 175	11 11 11	10 9 8	6 6 6	2 2 2	02130 02130 02130	1 - 39, 2 - 58 41 - 61	2 2	6 5	1 1	1 1	02129 02129
McClellan Highway, E.B. Note; see William F. McClellan Highway.						Mead Street Court, Chsn., Private way, from opposite 25 Mead Street to northwesterly.	2	6	1	1	02129
McCormick Square, E.B., at the junction of Jeffries Street, Sumner Street and Webster Street.	1	1	1	9	02128	Meadow Road, H.P., Public way, from 277 Neponset Valley Parkway to approximately 1,800 feet southwesterly.	18	20	5	8	02136
McCraw Street, W.R., Public way, from 329 Belgrade Avenue to approximately 125 feet northerly at the M.B.T.A. Railroad.	20	8	5	6	02131	Meadowbank Avenue, Dor., from 240 River Street to southwesterly.					

Street	Wd	Prec	Dist	PWI	D Zip	Street	Wd	Prec	Dist	PW	D Zip
Public way, from 240 River Street to approximately 27 feet southwest of 19 Ledgebrook Road. *Private way, from the end of the public way				_		1 - 107 2 - 114 115 - 131 118 - 128	17 17 16 16	6 3 3 1	4 4 3 3	7 7 7 7	02124 02124 02124 02124
to southwesterly. <b>Meadowview Road,</b> H.P., Public way, from 59 Stanbro Street to approximately 250 feet	18	1	4	7	02126	Melville Lane, Dor., Public way, from 1 Melville Avenue to approximately 167 feet southeasterly.	17	6	4	7	02124
southwest of 75 Millstone Road. <b>Mechanic Street,</b> B.P., Private way, from 221 Hanover Street to southeasterly.	18 3	20 3	5 1	8	02136 02113	Melvin Avenue, Bri., Public way, from 301 Allston Street to 1546 Commonwealth Avenue.	21	10	9	4	02146
Medallion Avenue, S.B., Public way, from Iron Street to West First Street between A Street and B Street.	6	1	2	5	02210	Melvinside Terrace, Dor., from 1129 Dorchester Avenue to 100 Pleasant Street. Public way, from 1129 Dorchester Avenue to					
<b>Medfield Street,</b> B.P., Public way, from 452 Park Drive to 134 St. Mary's Street.	21	1	8	10	02215	22 Deer Street. *Private way, from opposite 22 Deer Street to 100 Pleasant Street.	15	4	3	3	02125
<b>Medford Street,</b> B.P., Public way, from 239 Causeway Street to 92 North Washington Street.	3	4	1	1	02114	<b>Memorial Circle,</b> Rox., at the junction of Fenway, Westland Avenue and the Westland Avenue entrance to the Back Bay Fens.					
<b>Medford Street</b> , Chsn., Public way, from Chelsea Street between Thirteenth Street and Vine Street to 525 Main Street and near 443 Bunker Hill Street.						Note; this circle, is under the care, control and custody of D.C.R. Mendell Way, W.R., Public way, from 31	4	7	8	10	02115
1 - 281, 2 - 146 152 - 266 270 - 420 283 - 565, 424 - 566	2 2 2 2	2 4 5 7	1 1 1 1	1 1 1 1	02129 02129 02129 02129 02129	Dalrymple Street to 142 School Street. Mendelssohn Street, W.R., from between 4555 and 4577 Washington Street to northwest of 11 Nikisch Avenue.	11	4	6	2	02130
Medway Street, Dor., Public way, from 1190 Adams Street to 6 Ventura Street.	17	13	3	7	02124	Public way, from between 4555 and 4577 Washington Street to opposite 11 Nikisch Avenue.					
*Meehan Place, W.R., Private way, from 173 Green Street to southwesterly.	11	7	6	2	02130	*Private way, from opposite 11 Nikisch Avenue to northwesterly.	20	9	5	6	02131
Meehan Street, W.R., Public way, from 16 Rossmore Road to Williams Street at the rear of 3492 Washington Street.	11	8	6	2	02130	Mendum Street, W.R., Public way, from opposite 57 Fairview Street to 129 Walter Street.	20	4	5	6	02131
Melba Way, H.P., Public way, from 98 Safford Street to 52 Tacoma Street.	18	8	5	8	02136	Menlo Street, Bri., Public way, from 23 Henshaw Street to opposite 19 Sparhawk Street.	22	3	9	4	02135
Melbourne Street, Dor., Public way, from 147 Centre Street to 112 Welles Avenue.	16	3	3	7	02124	Menton Street, Dor., Public way, from 48 Groveland Street to 25 Standard Street.	18	1	4	7	02126
<ul> <li>Melcher Street, S.B., Public way, from opposite 319 A Street to 253 Summer Street.</li> <li>Mellen Street, Dor., Public way, from opposite</li> </ul>	6	1	2	5	02210	*Mercedes View Street, W.R., Private way, from Beechland Circle to Beram Avenue.	18	11	5	6	02131
<ul><li>11 Montague Street to 32 Ocean Street.</li><li>*Mellish Road, Dor., Private way, from 1044</li></ul>	17	9	4	7	02124	<b>Mercer Street,</b> H.P., Public way, from 41 Tileston Street to approximately 214 feet northeasterly.	18	5	5	8	02126
Adams Street to southeasterly. North side. South side.	16 17	11 13	3 3	7 7	02124 02124	Mercer Street, S.B., Public way, from Columbia Road between James O'Neill Street and Old Harbor Street to 172 Dorchester					
Melnea Cass Boulevard, B.P., Rox., Public way, from Columbus Avenue near St. Cyprian's Place to 811 Massachusetts Avenue. At Massachusette Avenue.	8	2	7	10	02119	Street. 1 - 85 2 - 52 68 - 134, 89 - 133	7 7 7	5 4 6	2 2 2	5 5 5	02127 02127 02127
From Albany Street to Massachusetts Avenue.	8	3	7	10	02120	Merchants Row, B.P., Public way, from Chatham Street to between 84 and 92 State					
From Albany Street to Washington Street.	8	4	7	10	02120	Street. 1 - 35, 2 - 54	3	6	1	1	02109
From Columbus Avenue to Washington Street.	9	4	7	10	02120	37 - 45	3	1	1	1	02109
Melrose Street, B.P., Public way, from 138 Arlington Street to 99 Broadway.	5	1	2	1	02116	Mercier Avenue, Dor., Public way, from 76 Alicia Road to 1989 Dorchester Avenue.	17	4	3	7	02124
<b>Melton Road,</b> Bri., Public way, from opposite 48 Blenford Road and 4 Nottinghill Road to 57 Wallingford Road.	21	13	9	4	02135	Meredith Street, W.R., Public way, from opposite 93 Clement Avenue to 55 Kenneth Street.	20	11	6	6	02132
Melville Avenue, Dor., Public way, from 1607 Dorchester Avenue to 510 Washington Street.						Meridian Street, E.B., Public way, from the Andrew P. McArdle Bridge to between 127					

Street	Wd	Prec	Dist	PW	D Zip	Street	Wd	Prec	Dist	PW	D Zip
and 144 Maverick Street near 46 Maverick Square.						Parkway to the Boston and Milton Boundary Line.					
1 - 167, 2 - 156 230 - 300, 235 - 271	1 1	4 6	1	9 9	02128 02128	Public Way, from a point approximately 425 feet northwest of 4407 Washington Street to					
273 - 375, 306 - 408	1	7	1	9	02128	121 Pierce Street and after an interval, from a					
379 - 501, 412 - 480	1	8	1	9	02128	point approximately 138 feet southeast of 490					
<b>Merlin Street,</b> Dor., Public way, from 8 Athelwold Street to 537 Park Street.	17	1	4	3	02124	Truman Parkway to 3 Edith Street and after an interval, from opposite 110 Beacon Street to the Boston and Milton Boundary Line.					
Merola Park, Dor., Public way, from opposite						*Private way, from 490 Truman Parkway to					
23 Cookson Terrace to 31 Crossman Street.	18	2	4	7	02126	approximately 138 feet southeasterly and after an interval, from 4 Edith Street to 110					
Merriam Street, W.R., Public way, from 29 Brookside Avenue to 5 Minton Street.						Beacon Street. 1 - 23, 2 - 26	20	9	5	6	02131
<b>Note:</b> there is a branch to Merriam Street,						34 - 112, 39 - 265	18	10	5	6/8	02131
from 16 Merriam Street to approximately 87						116 - 434, 273 - 431	18	9	5	6/8	02131
feet northwesterly.	11	6	6	2	02130	439 - 631 442 - 640	18 18	14 8	5 5	8 8	02136 02136
Merrill Street, Dor., Public way, from 31 Erie						641 - 769, 646 - 768	18	15	5	8	02130
Street to 22 Glenarm Street.	14	4	4	2	02121	840 - 982, 841 - 983	18	16	5	8	02136
Odd Even	14 14	4 6	4 4	3 3	02121 02121	Metropolitan Circle, H.P., Public way, from					
		U	•	0	02121	230 Metropolitan Avenue to approximately					
<b>Merrimac Street,</b> B.P., Public way, from opposite 150 Staniford Street to 50 Sudbury						163 feet northeasterly.	18	9	5	8	02131
Street.	3	6	1	1	02114	Meyer Court, W.R., Public way, from 43					
Merritt Street, W.R., Private way, from 32						Meyer Street to approximately 140 feet	10		-	-	
Custer Street to southeasterly.	11	9	6	2	02130	southwesterly.	19	12	6	6	02131
*Merton Place, Rox., Private way, from 137						Meyer Street, W.R., Public way, from 6 Organ					
Centre Street to northwesterly.	11	1	7	10	02119	Park Street to approximately 220 feet northwest of opposite 34 Catherine Street.	19	12	6	6	02131
Meshaka Street, W.R., from 5316 Washington						Miami Avenue, W.R., from 43 Cass Street to					
Street to the Boston and Dedham Boundary Line.						64 Johnson Street.					
Public way, from 5316 Washington Street to						Public way, from 43 Cass Street to approximately 95 feet southwest of Earnshaw					
approximately 322 feet southeasterly,						Street.					
northeasterly and southwesterly. *Private way, from the end of the public way						*Private way, from the end of the public way	•		-	-	
to the Boston and Dedham Boundary Line.	20	15	6	6	02132	to 64 Johnson Street.	20	16	6	6	02132
Messinger Street, Dor., from 41 Livermore						*Miami Terrace, W.R., Private way, from 15 Miami Avenue to Powell Street.	20	16	6	6	02132
Street to 67 Woodhaven Street. Public way, from 38 Brockton Street to 158						Michael Road, Bri., Public way, from opposite					
Colorado Street.						the rear of 21 Rushmore Street to					
*Private way, from 67 Woodhaven Street to 37						approximately 210 feet northwesterly.	22	9	9	4	02135
Brockton Street and after an interval, from 159 Colorado Street to 146 Alabama Street						Michaelangelo Street, B.P., Public way, from					
and after an interval, from 83 Hebron Street						48 Charter Street to approximately 124 feet					
to 41 Livermore Street.						southwesterly.	3	2	1	1	02113
Odd Even	18 18	3 21	5 5	7 7	02126 02126	Michigan Avenue, Dor., Public way, from 21					
	10	21	5	/	02120	Columbia Road to opposite 102 Erie Street. Odd	14	2	4	2	02121
<b>Metcalf Street,</b> W.R., Public way, from 94 Durnell Avenue to 66 Penfield Street.	20	2	5	6	02131	Even	14 14	3 6	4 4	3 3	02121
Durlich Avenue to 00 Felliteta Street.	20	2	5	0	02131	Middle Street, S.B., Public way, from 480					
						Dorchester Avenue to 339 Dorchester Street.	7	5	2	5	02127
						Middlesex Street, Chsn., Public way, from 25					
						Lyndeboro Street to 398 Main Street. Odd	2	7	1	1	02129
						Even	$\frac{2}{2}$	6	1	1	02129
						Middleton Street, Dor., Public way, from 393					
						Norfolk Street to 4 Theodore Street.					
						Odd	14	13	4	7	02124
						Even	14	5	4	7	02124
						Midland Street, Dor., Public way, from					
						opposite 65 Bay Street to 95 Savin Hill	12	10	2	2	02125
Metropolitan Avenue, H.P., W.R., from a point approximately 425 feet northwest of						Avenue.	13	10	3	3	02123
point approximately 425 feet northwest of 4407 Washington Street to 121 Pierce Street						Midvale Road, W.R., Public way, from 177 Corey Street to 116 Maple Street.	20	18	6	6	02132
and after an interval, from 490 Truman						Corey Succe to 110 Maple Succe.	20	10	6	6	02132

Street	Wd	Prec	Dist	PWI	D Zip	Street	Wd	Prec	Dist	PW	D Zip
<b>Mildred Avenue,</b> Dor., Public way, from 26 Babson Street to 566 Norfolk Street.	18	2	4	7	02126	1 - 111, 2 - 110 113 - 209, 114 - 192	16 16	11 12	3 3	7 7	02124 02124
<b>Miles Street,</b> Rox., Public way, from between 82 and 92 Bragdon Street to 89 West Walnut Park.	11	4	6	10	02119	Milton Street, H.P., Public way, from 1725 Hyde Park Avenue to Sprague Street at West Milton Street.					
<b>Milford Street,</b> B.P., Public way, from 251 Shawmut Avenue to 532 Tremont Street.	3	7	2	1	02118	<b>Note;</b> the portion of Milton Street, from 1725 Hyde Park Avenue to the Neponset Valley Parkway, is under the care, control and					
Milk Street, B.P., Public way, from 70 East India Row to 310 Washington Street.	3	6	1	1	02109	custody of the D.C.R. 55-59	18 18 18	20 19 18	3 3 3	8 8 8	02136 02136 02136
2 - 22 Mill Street, Dor., Public way, from 317	3	6	1	1	02108	*Milton Terrace, H.P., Private way, from 44	10	10	5	0	02150
Freeport Street to 96 Victory Road. *Millburn Place, B.P., Private way, from	16	2	3	7	02122	Milton Avenue to approximately 345 feet southeasterly.	18	16	3	8	02136
Reed Street between East Lenox Street and Newcomb Street to northwesterly.	9	3	7	10	02118	<b>Milwood Street,</b> Dor., Public way, from 461 Gallivan Boulevard to between 42 and 64 Milton Street.	16	11	3	7	02124
*Miller Park, Rox., Private way, from 473 Dudley Street to southwesterly.	8	5	7	3	02119	*Milwood Terrace, Dor., Private way, from 64 Milton Street to 36 Milwood Street.	16	11	3	7	02124
Millet Street, Dor., Public way, from 96 Harvard Street to 79 Southern Avenue. 1 - 55, 2 - 54	17	1	4	3	02124	Minden Street, Rox., Public way, from 34 Day Street to near 33 Walden Street.	10	6	6	2	02130
64 - 100, 65 - 99 104 - 152, 107 - 153 <b>Millicent Way</b> , B.P., Public way, from East Berkeley Street between Castle Court and	17 17	3 5	4 4	7 7	02124 02124	<b>Mindoro Street,</b> Rox., Public way, from Prentiss Street between Halleck Street and the M.B.T.A. Railroad to Station Street between Halleck Street and the M.B.T.A. Railroad.	9	4	7	10	02120
Village Court to opposite 136 Shawmut Avenue. <b>Note;</b> this way, is a public footway only.	5	1	2	1	02118	<b>Miner Street,</b> B.P., Public way, from 843 Beacon Street to approximately 311 feet southeasterly at the M.B.T.A. Railroad.					
Millmont Street, Rox., Public way, from 44 Highland Street to opposite 46 Lambert	_	_	_			Odd Even	21 21	1 2	8 8	1 1	02215 02215
Avenue. Mills Street, Rox., Public way, from 25 Dale	9	5	7	10	02119	*Minnie Court, S.B., Private way, from 108 I Street to easterly.	6	6	2	5	02127
Street to 14 Rockland Street. <b>Millstone Road,</b> H.P., from opposite 42	12	3	7	10	02119	*Minot Park, Dor., Private way, from 245 Minot Street to northwesterly.	16	8	3	7	02124
Meadowview Road to 66 Prescott Street. Public way, from opposite 42 Meadowview Road to 1916 Hyde Park Avenue. *Private way, from 1916 Hyde Park Avenue to 66 Prescott Street.	18	20	5	8	02136	<b>Minot Street</b> , Dor., Public way, from 40 Carruth Street to 397 Neponset Avenue. 1 - 45, 2 - 42 49 - 207, 50 - 206	16 16	10 9	3 3	7 7	02122 02122
Milton Avenue, Dor., Public way, from 78	10	20	5	0	02150	209 - 303 220 - 304	16 16	8 11	3 3	7 7	02124 02124
Gallivan Boulevard to near 8 Woodrow Avenue. 1 - 83, 2 - 50 64 - 86	17 17	7 8	3 3	7 7	02124 02124	Minton Street, W.R., Public way, from 53 Brookside Avenue to 324 Amory Street and after an interval, from opposite 288 Amory	11	ſ	ſ	2	02120
85 - 125, 90 - 118 120 - 196 127 - 187	17 17 17	10 4 12	4 3 4	, 7 7 7	02124 02124 02124 02124	Street to opposite 243 Lamartine Street. <b>Mishawum Street,</b> Chsn., Public way, from opposite 525 Main Street to between 547 and	11	6	6	2	02130
Milton Avenue, H.P., from the Neponset River	17	12	7	/	02124	572 Rutherford Avenue.	2	7	1	1	02129
to southeast of Prospect Street. Public way, from 53 Beacon Street to near 8 Prospect Street. Private way, from the Neponset River to 6						Mission Street, Rox., Public way, from 782 Huntington Avenue to 16 Stockwell Street. Odd Even	10 10	3 4	8 8	10 10	02115 02115
Pleasant Street and from near 8 Prospect Street to southeasterly.	18	16	5	8	02136	Mission Park Drive, Rox., Private way, from opposite 830 Huntington Avenue to opposite					
*Milton Place, B.P., Private way, from Federal Court to opposite 160 Federal Street.	3	6	1	1	02110	24 St. Albans Road. Mitchell Street, S.B., Public way, from 232	10	4	8	10	02115
						Old Colony Avenue to 217 West Ninth Street. Mitchell Bridge, Dor.	7	5	2	5	02127
Milton Street, Dor., Public way, from near 31						Note; see Francis J. Mitchell Bridge. Mohawk Street, S.B., Public way, from 32					
Hallet-Davis Street to approximately 80 feet southwest of 4 Rangeley Street at the M.B.T.A. Railroad near Fellsway Street.						General William H. Devine Way to opposite 26 Preble Street.	7	6	2	5	02127

Street	Wd	Prec	Dist	PWI	D Zip	Street	Wd	Prec	Dist	PW	D Zip
*Moloney Street, W.R., Private way, from 14 Moville Street to Webster Street between Moville Street and Spring Street.	20	5	6	6	02132	Montcalm Avenue, Bri., Public way, from 52 Dustin Street to 62 Glencoe Street.	22	6	9	4	02135
Monadnock Street, Dor., Public way, from opposite 52 Bird Street to 725 Dudley Street.	13	5	7	3	02132	Montclair Avenue, W.R., Public way, from 1569 Centre Street to 20 Colby Road. 1 - 81, 2 - 152	20	6	6	6	02131
Monastery Path, Bri., Public way, from 55 Warren Street to approximately 874 feet southwesterly.	21	9	9	4	02135	83 - 151 <b>Montebello Road,</b> W.R., Public way, from 46 Brookside Avenue to 475 Walnut Avenue.	20	1	5	6	02131
Monastery Road, Bri., Public way, from 71 Colborne Road to 160 Washington Street.	21	11	9	4	02135	1 - 31, 2 - 30 32 - 112, 35 - 113	11 11	6 5	6 7	2 2	02130 02130
Monks Street, S.B., Public way, from 686 East Seventh Street to 695 East Sixth Street.	6	8	2	5	02127	Montello Street, Dor., Public way, from 7 Arcadia Street to between 3 and 32 Robinson Street.	15	9	3	3	02122
<b>Monmouth Square,</b> E.B., at the junction of Brooks Street, Monmouth Street and White Street.	1	8	1	9	02128	Monterey Avenue, Dor., from opposite 45 Almont Street to southwest of 119 Alabama Street.	10	-	U	U	0
Monmouth Street, E.B., Public way, from 200 Brooks Street at 53 White Street to 379 Meridian Street. Odd	1	7	1	9	02128	Public way, from 5 Orlando Street to opposite 67 Savannah Avenue. *Private way, from opposite 45 Almont Street to 10 Orlando Street and after an interval,					
Even Monponset Street, H.P., Public way, from 670	1	8	1	9	02128	from 67 Savannah Avenue to southwest of 119 Alabama Street.	18	3	5	7	02126
River Street to the Neponset River Reservation.	18	5	5	8	02126	Montfern Avenue, Bri., Public way, from 340 Faneuil Street to 569 Washington Street.	22	7	9	4	02135
Monsignor Albert A. Jacobbe Road, E.B., from a point approximately 175 feet northwest of Clipper Ship Lane to						Montgomery Park, B.P., bounded by Dartmouth Street, Montgomery Street, Tremont Street and West Canton Street.	4	1	2	1	02116
approximately 173 feet southeast of Clipper Ship Lane. Public way, from Clipper Ship Lane to approximately 173 feet southeasterly.						<b>Montgomery Square,</b> B.P., at the junction of Clarendon Street, Montgomery Street and Tremont Street.	4	1	2	1	02116
*Private way, from Clipper Ship Lane to approximately 175 feet northwesterly.	1	3	1	9	02128	Montgomery Street, B.P., Public way, from 539 Tremont Street to 155 West Canton Street.	4	1	2	1	02116
Monsignor Dennis F. O'Callaghan Way, S.B., Public way, from near 28 General Lawrence J. Logan Way to near 391 Old Colony Avenue.	7	7	2	5	02127	Montmorenci Avenue, E.B., Public way, from Beachview Road at Drumlin Road to 225 Orient Avenue.	4	14	1	9	02110
Monsignor John J. O'Donnell Square, Dor., at the junction of Freeport Street and						Montrose Street, Rox., Public way, from 67 Moreland Street to 216 Warren Street.	12	1	7	10	02119
Neponset Avenue. <b>Monsignor Patrick J. Lydon Way</b> , Dor., Public way, from 581 Adams Street to 1848	16	10	3	7	02122	Montvale Street, W.R., Public way, from 85 Colberg Avenue to approximately 210 feet northwest of 11 Iona Street.	20	8	5	6	02131
Dorchester Avenue. Monsignor Reynolds Court, B.P., Private	16	6	3	7	02124	Montview Street, W.R., Public way, from 152	20	0	5	0	02151
way, from Monsignor Reynolds Way to southwesterly. <b>Note;</b> this way, is under the care, control and						Corey Street to 137 Mt. Vernon Street. 1 - 89, 30 - 94 2 - 26	20 20	12 18	6 6	6 6	02132 02132
custody of the B.H.A. Monsignor Reynolds Way, B.P., Public way,	8	1	2	1	02118	Monument Avenue, Chsn., Public way, from 71 Main Street to 43 Monument Square. 1 - 11, 2 - 13	2	1	1	1	02129
from 595 Harrison Avenue to opposite 1421 Washington Street.	8	1	2	1	02118	15 - 67, 18 - 60 <b>Monument Court,</b> Chsn., Public way, from 50	2	3	1	1	02129
Monsignor William J. Casey Highway, W.R., from Arborway to the Forest Hills Rotary at 113 Morton Street.						Winthrop Street to approximately 252 feet southwesterly.	2	3	1	1	02129
<b>Note;</b> this highway, is under the care, control and custody of the D.C.R.	11/19	8/10	5/6	2	02130	Monument Court, S.B., Private way, from 160 H Street to easterly.	7	2	7	5	02127
<ul> <li>Monson Street, Dor., Public way, from 29 Sturbridge Street to 20 Temple Street.</li> <li>Montague Street, Dor., Public way, from 10</li> </ul>	17	14	3	7	02126	Monument Square, Chsn., Public way, at and around the Bunker Hill Monument Grounds. 1 - 14, 31 - 50 15 - 29, 16 - 28	2 2	3	1 1	1 1	02129 02129
Ashmont Street to 19 Roslin Street.	17	9	4	7	02124	Monument Square, W.R., at the junction of					
Montana Street, Rox., Public way, from 71 Cheney Street to 76 Georgia Street.	12	2	7	10	02121	Centre Street and South Street. <b>Monument Street</b> , Chsn., Public way, from 170 Medford Street to 21 Monument Square.	19 2	8/9 4	6 1	2 1	02130 02129

Street	Wd	Prec	Dist	PWI	D Zip	Street	Wd	Prec	Dist	PW	D Zip
<b>Moody Street,</b> Dor., Public way, from 9 Dunbar Avenue to 14 Torrey Street.	17	8	4	7	02124	<b>Note;</b> the portion of Morton Street, from Forest Hills Street to Gallivan Boulevard, is under the care, control and custody of the					
Moon Street, B.P., Public way, from 29 Fleet Street to 1 North Square.	3	1	1	1	02113	MassDOT. 1 - 141, 2 - 156	11	8	6	7	02130
Moore Street, E.B., Public way, from 94 Cowper Street to near 119 William F. McClellan Highway.	1	11	1	9	02128	149 - 421 164 - 454 429 - 593 462 - 652, 595 - 619	19 12 14 14	7 7 8 11	6 7 4 4	7 7 7 7	02130 02130 02124 02126
*Moore Street, Rox., Private way, from opposite 70 South Bay Avenue to opposite 225 Southampton Street.	8	2	2	1	02118	623 - 705, 660 - 704 709 - 855, 760 - 864 712 - 864	14 14 14	14 5 13	4 4 4	7 7 7	02126 02126 02126
Mora Street, Dor., Public way, from 110 Milton Avenue to 839 Washington Street.	17	10	4	7	02124	869 - 915 870 - 970	18 17	2 10	4	7 7	02126 02126
Moraine Street, W.R., Public way, from 461 Centre Street at 435 South Huntington Avenue to 350 Jamaicaway.	19	3	6	2	02130	939 - 1069 972 - 1184 1071 - 1229 1188 - 1232	18 17 17 17	1 12 14 13	4 3 3 3	7 7 7 7	02126 02126 02126 02126
Moreland Street, Dor., Rox., Public way, from	17	5	0	2	02150	From Canterbury Street to Cemetery Road, westerly side only.	19	11	5	7	02131
25 Brook Avenue to 136 Warren Street. 1 - 73, 2 - 64 75 - 103 68 - 128, 107 - 133 130 - 146, 135 - 145	12 12 8 8	1 4 7 5	7 7 7 7	10 10 3/10 10	02119 02119 02119 02119 02119	*Morton Village Drive, Dor., Private way, from opposite 900 Morton Street to the M.B.T.A. Railroad	18	2	4	7	02126
Morey Road, W.R., Public way, from 53 Vincent Road to 183 Weld Street.	20	6	6	6	0211)	Moseley Street, Dor., Public way, from 26 Crescent Avenue to approximately 50 feet southeast of Sydney Street at the State Highway.	13	7	3	3	02125
<b>Morley Street,</b> Rox., Public way, from 35 Highland Street to approximately 239 feet northwesterly.	9	5	7	10	02119	Mosgrove Avenue, W.R., Public way, from 594 South Street to 4025 Washington Street.	19	, 11	5	6	02125
Morrell Street, W.R., from 23 Belle Avenue to 226 Spring Street. Public way, from 23 Belle Avenue to 111						Mossbank Footway, W.R., Public way, from 73 Louder's Lane to opposite 169 Moss Hill Road.	19	2	6	2	02130
Laurie Avenue. *Private way, from 116 Laurie Avenue to 226 Spring Street.	20	16	6	6	02132	Mossdale Road, W.R., Public way, from opposite 200 Moss Hill Road to 247 Moss Hill Road.	19	2	6	2	02130
<b>Morrill Street,</b> Dor., Public way, from opposite 45 Bakersfield Street to 35 Pleasant Street.	13	6	3	3	02125	Moss Hill Road, W.R., Public way, from opposite 363 Pond Street at 85 May Street to 400 Pond Street at 2 Woodland Road.	19	2	6	2	02130
Morris Street, E.B., Public way, from 218 Marion Street to 167 Putnam Street.	1	5	1	9	02128	Mother Julia Road, Dor., Public way, from opposite 30 Avondale Street to 2223 Dorchester Avenue.	17	13	3	7	02124
*Morrison Street, W.R., Private way, from 35 Coniston Road to 10 Weld Street.	20	4	5	6	02131	Moulton Street, Chsn., Public way, from	17	15	3	/	02124
Morrissey Boulevard, Dor. Note; see William T. Morrissey Boulevard.						Bunker Hill Street between Hunter Street and Vine Street to Moulton Way.	2	2	1	1	02129
<b>Morrow Road,</b> Bri., Public way, from opposite 60 Glencoe Street to 256 Market Street.	22	6	9	4	02135	*Moulton Way, Chsn., Private way, from 25 Moulton Street to Pine Street at 50 Decatur Street.	2	2	1	1	02129
Morse Street, Dor., Public way, from Ronald Street between Brinsley Street and the				2	02121	<b>Moultrie Street,</b> Dor., Public way, from 12 Allston Street to 592 Washington Street.	17	6	4	7	02124
<ul><li>M.B.T.A. Railroad to 156 Washington Street.</li><li>Morton Place, E.B., Private way, from 24 Saratoga Street to northeasterly.</li></ul>	14	4	4	3 9	02121 02128	Mountain Avenue, Dor., Public way, from opposite 156 Ballou Avenue to 160 Woodrow Avenue.	14	13	4	7	02124
*Morton Place, Rox., Private way, from 1430 Tremont Street to southwesterly.	10	5	8	9 10	02128	Mountfair Terrace, H.P., Public way, from 746 Truman Parkway to approximately 280 fast conducated	19	19	5	o	02126
Morton Street, B.P., Public way, from 59 Endicott Street to 54 Salem Street.	3	3	1	1	02113	feet southeasterly. <b>Mountfort Street</b> , B.P., Public way, from 806 Beacon Street to opposite 37 St. Mary's Street at the Boston and Brookline Boundary Line. 1 - 121, 2 - 100	21	18 2	8	8	02136 02215
						112 - 120 Moville Street, W.R., Public way, from 203	21	1	8	1	02215
<b>Morton Street,</b> Dor.,W.R., Public way, from 445 Arborway to 1085 Washington Street.						Spring Street to Webster Street. <b>Mozart Street,</b> Rox., Public way, from 322 Centre Street to 109 Lamartine Street.	20	5	6	6	02132

Street	Wd	Prec	Dist	PW	D Zip	Street	Wd	Prec	Dist	PWI	) Zip
1 - 81 2 - 96 85 - 95	10 10 19	9 7 4	6 6 6	2 2 2	02130 02130 02130	Mt. Vernon Street, Chsn., Public way, from Adams Street and Lowney Way to approximately 115 feet north of Mt. Vernon Avenue.	2	3	1	1	02129
<b>Mt. Ash Road,</b> H.P., Public way, from 61 Cleveland Street to approximately 455 feet northeasterly.	18	12	5	8	02136	Mt. Vernon Street, Dor., Public way, from 196 Boston Street to Columbia Road at the Southeast Expressway (General Casimir					
<ul><li>Mt. Bowdoin Green, Dor., Public way, from opposite 8 Bowdoin Avenue to opposite 19 Bowdoin Avenue.</li><li>Note; the green space, within the Laying Out</li></ul>						Pulaski Skyway section) and after an interval, from Old Colony Avenue under Columbia Road to approximately 3,700 feet southeasterly at the Calf Pasture Pumping					
of Bowdoin Avenue.	14	4	4	2	02121	Station. Note; the portion of Mt. Vernon Street, from					
Mt. Bowdoin Terrace, Dor., Public way, from 29 Eldon Street to 19 Mallon Road.	14	4	4	3	02121	Old Colony Avenue under Columbia Road to William T. Morrissey Boulevard, is under the					
Mt. Calvary Road, W.R., Public way, from 846 Canterbury Street to 366 Cummins Highway.	18	7	5	2	02131	care, control and custody of the D.C.R. 1 - 39, 2 -38 44 - 122, 51 - 59 260 - 400, 263 - 385	7 7 13	9 8 3	2 2 3	3 3 3	02125 02125 02125
<b>Mt. Cushing Terrace,</b> Dor., Public way, from 20 Cushing Avenue to 40 Upham Avenue.	13	6	3	3	02125	Mt. Vernon Street, W.R., Public way, from					
<b>Mt. Everett Street,</b> Dor., Public way, from 30 Hamilton Street to 327 Quincy Street.	15	1	3	3	02125	1977 Centre Street to 100 Vermont Street. 1 - 211, 48 - 210 2 - 8	20 20	12 5	6 6	6 6	02132 02132
<b>Mt. Hood Road,</b> Bri., Public way, from 1642 Commonwealth Avenue to 96 Corey Road.	21	12	9	4	02146	16 - 42 Mt. Washington Place, S.B., Private way,	20	13	6	6	02132
<b>Mt. Hope Street,</b> W.R., Public way, from 454 Hyde Park Avenue to approximately 550 feet						<ul> <li>*Mt. Washington Trace, S.B., Filvate way, from 413 East Eighth Street to southerly.</li> <li>*Mt. Washington Way, S.B., Private way,</li> </ul>	7	3	2	5	02127
southwest of 836 Canterbury Street at Mt. Hope Cemetery.	18	7	5	2	02131	from A Street between Binford Street and Iron Street to Channel Center Street.	6	1	2	5	02210
Mt. Ida Road, Dor., Public way, from 281 Bowdoin Street to 43 Robinson Street. 1 - 79	15	7	3	3	02122	Mugar Way, B.P. Note; see David G. Mugar Way.					
2 - 34	15	3	3	3	02122	Mullins Way, B.P.					
36 - 42, 83 - 115	15	9	3	3	02122	Note; see William E. Mullins Way.					
At Ronan Park.	15	9	3	3	02122	Mulvey Street, Dor., Public way, from					
Mt. Pleasant Avenue, Rox., Public way, from 251 Dudley Street to 409 Dudley Street. 1 - 89	8	4	7	10	02119	opposite 90 Mattapan Street to 641 Walk Hill Street.	18	3	5	7	02126
2 - 76	8	3	7	10	02119	Mulvey Terrace, Rox., Private way, from 79			-	10	00110
80 - 146, 95 - 149	8	7	7	10	02119	Marcella Street to 24 Thwing Street.	11	1	7	10	02119
*Mt. Pleasant Place, Rox., Private way, from 291 Dudley Street to southwesterly.	8	3	7	10	02119	Munroe Street, Rox., Public way, from 67 Humboldt Avenue to opposite 215 Walnut Avenue.					
<b>Mt. Pleasant Street</b> , H.P., Public way, from 26 Pond Street to 119 Summit Street.	18	16	5	2	02136	1 - 90 65 - 97	12 12	2 5	7 7	10 10	02119 02119
*Mt. Pleasant Terrace, Rox., Private way, from 39 Mt. Pleasant Avenue to	10	10	5	-	02150	92 - 116 99 - 115	12 12 12	8 3	, 7 7	10 10 10	02119 02119 02119
approximately 150 feet southwesterly. <b>Mt. Vernon Avenue,</b> Chsn., Public way, from	8	4	7	10	02119	*Munson Street, B.P., Private way, from 829 Beacon to approximately 147 feet					
63 Chestnut Street to 1 Mt. Vernon Street.	2	3	1	1	02129	southeasterly. Murdock Street, Bri., Public way, from 731	21	2	8	1	02215
*Mt. Vernon Place, B.P., Private way, from opposite 5 Joy Street to approximately 90 feet northeasterly.	5	3	8	1	02108	Cambridge Street to opposite 145 North Beacon Street. 1 - 15, 2 - 68	22	3	9	4	02135
*Mt. Vernon Square, B.P., Private way, from Public Alley No. 301 at the rear of 14						17 - 157, 72 - 156 *Murdock Terrace, Bri., Private way, from	22	6	9	4	02135
Brimmer Street to Public Alley No. 301 at 70 River Street.	5	5	8	1	02108	opposite 68 Murdock Street to southeasterly.	22	6	9	4	02135
Mt. Vernon Street, B.P., Public way, from David G. Mugar Way to near 75 Hancock Street.						Murphy Court, B.P., Private way, from 328 Commercial Street to 351 North Street. Murphy Footway, Bri.	3	1	1	1	02113
16 - 104, 31 - 95 97 - 167, 106 - 168	5 5	3 5	8 8	1 1	02108 02108	Note; see Reverend James J. Murphy Footway.					
<b>Mt. Vernon Street,</b> Bri., Public way, from 75 Academy Hill Road to 98 Foster Street.	22	9	9	4	02135	*Murray Avenue, Rox., Private way, from 95 Blue Hill Avenue to northwesterly.	12	4	7	3	02119

Street	Wd	Prec	Dist	PW	D Zip	Street	Wd	Prec	Dist	PWI	) Zip
<ul> <li>Murray Court, E.B., from 31 Orleans Street to southeasterly.</li> <li>Public way, from 31 Orleans Street to approximately 232 feet southeasterly.</li> <li>Private way, from the end of the public way to southeasterly.</li> </ul>	1	3	1	9	02128	Myrtle Street, B.P., Public way, from 57 Hancock Street to 86 Revere Street. 1 - 45 2 - 92 49 57 - 135, 98 - 136	3 5 3 5	6 3 5 4	1 8 8 8	1 1 1 1	02114 02114 02114 02114
Murray Way, S.B. Note; see Francis J. Murray Way.						<b>Myrtle Street,</b> W.R., Public way, from 655 Centre Street to 28 Pond Street.	19	5	6	2	02130
<b>Murray Hill Road,</b> W.R., Public way, from 98 Florence Street to 4174 Washington Street.	19	13	5	2	02131	Myrtlebank Avenue, Dor., Public way, from 539 Gallivan Boulevard to Hill Top Street between Lenoxdale Avenue and Rockne					
<b>Museum Road,</b> Rox., Public way, from 230 Fenway to 465 Huntington Avenue.	4	9	7	10	02115	Avenue.	16	12	3	7	02124
<b>Museum Square,</b> Rox., at the junction of Forsyth Way, Hemenway Street, Huntington Avenue and Parker Street.	4	9	7	10	02115	Mystic Avenue, Chsn., Public way, from Main Street at Dorrance Street to the Boston and Somerville Boundary Line.	2	7	1	1	02129
Music Hall Place, B.P., Private way, from 15 Winter Street to northeasterly.	3	6	1	1	02108	*Mystic Place, Chsn., Private way, from 36 Cook Street to northwesterly.	2	5	1	1	02129
Myles Standish Road, W.R., Public way, from 222 La Grange Street to St. Theresa Avenue						Mystic Street, B.P., Public way, from 1478 Washington Street to 1514 Washington Street.	8	1	2	1	02118
between Brier Road and John Alden Road.	20	5	6	6	02132	Mystic Street, Chsn., Public way, from 223 Bunker Hill Street to opposite 281 Medford					
Myopia Road, H.P., Public way, from 102 Austin Street to 252 West Street.	18	12	5	8	02136	Street. Odd Even	2	4	1	1	02129 02129
<b>Myrick Street,</b> Bri., Public way, from 53 Coolidge Road to 121 Franklin Street.	22	1	9	4	02134	Mystic River Bridge, Chsn., Chelsea. Note; see Maurice J. Tobin Bridge.	-	5			,




Street	Wd	Prec	Dist	PWI	D Zip	Street	Wd	Prec	Dist	PW	D Zip
N Street, S.B., Public way, from 1764 Columbia Road to near 815 East Second Street.	ſ	7	2	E	00107	Nearen Row, Chsn., Public way, from opposite 85 Ferrin Street to 12 Tremont Street.	2	4	1	1	02129
39 - 75, 40 - 76 80 - 160, 85 - 163 168 - 226, 179 - 225	6 6 7	7 8 1	2 2 2	5 5 5	02127 02127 02127	*Necco Court, S.B., Private way, from 300 A Street to approximately 280 feet northwest of Necco Street.	6	1	2	5	02210
Nahant Avenue, Dor., Public way, from 656 Adams Street to 27 Newhall Street.	16	9	3	7	02122	*Necco Street, S.B., Private way, from 37 Melcher Street to approximately 340 feet				_	
Nancia Street, E.B., Public way, from 127 St. Andrew Road to 174 Bayswater Street.	1	12	1	9	02128	southwest of Necco Court. Needham Road, H.P., Public way, from	6	1	2	5	02210
*Nantasket Avenue, Bri., Private way, from between 27 and 39 Union Street to 198 Washington Street. Odd	22	3	9	4	02135	Wakefield Avenue and 168 Washington Street to Cranmore Road and Garfield Avenue at the Boston and Milton Boundary Line.	18	17	5	8	02136
Even	21	11	9	4	02135	Neillian Crescent, W.R., Public way, from 331 Pond Street to 411 Pond Street.	19	2	6	2	02131
<b>Napier Park</b> , Dor., Public way, from 422 Savin Hill Avenue to approximately 200 feet southeasterly.	13	10	3	3	02125	Nelson Street, Dor., Public way, from 306 Norfolk Street at 2 Corbet Street to opposite 120 Selden Street.	17	10	4	7	02124
Naples Road, Bri., Public way, from 1066 Commonwealth Avenue to the Boston and Brookline Boundary Line.	21	3	9	4	02146	<b>Neponset Avenue,</b> Dor., Public way, from 354 Adams Street at Parkman Street to the Boston and Quincy Boundary Line (within the					
Narragansett Street, Dor., Public way, from 30 Chickatawbut Street to 45 Minot Street. Odd Even	16 16	9 10	3 3	7 7	02122 02122	Neponset River). Note; the portion of Neponset Avenue, from Gallivan Boulevard at Neponset Circle to the Boston and Quincy Boundary Line (within the Neurosci Circle Vietness).					
Nashua Street, B.P., from Charles Street at Leverett Circle to Lomasney Way. Note; this street, is under the care, control and custody of the D.C.R.	3	5	8	1	02114	the Neponset River), is under the care, control and custody of the D.C.R. 1 - 45, 2 - 58 53 - 161, 64 - 172 163 - 263, 174 - 262	16 16 16	2 5 7	3 3 3	7 7 7	02122 02122 02122
Nason Place, Chsn., Private way, from 66 Tremont Street to northeasterly and	2	2	1	1	02120	264 - 500, 265 - 429 457 - 499	16 16	10 12	3 3	7 7 7	02122 02122 02122
southeasterly. Nassau Street, B.P., Public way, from Ash	2		1	1	02129	Neponset Avenue, H.P., from 28 Brush Hill Terrace to opposite 763 Truman Parkway. Public way, from opposite 763 Truman					
Street to opposite 200 Harrison Avenue. <b>National Street,</b> S.B., Public way, from 469 East Fourth Street opposite 124 Dorchester	3	8	2	1	02111	Parkway to approximately 589 feet southeast of 160 Summit Street and 6 Washington Street.					
Street to 26 Thomas Park. *Navarre Place, H.P., Private way, from 83	7	4	2	5	02127	Private way, from the end of the public way to 28 Brush Hill Terrace. 3 - 47, 4 - 42	18	18	5	8	02136
Navarre Street to northwesterly. Navarre Street, H.P., W.R., from opposite 965	18	8	5	8	02136	54 - 128, 55 - 119	18	17	5	8	02136
Canterbury Street at 2 Clare Avenue to Meacham Street. Public way, from opposite 965 Canterbury						Neponset Avenue, W.R., Public way, from Bourne Street opposite 628 Canterbury Street to 410 Hyde Park Avenue.	10	7	E	2	02121
Street at 2 Clare Avenue to approximately 580 feet southwest of 39 Ramsdell Avenue.						Odd Even	18 19	7 12	5 6	2 2	02131 02131
*Private way, from the end of the public way to Meacham. 1 - 82	18	8	5	8	02131	*Neponset Court, W.R., Private way, from 76 Neponset Avenue to northeasterly.	19	12	6	2	02131
83 - 150 Navillus Terrace, Dor., Public way, from 411	18	8	5	8	02136	Neponset Field Lane, H.P., Public way, from Poydras Street between Belnel Road and Tchapitoulas Street to approximately 593 feet	10	5	5	o	02126
Bowdoin Street and 6 Winter Street to approximately 241 feet southeasterly.	15	4	3	3	02122	southeasterly. Neponset Valley Parkway, H.P., from 1724	18	5	5	8	02126
*Nay Street, E.B., Private way, from 477 Meridian Street to approximately 528 feet southeasterly.	1	8	1	9	02128	River Street to Milton Street and after an interval, from 1820 Hyde Park Avenue to the Boston and Milton Boundary Line.					
<b>Nazing Court,</b> Rox., Private way, from opposite 106 Maple Street to northwesterly.	12	7	7	3	02121	Note; this parkway, is under the care, control and custody of the D.C.R. 1 - 301, 54 - 90, 196 - 300	18	20	5	8	02136
Nazing Street, Rox., Public way, from 549 Blue Hill Avenue to 108 Maple Street.	12	7	7	3	02121	2 - 50 94 - 190	18 18	19 19	5 5	8 8	02136 02136
<b>Neal Court,</b> Chsn., Private way, from Short Street to southeasterly.	2	7	1	1	02129	Neptune Circle, E.B., Public way, from 11 Horace Street to 17 Horace Street.	1	11	1	9	02128

Street	Wd	Prec	Dist	PWI	) Zip	Street	Wd	Prec	Dist	PWI	) Zip
<b>Neptune Court,</b> E.B., Public way, from opposite 67 Neptune Road to approximately 100 feet northeasterly.	1	10	1	9	02128	<b>Newcomb Street,</b> B.P., Public way, from Harrison Avenue between East Lenox Street and Thorndike Street to 1904 Washington Street.	8	3	7	1	02118
Neptune Road, E.B., Public way, from 491 Saratoga Street to the M.B.T.A. Railroad at Frankfort Street and from the M.B.T.A. Railroad at Frankfort Street to Logan	1	10	1	0	02120	Newcroft Circle, Dor., Public way, from opposite 296 River Street to opposite 308 River Street.	18	4	4	7	02126
International Airport. Nessle Way, Rox., Private way, from between 375 and 477 Longwood Avenue to near 210	1		1	9	02128	<b>New Cypher Street,</b> S.B., Public way, from D Street between Summer Street and West First Street to the South Boston Haul Road.	6	1	2	5	02127
Riverway. Netherlands Road, Rox., from opposite 334 Riverway and 110 Francis Street to the	4	10	8	10	02215	<b>New England Avenue,</b> Dor., Public way, from 129 Norfolk Street at Woodrow Avenue to 215 Talbot Avenue.	17	5	4	7	02124
Boston and Brookline Boundary Line. <b>Note;</b> this road, is under the care, control and custody of the D.C.R.	4	10	8	10	02146	<b>Newfield Street,</b> W.R., from 14 Addington Road to 911 La Grange Street. Public way, from 14 Addington Road to 9					
Nevada Street, Dor., Public way, from 56 Fairmount Street to 130 Gallivan Boulevard.	17	4	3	7	02124	Furbush Road and after an interval, from a point approximately 260 feet northeast of 911 La Grange Street.					
Nevins Street, Bri., Public way, from 25 Warren Street to approximately 428 feet southwesterly.	21	9	9	4	02135	*Private way, from 10 Furbush Road to a point approximately 260 feet northeast of 911 La Grange Street.	20	17	6	6	02132
<b>New Street,</b> E.B., Public way, from 1 Maverick Street to 20 Sumner Street.	1	4	1	9	02128	*Newhall Place, Dor., Private way, from 64 Nahant Avenue to northwesterly.	16	9	3	7	02122
Newacre Road, H.P., Public way, from 112 Garfield Avenue to 48 Washington Street.	18	17	5	8	02136	Newhall Street, Dor., Public way, from 549 Ashmont Street to 80 Pierce Avenue. Odd	16	9	3	7	02122
<b>New Bedford Street,</b> H.P., from 131 Beacon Street to the Boston and Milton Boundary Line and after an interval, from the Boston and Milton Boundary Line to opposite 975						Even New Haven Street, W.R., Public way, from 70	16	10	3	7	02122
Metropolitan Avenue. Public way, from 131 Beacon Street to approximately 550 feet southeasterly. *Private way, from end of public way to the Boston and Milton Boundary Line and after an interval, from the Boston and Milton						Northdale Road to 215 Stimson Street. <b>New Heath Street</b> , Rox., Public way, from 147 Centre Street to Columbus Avenue between Cedar Street and Heath Street and after an interval, from 166 Terrace Street to Parker Street at General Heath Square.	20	15	6	6	02132
Boundary Line to opposite 975 Metropolitan Avenue.	18	16	5	8	02136	1 - 29, 2 - 28 31 - 65 32 - 66	11 10 10	1 5 7	7 8 6	10 10 10	02130 02130 02130
Newbern Street, W.R., Public way, from 140 Carolina Avenue to 36 Elm Street.	19	4	6	2	02130	<b>Newhill Place,</b> S.B., Public way, from 603 East Third Street to approximately 150 feet	10		0	10	02100
Newburg Street, W.R., Public way, from 172 Belgrade Avenue to 724 West Roxbury Parkway.						southerly. Newkirk Street, Dor., Public way, from 30	6	5	2	5	02127
1 - 49, 2 - 52 60 - 168, 61 - 171	20 20	2 8	5 5	6 6	02131 02131	Neponset Avenue to approximately 64 feet northeast of 21 Manley Street.	16	2	3	7	02122
<b>Newbury Street,</b> B.P., Rox., Public way, from 15 Arlington Street to Charlesgate East and after an interval, from 20 Charlesgate West to opposite 1 Brookline Avenue.	F	C	Q	1	02116	<b>Newland Place,</b> B.P., Private way, from Newland Street between 32 Rutland Street and opposite 104 West Concord Street to Private Alley No. 707 between 80 Rutland Street and 157 West Concord Street.	9	2	7	1	02118
1 - 107, 2 - 106 108 - 198, 109 - 199	5 5	6 7	8 8	1 1	02116		9	2	7	1	02118
200 - 282, 201 - 279	5	8	8	1	02116	<b>Newland Street</b> , B.P., from 1 San Juan Street to 105 West Springfield Street.					
281 - 361, 284 - 370 371 - 649, 374 - 560	5 5	9 10	8 8	1 1/10	02115 02115	Public way, from 1 San Juan Street to 27 Rutland Street and after an interval, from 104					
<b>Newcastle Court,</b> B.P., Private way, from 599 Columbus Avenue to northwesterly.	9	3	7	1	02118	West Concord Street to 105 West Springfield Street. Private way, from 32 Rutland Street to opposite					
<b>Newcastle Road,</b> Bri., Public way, from 221 Faneuil Street to 35 Hobson Street.	22	10	9	4	02135	104 West Concord Street. 1 - 77, 2 - 80	9	1	2	1	02118
<b>Newcastle Street,</b> Dor., Private way, from 52 Hallowell Street to 160 Savannah Avenue.	18	21	5	7	02126	79 - 115, 82 - 116 <b>*Newman Place,</b> Rox., Private way, from 349	9	2	7	1	02118
<b>New Chardon Street,</b> B.P., Public way, from 115 Cambridge Street to the John F. Fitzgerald Expressway Surface Road.	3	6	1	1	02114	Dudley Street to southwesterly.	8	7	7	10	02119

Street	Wd	Prec	Dist	PWI	) Zip	Street	Wd	Prec	Dist	PW	D Zip
Newmarket Square, Rox., Public way, from 1024 Massachusetts Avenue to 225 Southampton Street. Note; there is a branch to Newmarket Square, from a point approximately 800 feet northeast						<ul> <li>Nonantum Road, Bri., from Brooks Street near North Beacon Street to the Boston and Newton Boundary Line.</li> <li>Note; this is a park road, is under the care, control and custody of the D.C.R.</li> </ul>	22	7	9	4	02135
of 1024 Massachusetts Avenue and from a point approximately 416 feet southwest of 225 Southampton Street to Theodore A. Glynn Way.	8	6	7	1	02118	<b>Nonantum Street,</b> Bri., Public way, from 2 Tremont Street and 618 Washington Street to the Boston and Newton Boundary Line.	22	4	9	4	02135
<b>New Park Avenue,</b> W.R., Public way, from 163 Beech Street to 674 West Roxbury Parkway.	20	8	5	6	02131	<b>Nonquit Street,</b> Dor., Public way, from 713 Dudley Street to approximately 369 feet southwesterly.	13	5	7	3	02125
<b>Newport Street,</b> Dor., Public way, from 53 Crescent Avenue to opposite 47 Harbor View Street.	13	7	3	3	02125	<b>Norcross Place</b> , S.B., Public way, from 616 East Eighth Street to approximately 125 feet northerly.	7	2	2	5	02127
New Rutherford Avenue, Chsn., Public way, from North Washington Street near City Square to Rutherford Avenue near West						Norfolk Avenue, Dor., Rox., Public way, from 98 East Cottage Street to opposite 121 Hampden Street. 1 - 73, 2 - 76	8	3	7	3	02119
School Street. <b>Newsome Park</b> , W.R., Public way, from 35 Eliot Street to approximately 260 feet	2	1/6	1	1	02129	77 - 123 80 - 278, 127 - 279 280 - 284, 281 - 283	8 8 8	3 5 6 6	7 7 7 7	3 3 3	02119 02119 02119 02125
northeasterly. <b>Newton Street,</b> Bri., Public way, from 47 Brooks Street to approximately 730 feet	19	8	6	2	02130	285 - 351 286 - 352 *Norfolk Court, Dor., Private way, from 573	7 7	10 9	7 2	3 3	02125 02125
southwest of 14 Charlesview Street.	22	11	9	4	02135	Norfolk Street to northwesterly.	18	2	4	7	02126
New Whitney Street, Rox., Private way, from Mission Park Drive to Mission Park Drive.	10	4	8	10	02115	Norfolk Street, Dor., Public way, from 1410 Blue Hill Avenue to 605 Washington Street. 1 - 137	17	5	4	7	02124
Nightingale Street, Dor., Public way, from near 23 Bernard Street to 26 Talbot Avenue. 1 - 71	14	2	4	3	02124	2 - 144 139 - 317, 146 - 250 260 - 320	17 17 17	8 7 10	4 4 4	7 7 7	02124 02124 02124
2 - 110, 73 - 111 Nikisch Avenue, W.R., Public way, from 277	14	7	4	3	02124	337 - 393 342 - 472, 401 - 481 480 - 612, 529 - 601	14 14 18	13 5 2	4 4 4	7 7 7	02124 02124 02126
Beech Street to the West Roxbury Parkway between Liszt Street and Roslindale Avenue.	20	9	6	6	02131	487 - 523 620 - 628	14 18	14 3	4 5	, 7 7	02126 02126 02126
<b>Niles Street,</b> Bri., Public way, from 143 Parsons Street to approximately 260 feet northeasterly.	22	12	9	4	02135	<b>Norfolk Street,</b> Rox., Public way, from opposite 25 Highland Street to 19 Lambert Avenue.	9	5	7	3	02119
Nims Square, B.P., at the junction of Cambridge Street and South Russell Street.	3	5	8	1	02114	*Norfolk Terrace, Rox., Private way, from 207 Norfolk Street to approximately 200 feet		_		_	
Ninth Street, Chsn., from Fourth Avenue to approximately 627 feet southeast of First Avenue. Public way, from Fourth Avenue to First						northwesterly at the M.B.T.A. Railroad. Normandy Street, Dor., from 26 Columbia Road to 35 Washington Street and after an	17	7	4	7	02124
Avenue. Private way, from First Avenue to approximately 627 feet southeasterly.	2	2	1	1	02129	interval, from opposite 41 Geneva Avenue to 45 Lawrence Avenue. 1 - 187, 2 - 184	14 14	1 3	4	3 3	02121
Nira Avenue, Rox., from 63 Day Street to Grotto Glen Road. Public way, from 63 Day Street to						190 - 280, 191 - 279 Norris Road, H.P., Public way, from 921 Metropolitan Avenue to approximately 391					02121
approximately 476 feet northwesterly. *Private way, from the end of the public way to Grotto Glen Road.	10	8	8	2	02130	feet southwesterly. <b>North Avenue,</b> Dor., Public way, from 32 Brook Ave to 527 Dudley Street.	18 8	16 5	5 7	8	02136 02119
Nixon Street, Dor., Public way, from opposite 185 Centre Street to 36 Mather Street. Odd	17	6	4	7	02124	North Square, B.P., at the junction of Garden Court, Moon Street, North Street, Prince Street and Sun Court Street.					
Even <b>*Noah Street,</b> H.P., Private way, from	16	3	3	7	02124	1 - 3, 2 - 26 3A - 37	3 3	1 3	1 1	1 1	02113 02113
opposite 86 Roanoke Road to 83 Wood Avenue.	18	6	5	8	02126						
*Noble Court, E.B., Private way, from 369 Sumner Street to southwesterly.	1	1	1	9	02128						

Street	Wd	Prec	Dist	PWI	D Zip	Street	Wd	Prec	Dist	PWI	D Zip
North Street, B.P., Public way, from 350 Commercial Street to Congress Street and Union Street at Dock Square. 1 - 27, 2 - 56 31 - 173 60 - 174 175 - 369, 200 - 382 176 - 192	3 3 3 3 3 3	6 1 3 1 3	1 1 1 1 1	1 1 1 1 1	02109 02109 02109 02113 02113	Northern Avenue, B.P., S.B., from 408 Atlantic Avenue to Pier 4 Boulevard and after an interval, from D Street to Tide Street. Public way, from 408 Atlantic Avenue to Pier 4 Boulevard and after an interval, from D Street to approximately 875 feet southeasterly. Private way, from a point approximately 875 feet southeast of D Street to Tide Street.					
*Northam Park, Dor., Private way, from 1831 Dorchester Avenue to approximately 60 feet northwesterly.	16	3	3	7	02124	<b>Note;</b> the portion of Northern Avenue, from D Street to approximately 875 feet southeasterly, is under the care, control and custody of the M.P.A.	2	ć	1	E	02210
<b>Northampton Street,</b> B.P., Rox., Public way, from near 817 Albany Street to approximately 275 feet northwest of 599 Columbus Avenue.						1 - 17, 2 - 16 24 - 370, 25 - 371 <b>North Grove Street,</b> B.P., Public way, from	3 6	6 1	1 2	5 5	02210 02210
1 - 27 2 - 28 29 - 125	8 8 8	2 3 2	2 7 2	10 10 10	02119 02119 02118	<ul> <li>275 Cambridge Street to Fruit Street.</li> <li>*North Hanover Court, B.P., Private way,</li> </ul>	3	5	8	1	02114
30 - 124 130 - 400, 133 - 399	8 9	3 3	7 7	10 10	02118 02118	from 226 Hanover Street to northwesterly. North Harvard Street, Bri., Public way, from	3	3	1	1	02113
<b>North Anderson Street,</b> B.P., Public way, from 275 Cambridge Street to Parkman Street.	3	5	8	1	02114	219 Cambridge Street to the Boston and Cambridge Boundary Line within the Charles River.					
North Beacon Street, Bri., Public way, from 489 Cambridge Street to the Charles River. Note; the portion of North Beacon Street,						1 - 205, 2 - 372 209 - 225 231 - 371	22 22 22	1 2 1	9 9 9	4 4 4	02134 02134 02134
from the Massachusetts Turnpike to the Charles River, is under the care, control and custody of the D.C.R.						North Hudson Street, B.P., Public way, from 59 Hull Street to 54 Snow Hill Street.	3	2	1	1	02113
1 - 31 2 - 116 37 - 215	22 21 22 22	2 6 5 6	9 9 9 9	4 4 4 4	02134 02134 02134 02135	North Margin Street, B.P., Public way, from La Fayette Avenue and from near 175 Endicott Street to 19 Stillman Street.	3	4	1	1	02113
120 - 212 218 - 290, 219 - 431 296 - 460	22 22 22	0 12 11	9 9 9	4 4 4	02135 02135 02135	North Margin Street Court, B.P., Private way, from 95 North Margin Street to northeasterly.	3	4	1	1	02113
North Bennet Court, B.P., Private way, from 34 North Bennet Street to southwesterly.	3	3	1	1	02113	North Mead Street, Chsn., Public way, from 325 Bunker Hill Street to 426 Medford Street. Odd	2	5	1	1	02129
<ul> <li>North Bennet Place, B.P., Private way, from 8 North Bennet Street to southwesterly.</li> <li>North Bennet Street, B.P., Public way, from</li> </ul>	3	3	1	1	02113	Even North Mead Street Court, Chsn., Private	2 2	7	1	1	02129
332 Hanover Street to 167 Salem Street. 1 - 27, 2 - 48 31 - 39	3 3	3 2	1 1	1 1	02113 02113	way, from 6 North Mead Street to northwesterly. North Munroe Terrace, Dor., Public way,	2	7	1	1	02129
Northbourne Road, W.R., Public way, from 39 Bourne Street to 300 Hyde Park Avenue.	10	10			00100	from 161 Neponset Avenue to 104 Train Street. Odd	16	5	3	7	02122
1 - 67, 22 - 78 2 - 20 <b>North Charlame Court,</b> Rox., Public way,	19 19	12 7	6 6	2 2	02130 02130	Even North Point Drive, Dor., Private way, from	16	3 7	3	, 7	02122
from Charlame Street to approximately 120 feet northerly.	12	5	7	10	02119	Harbor Point Boulevard to South Point Drive. North Washington Street, B.P., Chsn., Public	13	3	3	3	02125
<b>North Charlame Terrace,</b> Rox., Public way, from Charlame Street to approximately 120 feet northerly.	12	5	7	10	02119	way, from New Chardon Street to New Rutherford Avenue near City Square. 1 - 181, 2 - 146 150 - 180	3 3	4 5	1 8	1 1	02114 02114
<b>North Crescent Circuit,</b> Bri., Public way, from 26 Breck Avenue to approximately 340 feet southeast of Regal Street.						201 - 221 Northwood Street, E.B., Public way, from 94	3	2	1	1	02114
Odd Even	22 22	4 7	9 9	4 4	02135 02135	Gladstone Street to 196 Leyden Street. Norton Street, Dor., Public way, from 56	1	13	1	9	02128
Northdale Road, W.R., Public way, from 2423 Centre Street to 75 Gould Street. 1 - 135, 84 - 130 2 - 80	20 20	16 15	6 6	6 6	02132 02132	Richfield Street to 34 Speedwell Street. 1 - 67, 2 - 68 69 - 89, 70 - 90 92 - 120, 99 - 119	15 15 15	2 2 7	4 4 3	3 3 3	02125 02122 02122
<b>Northdale Terrace,</b> W.R., Public way, from 80 Northdale Road to approximately 170 feet southwesterly.	20	16	6	6	02132						


Street	Wd	Prec	Dist	PW	D Zip	Street	Wd	Prec	Dist	PWI	) Zip
Norton Street, H.P., Public way, from 99 Readville Street to 1756 River Street. 1 - 21, 2 - 26	18	20	5	8	02136	<b>Nott Street,</b> H.P., Private way, from opposite 87 Fairmount Avenue to northeasterly.	18	13	5	8	02136
23 - 47, 28 - 46	18	20 19	5 5	8 8	02136	<b>Nottingham Path</b> , Bri., Public way, from 7 Learnington Road to 57 Nottinghill Road.					
<b>Norway Park</b> , H.P., Public way, from 69 Summit Street to 70 Warren Avenue.	18	16	5	8	02136	Easterly side. Westerly side.	21 21	11 13	9 9	4 4	02135 02135
<b>Norway Street,</b> Rox., Public way, from near and opposite 36 Edgerly Road to 38 Hemenway Street.	4	6	8	10	02115	Nottingham Street, Dor., Public way, from 68 Bowdoin Avenue near Rosseter Street to opposite 37 Bullard Street.	14	4	4	3	02121
<b>Norwell Street,</b> Dor., Public way, from opposite 215 Talbot Avenue to 219 Washington Street.		2		2	02121	<b>Nottinghill Road</b> , Bri., Public way, from the junction of opposite 52 Blenford Road, 120 Colborne Road and 17 Melton Road to the					
1 - 153, 2 - 154 167 - 227, 168 - 224	14 17	2	4 4	3 3	02121 02124	junction of opposite 52 Blenford Road, 120 Colborne Road and 17 Melton Road.					
233 - 275. 236 - 274	17	3	4	7	02124	1 - 59	21	13	9	4	02135
289 - 309, 294 - 310	17	5	4	7	02124	63 - 145, 2 - 104	21	11	9	4	02135
<b>Norwood Street</b> , Dor., from Conley Street to 1022 William T. Morrissey Boulevard.						*Noyes Place, B.P., Private way, from 130 Salem Street to northwesterly.	3	4	1	1	02113
Public way, from Conley Street to opposite 64 Tolman Street. Private way, from opposite 64 Tolman Street to	16	10	2	7	02122	<b>Nubian Square,</b> Rox., at the junction of Dudley Street, Guild Row and Washington Street.	9/12	1/5	7	10	02119
1022 William T. Morrissey Boulevard.	16	10	3	7	02122		<i>)</i> , <b>1</b>	1,0		10	02117
Notre Dame Street, Rox., Public way, from 15 Bragdon Street to 30 Dimock Street.	11	4	6	10	02119						



Street	Wd	Prec	Dist	PW	D Zip	Street	Wd	Prec	Dist	PW	D Zip
<b>O Street,</b> S.B., Public way, from 1794 Columbia Road to between 861 and 881 East First Street.						<b>Oak Street,</b> H.P., Public way, from 1280 Hyde Park Avenue to near 74 Maple Street.	18	18	5	8	02136
1 - 73, 2 - 74 75 - 167 76 - 168 169 - 175, 170 - 176	6 6 7	7 8 9 1	2 2 2 2	5 5 5 5	02127 02127 02127 02127	Oak Street West, B.P., Public way, from Tremont Street at Shawmut Avenue to opposite 860 Washington Street. Oakcrest Road, H.P., Public way, from 60	3	8	2	1	02116
<b>*O Street Place,</b> S.B., Private way, from 151 O Street to westerly.	6	8	2	5	02127	Ralston Road at 126 Taunton Avenue to near 797 River Street at 4 Tileston Street.	18	5	7	8	02126
<b>*O'Brien Court,</b> Chsn., Private way, from Medford Street between Corey Street and Decatur Street to southwesterly.	2	2	1	1	02129	<b>Oakdale Street,</b> W.R., Public way, from 282 Lamartine Street to approximately 587 feet southwest of Lawndale Terrace.	19	6	6	2	02130
O'Callaghan Way, S.B. Note; see Monsignor Dennis F. O'Callaghan	_	-		-	0212)	<b>*Oakdale Terrace,</b> W.R., Private way, from 19 Oakdale Street to northwesterly.	19	6	6	2	02130
Way. O'Connell Road, Dor., Public way, from 15 Valley Road to 992 Washington Street.	17	4	3	7	02124	<b>*Oak Hill Avenue,</b> Dor., Private way, from 197 West Selden Street to approximately 111 feet northwesterly.	18	2	4	7	02126
O'Connell Way, B.P. Note; see William Cardinal O'Connell Way.	17		5	,	02121	<b>Oakhurst Street,</b> Dor., Public way, from 18 Boyden Street to opposite 6 Lyford Street.	14	10	4	7	02124
O'Connor Way, S.B. Note; see Major Michael J. O'Connor Way.						*Oakland Court, Dor., Private way, from 926 Cummins Highway to northwesterly.	18	21	5	8	02126
O'Donnell Square, Dor. Note; see Monsignor John J. O'Donnell						*Oakland Park, Rox., Private way, from 16 Oakland Street to southwesterly.	11	2	7	10	02119
Square. O'Donnell Terrace, Dor., Public way, from						*Oakland Place, Bri., Private way, from 47 Oakland Street to northeasterly.	22	10	9	4	02135
opposite 321 Centre Street to approximately 230 feet northwesterly. O'Higgins Circle, Bri.	16	4	3	7	02122	<b>Oakland Street,</b> Bri., Public way, from opposite 251 Faneuil Street to 445 Washington Street.	22	10	9	4	02135
<ul><li>Note; see Bernardo O'Higgins Circle.</li><li>*O'Leary Way, W.R., Private way, from</li></ul>						<b>Oakland Street,</b> Rox., Public way, from opposite 91 Thornton Street to 2691					
Morton Street between Arborway and Forest Hills Street to northeasterly.	11	8	6	2	02130	Washington Street. Odd Even	9 11	5 2	7 7	10 10	02119 02119
<b>*O'Meara Court,</b> Chsn., Private way, from 162 Medford Street to O'Reilly Way between Monument Street and Tufts Street.						<b>Oakley Street,</b> Dor., Public way, from 69 Bowdoin Street to 359 Geneva Avenue.	15	5	4	3	02124
Odd Even	2 2	2 4	1 1	1 1	02129 02129	Oakman Street, Dor., Public way, from near and opposite 21 Taylor Street to 41 Walnut	16	10	2	-	00100
<b>O'Neil Place,</b> Bri., Private way, from 44 Winship Street to southeasterly.	22	3	9	4	02135	Street. Oakmere Street, W.R., from 84 Northdale	16	10	3	7	02122
O'Neill Street, S.B. Note; see James O'Neill Street.						Road to 320 Spring Street at 1436 Veterans of Foreign Wars Parkway. Public way, from 320 Spring Street at 1436					
<b>*O'Reilly Way</b> , Chsn., Private way, from 17 Polk Street to 10 Tufts Street. <b>Note</b> ; there is a branch to O'Reilly Way, from						Veterans of Foreign Wars Parkway to opposite 95 Eastwood Circuit. *Private way, from 95 Eastwood Circuit to 84					
O'reilly Way Courts to 153 Bunker Hill Street. 1 - 47, 2 - 48	2	2	1	1	02129	Northdale Road. Oakridge Street, Dor., Public way, from 81	20	16	6	6	02132
<b>*Oak Place,</b> H.P., Private way, from 57	2 2	4	1	1	02129	Gallivan Boulevard to 1130 Morton Street. <b>Oakton Avenue,</b> Dor., Public way, from 676	17	12	3	7	02126
Business Street to northwesterly.	18	19	5	8	02136	Adams Street to opposite 29 Plain Street. *Oakview Avenue, Rox., Private way, from	16	9	3	7	02122
*Oak Road, W.R., Private way, from near and opposite 50 Birch Road to 145 Cottage Road.	20	15	6	6	02132	127 Marcella Street to northeasterly.	11	1	7	10	02119
<b>Oak Square,</b> Bri., at the junction of Bigelow Street, Faneuil Street and Washington Street.	22 4	4/7/13	9	4	02135	<b>Oakview Terrace</b> , W.R., Public way, from 424 Centre Street to approximately 488 feet southeast of 11 Belmore Terrace.	19	1	6	2	02130
<b>Oak Square Avenue,</b> Bri., Public way, from 324 Faneuil Street to 555 Washington Street.	22	7	9	4	02135	<b>Oakville Avenue,</b> Rox., Private way, from 61 St. James Street to northeasterly.	12	1	7	10	02119
<b>Oak Street,</b> B.P., Public way, from Tyler Street to 860 Washington Street.	3	8	2	1	02111	<b>Oakwood Street,</b> Dor., Public way, from 60 Norfolk Street to 43 Torrey Street.	17	8	4	7	02124
<b>Oak Street,</b> Chsn., Public way, from 383 Main Street to opposite 107 Russell Street.	2	6	1	1	02129	<b>*Oakwood Street,</b> H.P., Private way, from 15 Pinewood Street to 140 Wood Avenue.	18	6	5	8	02126

Street	Wd	Prec	Dist	PWI	D Zip	Street	Wd	Prec	Dist	PWI	D Zip
<b>Ocean Street,</b> Dor., Public way, from opposite 121 Ashmont Street to 55 Welles Avenue.	17	9	4	7	02124	*Olive Street, Bri., Private way, from 23 Brock Street to approximately 263 feet northeasterly.	22	10	9	4	02135
<b>Ocean View Drive,</b> Dor., Private way, from Harbor Point Boulevard to South Point Drive.	13	3	3	5	02125	Oliver Street, B.P., Public way, from Milk	22	10	,	-	02155
<b>Ogden Street,</b> Dor., Public way, from 16 Fairmount Street and opposite 882 Washington Street to approximately 18 feet southeast of 179 Wilmington Avenue.	17	4	3	7	02124	Street between Batterymarch Street and Pearl Street at Liberty Square to 55 Purchase Street. 1 - 49 2 - 10 12 - 131	3 3 3	6 6 6	1 1 1	1 1 1	02110 02109 02110
<b>Old Road,</b> Dor., Public way, from 4 Glenway Street to near 21 Columbia Road at Michigan Avenue.	14	3	4	3	02121	<b>Olmstead Street,</b> W.R., Public way, from 14 Forest Hills Street to 44 Peter Parley Road.	11	5	7	2	02130
<b>Old Atlantic Avenue,</b> B.P., Public way, from Milk Street to 237 State Street. <b>Note;</b> this is a remaining portion of Atlantic Avenue, at its original location, before Atlantic Avenue was relocated, in "1971".	3	6	1	1	02109	Olney Street, Dor., Public way, from 200 Bowdoin Street to 42 Rosseter Street. 1 - 63, 2 - 100 67 - 109 111 - 133, 112 - 128	15 14 14	2 1 4	1 4 4	3 3 3	02121 02121 02121
<b>Old Colony Avenue</b> , Dor., S.B., Public way, from opposite 285 Dorchester Avenue to Mt.						<b>Onslow Terrace,</b> S.B., Private way, from 705 East Fifth Street to southerly.	6	8	2	5	02127
Vernon Street under Columbia Road. <b>Note;</b> the portion of Old Colony Avenue, from a point approximately 175 feet north of						<b>Opera Place,</b> Rox., Public way, from 337 Huntington Avenue to 122 St. Stephen Street.	4	8	7	10	02115
Preble Street to Mt. Vernon Street under Columbia Road, is under the care, control and custody of the D.C.R.						<ul> <li>Ophir Street, W.R., Public way, from 98 Brookside Avenue to 3283 Washington Street.</li> <li>Orange Street, W.R., Public way, from 59</li> </ul>	11	6	6	6	02130
1 - 267, 96 - 240 2 - 48 54 - 90 242 - 290, 279 - 289 291 - 515	7 6 6 7 7	5 1 2 6 7	2 2 2 2 2 2	5 5 5 5 5	02127 02127 02127 02127 02127 02127	Walworth Street to 778 West Roxbury Parkway. 1 - 39, 2 - 40 72 - 196, 75 - 191	20 20	2 9	5 5	6 6	02131 02131
<b>Old Colony Terrace,</b> Dor., Public way, from 279 Savin Hill Avenue to near 285 William T. Morrissey Boulevard.	7	4	2	3	02127	*Orchard Avenue, W.R., Private way, from between 1 Lennoco Road and 75 Orchardhill Road to approximately 178 feet southeasterly.	11	8	6	2	02130
<b>Oldfields Road,</b> Dor., Public way, from 180 Columbia Road to Normandy Street between Geneva Avenue and Stanwood Street.	14	1	4	3	02121	<b>Orchard Road,</b> Bri., Public way, from 121 Corey Road to the Boston and Brookline Boundary Line.	21	12	9	4	02146
<b>Old Harbor Street,</b> S.B., Public way, from 1306 Columbia Road to 142 Dorchester Street.	7	4	2	5	02127	<ul> <li>*Orchard Street, H.P., Private way, from 49 Taunton Avenue to near 15 Trelawney Street.</li> <li>Orchard Street, W.R., Public way, from 891</li> </ul>	18	6	5	8	02126
Old Ironsides Way, Chsn., Public way, from opposite 110 Medford Street to opposite 170 Medford Street.	2	-	1		02127	Centre Street to 122 Pond Street. Odd Even	19 19	8 9	6 6	2 2	02130 02130
Old Landing Way, Chsn., Public way, from opposite 74 Medford Street to 87 Medford	2	2	1	1	02129	*Orchardale Street, Dor., Private way, from 58 Westville Street to northwesterly.	15	5	4	3	02124
Street. Old Morton Street, Dor., Public way, from 1193 Morton Street to 31 River Street.	2 17	2	1	1 7	02129 02126	<b>Orchardfield Street,</b> Dor., Public way, from 1386 Dorchester Avenue to 117 Freeport Street.	15	6	3	3	02122
Old Sleeper Street, S.B., Public way, from Northern Avenue to below Seaport Boulevard.	17	14	5	/	02120	<b>Orchardhill Road,</b> W.R., Public way, from Arborway at Morton Street to 1 Lennoco Road.	11	8	6	2	02130
<b>Note;</b> this is a remaining portion of Sleeper Street, at its original location, before Sleeper Street was relocated in "2012".	6	1	2	5	02210	<b>Orchard Park Street,</b> Rox., Public way, from 25 Ambrose Street to 140 Eustis Street.	8	3	7	10	02119
<b>Old Trail Road,</b> W.R., from Playstead Road to the Seaver Street entrance to Franklin Park. <b>Note;</b> this is a park road, within Franklin						<b>Ordway Place,</b> B.P., Private way, from Province Court to 347 Washington Street.	3	6	1	1	02108
Park, this road, is under the care, control and custody of the City of Boston Parks and Recreation Department.	12	7	7	2	02125	<b>Organ Park Street,</b> W.R., Public way, from 12 Catherine Street to approximately 95 feet southeast of 67 Meyer Street.	19	12	6	10	02131
<b>Oleander Street,</b> Dor., Public way, from 77 Alexander Street to 72 Magnolia Street.	13	4	7	3	02125	<b>Orient Avenue</b> , E.B., Public way, from Faywood Avenue near 255 Orient Avenue to 10 Walley Street.					
<b>Oliva Road,</b> Bri., Public way, from 28 Brooks Street to 18 Ranelegh Road.	22	11	9	4	02135	Odd Even	1 1	14 13	1 1	9 9	02128 02128

Street	Wd	Prec	Dist	PW	D Zip	Street	Wd	Prec	Dist	PW	D Zip
*Oriole Drive, W.R., Private way, from Falcon Lane to approximately 115 feet easterly.	14	9	4	7	02124	<b>*Osgood Court,</b> Rox., Private way, from 2641 Washington Street to northwesterly.	9	5	7	10	02119
Oriole Street, W.R., Public way, from opposite 19 Emmonsdale Road to 267 Park Street.		ŕ		/		*Osprey Way, W.R., Private way, from Kingbird Road to approximately 146 feet southeast of Sandpiper Lane.	14	9	4	7	02124
1 - 29 2 - 78, 37 - 77	20 20	11 14	6 6	6 6	02132 02132	<b>Oswald Street,</b> Rox., from 91 Calumet Street to 152 Parker Hill Avenue.					
<b>Orkney Road,</b> Bri., Public way, from 42 Strathmore Road to 7 Sutherland Road.	21	14	9	4	02146	Public way, from 91 Calumet Street to 99 Hillside Street. Private way, from 108 Hillside Street to 152					
<b>Orlando Street,</b> Dor., from 114 Almont Street to southwest of Newcastle Street. Public way, from 114 Almont Street to						Parker Hill Avenue. 1 - 13, 2 - 14 17 - Up, 18 - Up.	10 10	3 5	8 8	10 10	02120 02120
approximately 617 feet southwesterly and after an interval, from a point approximately 491 feet northeast of 49 Messinger Street to approximately 130 feet southwest of 54						*Otis Place, B.P., Private way, from 49 Brimmer Street to opposite 165 Mt. Vernon Street.	5	5	8	1	02108
Messinger Street. Private way, from a point approximately 617 feet southwest of 114 Almont Street to a point						<b>*Otis Place,</b> W.R., Private way, from 15 Rosecliff Street to southwesterly.	18	10	5	6	02131
approximately 491 feet northeast of 49 Messinger Street and after an interval, from a point approximately 130 feet southwest of 54 Messinger Street to southwest of Newcastle						<b>Otis Street,</b> B.P., Public way, from 64 Summer Street to 20 Winthrop Square at Winthrop Lane opposite 220 Devonshire Street.	3	6	1	1	02110
Street. 1 - 119, 2 - 120 121 - 163, 130 - 170	18 18	3 21	5 5	7 7	02126 02126	<b>Otisfield Street,</b> Rox., Public way, from opposite 360 Blue Hill Avenue to 29 Gaston Street.			_	10	
<b>Orleans Street,</b> E.B., Public way, from 68 Marginal Street to Porter Street between						Odd Even	12 12	2 6	7 7	10 10	02121 02121
Bremen Street and Frankfort Street. 1 - 75, 2 - 184 81 - 183	1 1	3 2	1 1	9 9	02128 02128	<b>Outlook Road,</b> Dor., Public way, from 1 Duke Street and 52 Ormond Street to opposite 48 Hillsboro Road.	14	14	4	7	02126
<b>Ormond Street,</b> Dor., Public way, from 25 Wellington Hill Street to 115 Wellington Hill Street.						<b>Overland Street</b> , B.P., Public way, from 99 Brookline Avenue to Maitland Street at David Ortiz Drive.	21	1	8	1	02215
1 - 165, 50 - 132 2 - 38	14 14	14 8	4 4	7 7	02126 02126	*Overlook Road, W.R., Private way, from 180 Cottage Road to 47 Stimson Street.	20	15	6	6	02132
*Orne Street, Dor., Private way, from 596 Adams Street to 10 Auriga Street.	16	7	3	7	02122	<b>Owen Street,</b> Dor., Public way, from 969 Morton Street to opposite 29 Tiverton Road.	18	1	4	7	02126
<b>Ortiz Drive,</b> B.P. <b>Note;</b> see David Ortiz Drive.						<b>Owencroft Road,</b> Dor., Public way, from 11 Croftland Avenue to 252 Gallivan Boulevard.	17	4	3	7	02124
*Orton-Marotta Way, S.B., Private way, from opposite 30 B Street to 174 D Street.						<b>Oxford Place</b> , B.P., Private way, from 28 Harrison Avanua to opposite 24 Oxford					
6 - 55, 66 - 90 114 - 139, 162 - 187	6 6	1 2	2 2	5 5	02127 02127	Harrison Avenue to opposite 24 Oxford Street.	3	8	2	1	02111
<b>Oscar Street,</b> Rox., Public way, from 738 Parker Street to Terrace Street between						<b>Oxford Street,</b> B.P., Public way, from 58 Beach Street to 73 Essex Street.	3	8	2	1	02111
Alleghany Street and Gore Street.	10	5	8	10	02120	<b>Oyster Bay Road,</b> Dor., Private way, from Ocean View Drive to Ocean View Drive.	13	3	3	3	02125
<b>Osceola Street,</b> H.P., Public way, from 746 River Street to approximately 80 feet southeast of 137 Belnel Road at the Neponset River Reservation.	18	5	5	8	02126						



Street	Wd	Prec	Dist	PWI	) Zip	Street	Wd	Prec	Dist	PWD	) Zip
<b>P Street,</b> S.B., Public way, from near 1836 Columbia Road to near 891 East First Street.						<b>Park Drive,</b> B.P., Public way, from opposite 1209 Boylston Street to between 100 and 120					
1 - 69 2 - 142, 73 - 157	6 6	7 9	$\frac{2}{2}$	5 5	02127 02127	Mountfort Street. Note; the portion of Park Drive, from 879					
<b>Pacific Street</b> , S.B., Public way, from 491 East Fourth Street to 14 Thomas Park.						Beacon Street to opposite 1209 Boylston Street, is under the care, control and custody of the D.C.R.					
Odd Even	7 7	4 3	2 2	5 5	02127 02127	1 - 51 161 - 169, 440 - 522	5 21	2	8 8	1 1	02215 02215
<b>Packard Avenue,</b> Dor., Public way, from near and opposite 81 Pleasant Hill Avenue to 70 St. Gregory Street.	17	4	3	7	02124	497 - 519 *Park Front Road, W.R., Private way, from Peak Hill Road at 392 West Roxbury Parkway	21	2	8	1	02215
Page Street, Dor., Public way, from 105 Glenway Street to 80 McLellan Street.	14	6	4	3	02121	to Weld Street at 368 West Roxbury Parkway. Park Lane, S.B., from D Street to Harborview	20	6	6	6	02132
*Page Terrace, Dor., Private way, from between 2 and 18 Page Street to approximately 180 feet southeasterly.	14	6	4	3	02121	Lane. <b>Note;</b> this lane, is under the care, control and custody of the M.P.A.	6	1	2	5	02210
<b>Page's Court,</b> S.B., Private way, from 255 Athens Street to southwesterly.	6	3	2	5	02127	<b>Park Lane</b> , W.R., Public way, from Park Lane Footway to 489 Walnut Avenue.	11	5	7	2	02130
Paine Street, W.R., Public way, from near 688 Canterbury Street to 347 Walk Hill Street.	18	7	5	2	02131	<b>Park Lane Drive,</b> W.R., Private way, from 502 Baker Street to southwesterly.	20	17	6	2	02132
<b>Paisley Park</b> , Dor., Public way, from near 27 Bourneside Street to 17 Upland Avenue.	16	1	3	7	02124	Park Lane Footway, W.R., Public way, from 18 Park Lane to 28 Olmstead Street.	11	5	7	2	02130
Palace Road, Rox., Public way, from 280 Fenway to 177 Longwood Avenue.	4	10	8	10	02115	*Park Place, W.R., Private way, from 8 Myrtle Street to southwesterly.	19	5	6	6	02130
*Palermo Street, E.B., Private way, from Austin Avenue at the rear of 1181 Bennington						Park Plaice, B.P., Public way, from Eliot Street to 201 Stuart Street.	5	1	2	1	02116
Street to 2 Lawn Avenue. *Palfrey Street, W.R., Private way, from 165	1	12	1	9	02128	Park Plaza, B.P., Public way, from 50 Arlington Street to 1 Charles Street South	5	1	2	1	02116
Brown Avenue to 6 Rowe Street.	19	10	5	2	02131	Street.	3	1	2	1	02116
Palmer Street, Rox., Public way, from 1127Harrison Avenue to opposite 2235Washington Street at 2 Warren Street.	8	4	7	10	02119	Park Street, B.P., Public way, from near 22 Beacon Street to 119 Tremont Street. 1 - 11, 2 - 8 The Boston Common.	3 5	6	1 8	1 1	02108 02111
*Pama Gardens, Bri., Private way, from 224 Foster Street to approximately 225 feet southeasterly.	22	9	9	4	02135	Park Street, Chsn., Public way, from 10 City Square to 12 Common Street.	2	5	o 1	1	02111
Pappas Way, S.B., from 426 East First Street	22	7	7	4	02133	Park Street, Dor., Public way, from 255					
to 655 Summer Street. <b>Note;</b> this way, is under the care, control and custody of the M.P.A.	6	4	2	5	02127	Freeport Street to approximately 55 feet southwest of 33 Norwell Street at the M.B.T.A. Railroad.					
Paragon Road, W.R., Public way, from 18						1 - 101, 2 - 96 98 - 198, 103 - 199	16 16	2 1	3 3	7 7	02122 02122
Glenhaven Road to 39 Northdale Road.	20	16	6	6	02132	200 - 258, 201 - 265 293 - 297	16 17	1 2	3 3	7 7	02124 02124
*Paris Place, E.B., Private way, from 137 Paris Street to southeasterly	1	4	1	9	02128	272 - 428, 331 - 411 413 - 615	17 17	3 1	3 3	7 7	02124 02124
Paris Street, E.B., Public way, from 187 Bennington Street near 150 Putnam Street to						494 - 616 Park Street, H.P., Public way, from 117	17	3	3	, 7	02124
George R. Visconti Road and after an interval, from near 97 Porter Street to 176 Sumner Street.						Arlington Street to 41 Westminster Street. <b>Park Street,</b> W.R., Public way, from 60	18	14	5	8	02136
1 - 39, 2 - 40	1	3	1	9	02128	Montview Street to 70 Robin Street.	20	10	c	6	02122
41 - 153, 42 - 150 161 - 337, 166 - 322	1 1	4 5	1 1	9 9	02128 02128	1 - 125, 2 - 120 133 - 259, 140 - 334	20 20	12 11	6 6	6 6	02132 02132
Parish Street, Dor., Public way, from Winter						267 - 329 340 - 396, 349 - 397	20 20	14 10	6 6	6 6	02132 02132
Street between Adams Street, East Street and Church Street to approximately 208 feet southeasterly.	15	4	3	3	02122	<b>Park Street Place</b> , B.P., Private way, from 8 Park Street to northeasterly.	3	6	1	1	02108
						Park Terrace, W.R., Public way, from 230 Park Street to approximately 195 feet			_	-	
						northeasterly. Parker Street, Chsn., Public way, from 103	20	11	6	6	02132
						Cambridge Street to near 64 Perkins Street.	2	7	1	1	02129

Street	Wd	Prec	Dist	PWI	D Zip	Street	Wd	Prec	Dist	PWI	D Zip
*Parker Street, H.P., Private way, from opposite 46 Oakwood Street to 186 Wood Avenue.	18	6	5	8	02136	*Parrott Street, H.P., Private way, from 41 Austin Street to 52 Summer Street.	18	12	5	8	02136
Parker Street, Rox., Public way, from 90 Bickford Street to 450 Huntington Avenue.	10	0	5	0	02150	<b>Parsons Street,</b> Bri., Public way, from 372 North Beacon Street to 419 Washington Street.					
419 - 579, 420 - 580 586 - 692	4 9	9 4	7 7	10 10	02115 02120	1 - 65, 2 - 30 36 - 52	22 22	3 10	9 9	4 4	02135 02135
601 - 619	10	1	8	10	02120	56 - 146, 73 - 159	22	12	9	4	02135
631 - 765 698 - 890, 767 - 841	10 10	2 5	8 8	10 10	02120 02120	154 - 278, 175 - 277	22	11	9	4	02135
892 - 964, 921 - 925 <b>Parker Hill Avenue,</b> Rox., Public way, from	10	7	6	10	02120	*Partridge Place, Rox., Private way, from 433 Dudley Street to southwesterly.	8	5	7	3	02119
834 Huntington Avenue to 813 Parker Street.						<b>Partridge Street</b> , W.R., Public way, from 64 La Grange Street to opposite 38 Maplewood					
1 - 81 2 - 126	10 10	8 4	8 8	10 10	02120 02120	Street.	20	19	6	6	02132
85 - 279, 130 - 280	10	5	8	10	02120	Pasadena Road, Dor., Public way, from 534					
Parker Hill Terrace, Rox., Public way, from						Blue Hill Avenue to 72 Columbia Road.	14	3	4	3	02121
43 Parker Hill Avenue to approximately 174 feet northwesterly.	10	5	6	10	02120	Patten Street, W.R., Public way, from 15					
Parklawn Road, W.R., Public way, from						Bourne Street to 176 Hyde Park Avenue. 1 - 71, 2 - 80	19	7	6	2	02130
between 123 and 137 Church Street to 350						75 - 81	19	12	6	2	02130
Veterans of Foreign Wars Parkway.	20	19	6	6	02132	<b>Patterson Street</b> , Dor., Public way, from near					
Parkman Drive, W.R. Note; see Francis W. Parkman Drive.						309 Gallivan Boulevard to approximately 214 feet southeast of 10 Brookvale Street.	16	11	3	7	02124
*Parkman Place, Dor., Private way, from 34						Patterson Way, S.B., Public way, from					
Parkman Street to northwesterly.	16	1	3	7	02122	opposite 244 East Eighth Street to opposite 287 Old Colony Avenue.	7	5	2	5	02127
Parkman Street, B.P., Public way, from 18							/	5	2	5	02127
Blossom Street to North Grove Street.	3	5	8	1	02114	<b>Paul Place,</b> B.P., Public way, from 120 Herald Street to Millicent Way and to opposite 112					
<b>Parkman Street</b> , Dor., Public way, from 1590 Dorchester Avenue to 44 Sturtevant Street.						Shawmut Avenue.	5	1	2	1	02118
1 - 51, 2 - 54	16	1	3	7	02122	<b>Paula Road,</b> Dor., from 45 Clearwater Drive					
65 - 81, 70 - 84	16	2	3	7	02122	to approximately 370 feet northeasterly. Public way, from 45 Clearwater Drive to					
*Parkside Drive, W.R., Private way, from 30 Avon Street to approximately 180 feet						approximately 200 feet northeasterly. *Private way, from the end of the public way					
northeast of 11 Furnival Road.	19	2	6	6	02130	to approximately 170 feet northeasterly.	17	14	3	7	02126
Parkson Street, H.P., Public way, from 41						Paulding Street, Rox., Public way, from 74					
Clifford Street to opposite 1881 Hyde Park Avenue.	18	20	5	8	02136	Dale Street to approximately 189 feet southwesterly.	12	3	7	10	02119
Parkton Road, W.R., Public way, from 79	10	20	U	0	02100	<b>Paul Gore Street,</b> W.R., Public way, from 416		U		10	02112
Perkins Street to 89 Perkins Street.	10	9	6	2	02130	Centre Street to 155 Lamartine Street.	10				
Park Vale Avenue, Bri., Public way, from 174		_	_			1 - 117, 2 - 114 120 - 152, 127 - 153	19 19	1 4	6 6	2 2	02130 02130
Brighton Avenue to 15 Glenville Avenue.	21	5	9	4	02134	*Paul Gore Terrace, W.R., Private way, from					
<b>Park View Street,</b> Rox., Public way, from 112 Hutchings Street to 84 Seaver Street.						80 Paul Gore Street to northeasterly.	19	1	6	2	02130
Odd	12	9	7	10	02121	Paulman Circle, W.R., Public way, from 35					
Even	12	7	7	10	02121	Church Street to approximately 270 feet northeasterly.	20	6	6	6	02132
*Parkway, W.R., Private way, from 64 American Legion Highway to southeasterly.	14	9	4	7	02124	Paul Revere Mall, B.P., bounded by Charter					
Parkwood Terrace, W.R., Public way, from						Street, Hanover Street, Tileston Street and Unity Street.	3	1	1	1	02113
244 Jamaicaway to 55 Parkton Road.	10	9	6	2	02130		3	1	1	1	02115
*Parley Avenue, W.R., Private way, from 584	10	~	~	2	02120	<b>Paul Sullivan Way</b> , B.P., Public way, from 363 Albany Street to 450 Harrison Avenue.	3	7	2	1	02118
Centre Street to opposite 68 Rockview Street.	19	5	6	2	02130	Paxton Street, Dor., Public way, from 939					
*Parley Vale, W.R., Private way, from opposite 19 Parley Avenue to 46 Parley						Blue Hill Avenue to near 332 Harvard Street. Odd	14	9	4	7	02124
Avenue.	19	5	6	2	02130	Even	14	9 11	4 4	7	02124 02124
Parmelee Street, B.P., Public way, from 655						*Payne Street, Dor., Private way, from 54					
Massachusetts Avenue to 115 Northampton Street.	8	2	2	1	02118	Houghton Street to easterly.	16	5	3	7	02122
Parmenter Street, B.P., Public way, from 266	-				-	Payson Avenue, Dor., Public way, from 25	15	1	2	2	02125
Hanover Street to 105 Salem Street.	3	3	1	1	02113	Glendale Street to 33 Hancock Street.	15	1	3	3	02125
						1					

Street	Wd	Prec	Dist	PW	D Zip	Street	Wd	Prec	Dist	PWI	D Zip
<b>*Payson Place,</b> Chsn., Private way, from 9 Elm. Street to southeasterly.	2	5	1	1	02129	<b>Penhallow Street,</b> Dor., Public way, from 11 Mather Street to 115 Melville Avenue.		-		_	
Payson Road, W.R., Public way, from 61 Hackensack Road to the Boston and						Odd Even	17 16	6 3	4 3	7 7	02124 02124
Brookline Boundary Line. Peabody Circle, W.R.	20	6	6	6	02167	<b>Peninsula Place,</b> Dor., Private way, from Harbor Point Boulevard to North Point Drive.	13	3	3	3	02125
Note; see Robert S. Peabody Circle. *Peabody Place, W.R., Private way, from 217						<b>Penniman Street,</b> Bri., Public way, from 90 Braintree Street to 100 Hano Street.	22	2	9	4	02146
Lamartine Street to northwesterly.	19	4	6	2	02130	<b>Peoples Baptist Place,</b> B.P., Public way, from 830 Tremont Street to approximately 90 feet					
<b>Peabody Square,</b> Dor., at the junction of Ashmont Street, Dorchester Avenue and Talbot Avenue.	17	9	4	7	02124	southeasterly. Pequot Street, Rox., Public way, from 41	9	3	7	1	02118
<b>Peaceable Street,</b> Bri., Public way, from 24 Academy Hill Road to 29 Winship Street.	22	3	9	4	02135	Calumet Street to opposite 19 Wait Street. Odd Even	10 10	4 3	8 8	10 10	02120 02120
<b>Peacevale Road,</b> Dor., Public way, from 116 Norfolk Street to approximately 793 feet southeasterly.	17	8	4	7	02124	*Perabo Terrace, W.R., Private way, from 205 Park Street to southwesterly.	20	11	6	6	02132
Peak Hill Road, W.R., Public way, from opposite 58 Cerdan Avenue to 392 West	1,	0	·	,	02121	<b>Percival Place,</b> E.B., Private way, from 106 Orleans Street to northwesterly.	1	3	1	9	02128
Roxbury Parkway at Park Front Road. <b>Pearl Street,</b> B.P., Public way, from opposite	20	6	6	6	02131	<b>Percival Street</b> , Dor., Public way, from near 309 Bowdoin Street to approximately 251 feet					
100 Milk Street to near 125 Purchase Street.	3	6	1	1	02110	southeast of 14 Marie Street at Ronan Park. 1 - 39, 2 - 44 41 - 49, 46 - 68	15 15	3 9	3 3	3 3	02122 02122
Pearl Street, Chsn., Public way, from 105 High Street to 296 Medford Street. 1 - 105, 22 - 104	2	5	1	1	02129	<b>Perham Street,</b> W.R., Public way, from 914 Veterans of Foreign Wars Parkway to	15	,	5	5	02122
2 - 18 <b>Pearl Street,</b> Dor., Public way, from 1051	2 2	6	1	1	02129	approximately 323 feet southeast of 24 Ivory Street at the M.B.T.A. Railroad.					
Dorchester Avenue to 48 Pleasant Street. Odd	13	8	3	3	02125	1 - 199, 2 - 198 200 - 320, 201 - 325	20 20	13 17	6 6	6 6	02132 02132
Even Pearl Street Place, Chsn., Private way, from	13	9	3	3	02125	<b>Perkins Avenue,</b> H.P., Public way, from opposite 87 Child Street to 1369 River Street.	18	12	5	8	02136
90 Pearl Street to northwesterly.	2	5	1	1	02129	<b>Perkins Street,</b> Chsn., Public way, from Clinton Place at the M.B.T.A. Railroad to the					
<b>Peirson Street,</b> Rox., Public way, from Allerton Street between Pompeii Street and Rusfield Street to 953 Massachusetts Avenue.	8	6	7	10	02119	Boston and Somerville Boundary Line. Perkins Street, Rox., W.R., Public way, from	2	7	1	1	02129
<b>Pelham Street,</b> B.P., Public way, from 342 Shawmut Avenue to 1421 Washington Street.						between 397 and 401 Centre Street to the Boston and Brookline Boundary Line.					
Odd Even	3 9	7 1	2 2	1 1	02118 02118	<b>Note;</b> the portion of Perkins Street, from Francis Parkman Drive to the Jamaicaway, is under the care, control and custody of the					
<b>*Pelham Terrace,</b> B.P., Private way, from Pelham Street to northeasterly.	3	7	2	1	02118	D.C.R. 1 - 199	10	9	6	2	02130
<b>Pelton Street</b> , W.R., Public way, from 258 Park Street to 651 West Roxbury Parkway.	20	11	6	6	02122	2 - 320, 205 - 399 330 - 400	19 19	3 2	6 6	2 2	02130 02130
1 - 17, 2 - 44 21 - 43 <b>Dombroka Street</b> , P. P. Public way, from 2	20 20	11 10	6 6	6 6	02132 02132	<b>Perrin Street,</b> Rox., Public way, from 93 Moreland Street to opposite 37 Waverly Street.	12	4	7	10	02119
<b>Pembroke Street</b> , B.P., Public way, from 2 Columbus Square at Warren Avenue to 669 Tremont Street.						<b>Perry Street,</b> B.P., Public way, from opposite 490 Harrison Avenue to 1226 Washington					
82 -130, 85 - 133 135 - 141	4 4	3 4	2 2	1 1	02118 02118	Street. Pershing Road, W.R., Public way, from 475	3	7	2	1	02118
<b>Pender Street,</b> W.R., Public way, from opposite 110 Dent Street to 548 La Grange Street.						Centre Street to opposite 35 Pond View Avenue.	19	3	6	2	02130
Odd Even	20 20	12 13	6 6	6 6	02132 02132	<b>Perth Street,</b> Dor., Public way, from 60 Fayston Street to 173 Quincy Street.	13	1	7	3	02121
<b>Penfield Street,</b> W.R., Public way, from opposite 119 Belgrade Avenue to 75 Birch Street.	20	2	5	6	02131	<b>Perthshire Road,</b> Bri., Public way, from 52 Dunboy Street to 53 Matchett Street. 1 - 47, 2 - 48	22	7	9	4	02135
Succi.	20	4	5	0	02131	51 - 95, 54 - 96	22	13	9	4	02135

Street	Wd	Prec	Dist	PWI	D Zip	Street	Wd	Prec	Dist	PW	D Zip
<b>Peterborough Street,</b> B.P., Public way, from opposite 15 Park Drive to 235 Park Drive. 1 - 99, 2 - 100 105 - 137, 106 - 134	5 21	2 1	8 9	1 1	02215 02215	<b>Pierce Street,</b> H.P., Public way, from 28 Arlington Street to 60 Fairmount Avenue. 1 - 49, 2 - 96 61 - 127, 100 - 130	18 18	13 15	5 5	8 8	02136 02136
Peter Parley Road, W.R., Public way, from 495 Walnut Avenue to 3252 Washington Street. Odd Even	11 11	7 5	6 7	2 2	02130 02130	Pier 4 Boulevard, S.B., from 390 Congress Street to approximately 250 feet northeast of Northern Avenue. Public way, from 390 Congress Street to Northern Avenue.					
<b>Peters Street,</b> S.B., Public way, from 712 East Seventh Street to 713 East Sixth Street.	6	8	2	5	02127	*Private way, from Northern Avenue to approximately 250 feet northeasterly.	6	1	2	5	02210
*Petrel Street, W.R., Private way, from 100 Maplewood Street to approximately 261 feet southwesterly.	20	3	6	6	02132	<b>Pier Pont Road,</b> W.R., from Playstead Road to the Walnut entrance to Franklin Park. <b>Note;</b> this is a park road, within Franklin Park, this road, is under the care, control and outdot, of the City of Boston Parka and					
*Pevear Place, Rox., Private way, from 195 Dudley Street to southwest of 23 Warren Place.	12	1	7	10	02119	custody of the City of Boston Parks and Recreation Department. <b>Pierpont Road,</b> W.R., Public way, from 100	12	7	7	6	02132
<b>Peverell Street,</b> Dor., Public way, from 32 Salcombe Street to 31 Sawyer Avenue.	13	9	3	3	02125	Church Street to opposite 78 Manthorne Road. 1 - 89, 2 - 26	20	19	6	6	02132
<b>Pheasant Street</b> , W.R., Public way, from 4770 Washington Street to approximately 100 feet northwest of 27 Bobolink Street.	20	10	6	6	02132	32 - 80 <b>Piers Park Lane,</b> E.B., Private way, from East	20	7	6	6	02132
Philbrick Street, W.R., Public way, from opposite 54 Jewett Street to 7 Neponset						Pier Drive to Lewis Street. <b>Note;</b> this lane, is under the care, control and custody of the M.P.A.	1	3	1	9	02128
Avenue. *Philip Street, Dor., Private way, from 21 Taylor Street to southeasterly.	18 16	7 10	5 3	6 7	02131 02122	<b>*Pilgrim Place,</b> Dor., Private way, from 20 Richfield Street to northeasterly.	15	1	3	3	02125
*Phillips Court, B.P., Private way, from 70 Phillips Street to southeasterly.	5	4	8	1	02122	<b>Pilgrim Road,</b> Rox., Public way, from 259 Brookline Avenue at the rear of 100 Riverway to Short Street and after an interval, from 380					
*Phillips Place, Dor., Private way, from 748 Dudley Street to northeasterly.	7	10	7	3	02125	Longwood Avenue to 1 Deaconess Road. Pilsudski Way, S.B.	4	10	8	10	02215
<b>Phillips Square,</b> B.P., at the junction of Chauncy Street, Essex Street and Harrison Avenue.	3	8	2	1	02111	Note; see General Jozef Pilsudski Way. Pinckney Street, B.P., Public way, from Embankment Road between Mt. Vernon					
<b>Phillips Street,</b> B.P., Public way, from 23 Irving Street to 79 West Cedar Street.	5	4	8	1	02114	Street and Revere Street to 10 Joy Street. 1 - 65, 2 - 86 67 - 109 88 - 120 - 111 - 145	5 5 5	3 4 5	8 8 8	1 1 1	02114 02114 02114
<b>Phipps Street,</b> Chsn., Public way, from 238 Main Street to the Phipps Street Burial Ground opposite 79 Lawrence Street.	2	1	1	1	02129	88 - 120, 111 - 145 *Pine Avenue, H.P., Private way, from 34 Como Road to 72 West Milton Street.	U	3 20	° 5	8	02114
<b>Pickering Avenue</b> , Rox., Public way, from 90 Walnut Avenue to approximately 234 feet southeasterly.	12	3	7	10	02119	*Pine Road, W.R., Private way, from 19 Cedar Road to opposite 141 Dana Road.	20	15	6	6	02167
* <b>Pie Alley,</b> B.P., Private way, from Court Square at 20 City Hall Avenue to near 227						<b>Pine Street</b> , B.P., Public way, from 237 Harrison Avenue to 900 Washington Street.	3	8	2	1	02111
Washington Street. <b>Piedmont Street</b> , B.P., Public way, from 100	3	6	1	1	02108	*Pine Street, Chsn., Private way, from Moulton Way to opposite 20 Vine Street.	2	2	1	1	02129
Arlington Street to 79 Broadway. <b>Pierce Avenue</b> , Dor., from 664 Adams Street	5	1	2	1	02116	Pine Street, H.P., Public way, from 1286 Hyde Park Avenue to 53 Maple Street.	18	18	5	8	02136
to approximately 260 feet northeast of 45 Plain Street. Public way, from 664 Adams Street to 44 Plain						*Pinecliff Road, W.R., Private way, from 5051 Washington Street to approximately 578 feet northwesterly.	20	3	6	6	02132
Street. *Private way, from 45 Plain Street to approximately 260 feet northeasterly. 1 - 105, 2 - 70 80 - 120, 109 - 119	16 16	9 10	3 3	7 7	02122 02122	<ul> <li>Pinedale Road, W.R., from 1048 Canterbury Street to 46 Grew Avenue.</li> <li>Public way, from 1048 Canterbury Street to approximately 650 feet southwesterly.</li> <li>*Private way, from the end of the public way</li> </ul>					
<b>Pierce Square,</b> Dor., at the junction of Adams Street, Dorchester Avenue and Washington	17	13/14	3	7	02124	to 46 Grew Avenue. <b>Pinefield Lane,</b> H.P., Public way, from 14	18	8	5	8	02131
Street.	1/	13/14	З	7	02124	Pinefield Road to 64 West Milton Street.	18	20	5	8	02136

Street	Wd	Prec	Dist	PWI	D Zip	Street	Wd	Prec	Dist	PWI	D Zip
<b>Pinefield Road,</b> H.P., Public way, from near 28 Pine Avenue to approximately 190 feet northwest of Pinefield Lane.	18	20	5	8	02136	<b>Pleasant Street,</b> Dor., Public way, from opposite 252 East Cottage Street to 218 Hancock Street.	10				
<b>Pinehurst Street,</b> W.R., Public way, from 82 Belgrade Avenue to 132 Durnell Avenue. Odd Even	20 20	3 2	6 5	6 6	02131 02131	1 - 57 2 - 8 10 - 50 52 - 82, 65 - 129 86 - 166	13 13 13 13 13	6 7 8 9 4	3 3 3 3 3 3 3	3 3 3 3 3 3 3	02125 02125 02125 02125 02125 02125
<b>Pine Lodge Road,</b> W.R., Public way, from 40 St. Theresa Avenue to approximately 388 feet northeasterly.	20	14	6	6	02132	<ul><li>137 - 161</li><li>Pleasant Street, H.P., Public way, from 50 Beacon Street to 855 Metropolitan Avenue.</li></ul>	13 18	6 16	3 5	3	02125 02136
Pine Ridge Road, Dor., Public way, from 53 Gallivan Boulevard to 1060 Morton Street.	17	12	3	7	02126	*Pleasant Street Court, Chsn., Private way, from opposite 42 Pleasant Street to southeasterly.	2	3	1	1	02129
*Pine Tree Lane, H.P., Private way, from 7 Maple Leaf Drive to approximately 180 feet northeasterly.	18	19	5	8	02136	Pleasantdale Road, W.R., Public way, from 2664 Centre Street to 116 Stimson Street.	20	5 15	6	6	02129
<b>Pinewood Street</b> , H.P., Public way, from 79 Birchcroft Road to 43 Taunton Avenue.	18	6	5	8	02126	<b>Pleasant Hill Avenue,</b> Dor., Public way, from 119 Gallivan Boulevard to 1184 Morton					
*Ping On Street, B.P., Private way, from 68 Beach Street to 83 Essex Street.	3	8	2	1	02111	Street. Odd Even	17 17	12 4	3 3	7 7	02126 02126
<ul><li>Pingree Street, H.P., Public way, from 6 Dana Avenue to 1283 Hyde Park Avenue.</li><li>Pitsmoor Road, W.R., Public way, from 54</li></ul>	18	18	5	8	02136	<b>Pleasant Hill Terrace,</b> Dor., Public way, from 56 Pleasant Hill Avenue to approximately 100 feet northeasterly.	17	4	3	7	02126
Wyvern Street to approximately 212 feet northeasterly at the Stony Brook.	19	12	6	2	02131	Pleasanton Street, Rox., Public way, from 152 Homestead Street to 173 Ruthven Street.	17	4	3 7	10	02120
Plain Street, Dor., Public way, from 47 Chickatawbut Street to opposite 106 Pierce Avenue.						Pleasant Valley Circle, W.R., Public way, from 434 West Roxbury Parkway to	20				02122
Odd Even	16 16	10 9	3 3	7 7	02122 02122	approximately 450 feet southeasterly. <b>Pleasantview Street,</b> H.P., W.R., from 499	20	6	6	6	02132
<b>Plainfield Street</b> , W.R., Public way, from 111 Williams Street to approximately 207 feet southwest of 55 Brookley Road.	11	8	6	2	02130	Cummins Highway to southwest of 104 Roanoke Road. Public way, from 499 Cummins Highway to					
<b>Planet Street,</b> W.R., Private way, from 11 Grew Avenue to southwesterly.	18	9	5	8	02130	opposite 104 Roanoke Road. Private way, from 104 Roanoke Road to southwesterly.	10	0	~	0	00101
<b>*Plant Court,</b> Rox., Private way, from Bickford Street to Horan Way.	10	6	6	10	02130	1 - 131, 124 - 130 2 - 120 *Plover Street, W.R., Private way, from 193	18 18	8 6	5 5	8 8	02131 02131
*Platt Road, Bri., Private way, from opposite 53 Mt. Vernon Street to approximately 181 feet southwesterly.	22	9	9	4	02135	St. Theresa Avenue to approximately 325 feet southwesterly. Odd	20	5	6	6	02132
Playstead Road, Dor., Public way, from 155 Savin Hill Avenue to near 44 Springdale						Even *Plummer Place, S.B., Private way, from	20	10	6	6	02132
Street. Playstead Road, W.R., from Pierpont Road to	13	10	3	3	02125	opposite 30 Middle Street to northwesterly.	7	5	2	5	02127
the Walnut entrance to Franklin Park. Note; this is a park road, within Franklin						<b>Plympton Street</b> , B.P., Public way, from near 535 Albany Street to 650 Harrison Avenue.	8	1	2	1	02118
Park, this road, is under the care, control and custody of the City of Boston Parks and Recreation Department.	12	7	7	3	02130	<b>Polk Street,</b> Chsn., Public way, from 191 Bunker Hill Street to 240 Medford Street.	2	4	1	1	02129
*Pleasant Avenue, W.R., Private way, from 12 Westmount Avenue to southeasterly.	20	13	6	6	02132	<b>Pomeroy Street,</b> Bri., from 15 Gordon Street to northwest of 44 Saunders Street. Public way, from 15 Gordon Street to 45					
<b>Pleasant Street,</b> Chsn., Public way, from 24 High Street and 37 Monument Square to between 89 and 102 Main Street.						Saunders Street. *Private way, from 44 Saunders Street to northwesterly.	21	6	9	4	02134
1 - 17, 2 - 14 18 - 60, 21 - 53	2 2	1 3	1 1	1 1	02129 02129	Pomfret Street, W.R., Public way, from 199 Corey Street to 142 Maple Street. Odd Even	20 20	20 18	6 6	6 6	02132 02132
						Pomona Avenue, W.R., Public way, from 29 Chesbrough Road to 60 Sanborn Avenue. Odd Even	20 20	13 5	6 6	6 6	02132 02132

Street	Wd	Prec	Dist	PWI	D Zip	Street	Wd	Prec	Dist	PW	D Zip
<b>Pompeii Street,</b> Rox., Public way, from 32 Allerton Street to 931 Massachusetts Avenue.	8	6	7	10	02119	<b>Porter Street,</b> E.B., from opposite 6 Bennington Street at Central Square to the Logan International Airport.					
<b>Ponce Way,</b> Rox., Public way, from 39 McGreevey Way to 126 Ward Street.	10	1	8	10	02120	Public way, from opposite 6 Bennington Street at Central Square to approximately 210 feet southeast of 167 Cottage Street.					
Pond Circle, W.R., Public way, from opposite 230 Pond Street to 233 Pond Street.	19	2	6	2	02130	Private way, from a point approximately 210 feet southeast of 167 Cottage Street to the					
<b>*Pond Road,</b> W.R., Private way, from Cedar Road at the rear of 51 Chestnut Road to opposite 26 Oak Road.	20	15	6	2	02132	Logan International Airport. <b>Note;</b> the portion of Porter Street, from Havre Street to London Street, is under the care,					
<b>Pond Street,</b> Dor., Public way, from 755 Columbia Road to 252 East Cottage Street. 1 - 21, 2 - 10	7	9	2	3	02125	control and custody of the MassDOT. 1 - 119 2 - 64	1 1	4 6	1 1	9 9	02128 02128
24 - 34	13	9 7	3	3	02125	70 - 244 151 - 243	1 1	5 2	1 1	9 9	02128 02128
<b>Pond Street,</b> H.P., Public way, from 17 Highland Street to 66 Williams Avenue. Odd	18	17	4	8	02136	From Orleans Street to Logan International Airport.	1	1	1	9	02128
Even	18	16	5	8	02136	<b>Porter Street,</b> W.R., Public way, from 234 Amory Street to 13 Bismarck Street.	11	6	6	2	02130
<b>Pond Street,</b> W.R., Public way, from 605 Centre Street to the Boston and Brookline Boundary Line.	10	E	ſ	2	02120	*Porter Terrace, W.R., Private way, from opposite 108 Mt. Vernon Street to approximately 267 feet northeasterly.	20	12	6	6	02132
1 - 61, 2 - 100 110 - 122 150 - 200	19 19 19	5 8 9	6 6 6	2 2 2	02130 02130 02130	<b>Portina Road,</b> Bri., Public way, from 1 Chiswick Terrace to opposite 37 Wiltshire					
215 - 479, 230 - 500 <b>Pond Street Place,</b> B.P., Private way, from 113	19	2	6	2	02130	Road.	22	9	9	4	02135
Pond Street Flace, B.F., Private way, from 115 Endicott Street to northeasterly. Pond View Avenue, W.R., Public way, from	3	4	1	1	02113	<b>Portland Street</b> , B.P., Public way, from 89 Causeway Street to Merrimac Street opposite 24 New Chardon Street.	3	6	1	1	02114
116 Perkins Street to 66 Pershing Road. Pontiac Street, Rox., Public way, from 67	19	3	6	2	02130	<b>Port Norfolk Street,</b> Dor., Public way, from 17 Ericsson Street to 66 Redfield Street.	16	10	3	7	02122
Hillside Street to 1542 Tremont Street. 1 - 75, 2 - 32 36 - 58	10 10	3 5	8 8	10 10	02120 02120	<b>Portsmouth Street, Bri.</b> , Public way, from 58 Lincoln Street to 27 Waverly Street.	22	5	9	4	02135
<b>Pope's Hill Street,</b> Dor., Public way, from 172 Neponset Avenue to opposite 855 William T. Morrissey Boulevard.	10	5	0	10	02120	<b>Post Office Square,</b> B.P., at the junction of Congress Street, Milk Street, Pearl Street and Water Street.	3	6	1	1	02109
Odd Even	16 16	7 5	3 3	7 7	02122 02122	<b>Potomac Street</b> , W.R., Public way, from 234 Vermont Street to approximately 222 feet southeast of 11 Jennett Avenue.	20	12	6	6	02132
<b>Poplar Street,</b> W.R., Public way, from 732 South Street to 411 West Street. 1 - 43, 2 - 28	20	2	5	6	02131	<b>Potosi Street,</b> Dor., Public way, from 18 Mt. Ida Road to 25 Percival Street.	15	3	3	3	02122
63 - 177, 425 - 503 76 - 360 181 - 423, 370 - 478	18 19 18	10 10 9	5 5 5	6 6 6	02131 02131 02131	<b>Powell Street</b> , W.R., from 34 Miami Terrace to 3 Summer Street. Public way, from 3 Summer Street to opposite					
480 - 660 505 - 659	18	22 11	5 5	6 6	02131 02131	29 Cass Street. *Private way, from 29 Cass Street to 34 Miami	20	_			00100
<b>Port Lane,</b> S.B., from Congress Street to Silver Lane Way. <b>Note;</b> this lane, is under the care, control and						Terrace. <b>Powellton Road,</b> Dor., Public way, from 93 Columbia Road to opposite 14 Glenarm	20	5	6	6	02132
custody of the M.P.A.	6	1	2	5	02210	Street. *Power House Street, S.B., Private way, from	14	6	4	3	02121
						1 K Street to 779 Summer Street.	6	5	2	5	02127
						<ul> <li>Power's Court, B.P., Public way, from between 14 and 20 Hanover Avenue to 378 North Street.</li> <li>Note; this street, is a public footway only.</li> </ul>	3	1	1	1	02109
						<b>Poydras Street,</b> H.P., from near 750 River Street at 2 Belnel Road to southwesterly.					
						Public way, from near 750 River Street at 2 Belnel Road to approximately 114 feet southwest of Neponset Field Lane.					
						Private way, from the end of the public way to southwesterly.	18	5	5	8	02126

Street	Wd	Prec	Dist	PW	D Zip	Street	Wd	Prec	Dist	PWI	) Zip
Prairie Street, Dor., from 234 Almont Street to Elene Street. Public way, from 234 Almont Street to 18 Wabash Street. *Private way, from 18 Wabash Street to Elene	18	3	5	7	02126	Prince Street, B.P., Public way, from 289 Causeway Street and 600 Commercial Street to 1 Garden Court Street and 5 North Square. 1 - 167, 2 - 68 72 - 166	3 3	3 4	1 1	1 1	02113 02113
Street. <b>Prang Street,</b> Rox. <b>Note;</b> see Louis Prang Street.	18	3	5	/	02120	<b>Prince Street,</b> W.R., Public way, from 891 Centre Street at Arborway to opposite 333 Perkins Street.	10	0		2	00100
<b>Pratt Street,</b> Bri., Public way, from 40 Ashford Street to 24 Linden Street.	21	4	9	4	02134	1 - 99, 2 - 100 114 - 270, 115 - 265	19 19	9 2	6 6	2 2	02130 02130
<b>Preble Street,</b> S.B., Public way, from 598 Dorchester Avenue and near 390 Dorchester Struct at Andrew Service to 212 Old Colour						Princeton Place, E.B., Private way, from 233 Princeton Street to southeasterly.	1	10	1	9	02128
Street at Andrew Square to 313 Old Colony Avenue at Vinton Street. <b>Prentiss Street,</b> Rox., Public way, from	7	6	2	5	02127	<b>Princeton Street,</b> E.B., Public way, from 2 Eagle Square between near 434 Chelsea Street and 370 East Eagle Street to 269 Meridian Street.					
opposite 619 Parker Street to near 1199 Tremont Street.	9	4	7	10	02120	1 - 189 2 - 132	1 1	6 7	1 1	9 9	02128 02128
<b>*Presby Place,</b> Rox., Private way, from 120 Winthrop Street to northeasterly.	8	7	7	10	02119	142 - 376 201 - 375	1 1	9 10	1 1	9 9	02128 02128
<b>*Prescott Court,</b> E.B., Private way, from 93 Prescott Street to southwesterly.	1	10	1	9	02128	<b>Priscilla Road,</b> Bri., from 76 Chestnut Hill Avenue to 33 Blenford Road and 75 Wallingford Road.					
*Prescott Place, Bri., Private way, from 5 Appian Way to northwesterly.	22	2	9	4	02134	Public way, from 76 Chestnut Hill Avenue to approximately 487 feet southeasterly. *Private way, from 33 Blenford Road to 75					
<b>Prescott Street,</b> Chsn., Public way, from the junction of Devens Street and Harvard Street to 5 Washington Street.	2	1	1	1	02129	Wallingford Road. <b>Proctor Street,</b> Rox., Public way, from 1033	21	13	9	4	02135
Prescott Street, E.B., Public way, from between 350 and 364 Bremen Street to						Massachusetts Avenue to opposite 155 Norfolk Avenue.	8	6	7	3	02119
opposite 256 East Eagle Street. 1 - 37, 2 - 38 39 - 279, 40 - 284	1 1	9 10	1 1	9 9	02128 02128	Prospect Avenue, W.R., Public way, from 138 Brown Avenue to 131 Sycamore Street.	19	10	5	2	02131
<b>Prescott Street,</b> H.P., from near 175 Wolcott Square to southwest of 17 Millstone Road. Public way, from near 175 Wolcott Square to						<b>Prospect Circle,</b> H.P., Public way, from 34 Prospect Street to approximately 185 feet southeasterly.	18	16	5	8	02136
opposite 17 Millstone Road. *Private way, from opposite 17 Millstone Road to southwesterly.	18	20	5	8	02136	*Prospect Park, H.P., Private way, from 124 Warren Avenue to approximately 325 feet northeasterly.	18	16	5	8	02136
<b>Prescott Street,</b> Rox., Public way, from 11 Dubois Street to 198 Eustis Street.	8	3	7	10	02119	<b>Prospect Street,</b> Chsn., Public way, from Lowney Way between Mt. Vernon Street and Tremont Street to 19 Tremont Street.					
<b>Prescott Street Avenue,</b> Chsn., Private way, from 21 Prescott Street to 67 Rutherford Avenue.	2	1	1	1	02129	1 - 21 2 - 42 23 - 31	2 2 2	2 3 4	1 1 1	1 1 1	02129 02129 02129
<b>Presentation Road,</b> Bri., Public way, from 703 Washington Street to approximately 163 feet northeast of Bellamy Street.	22	13	9	4	02135	<b>Prospect Street,</b> H.P., Public way, from 149 Milton Avenue to opposite 133 Williams Avenue.	18	16	5	8	02136
<b>President Road,</b> W.R., Public way, from 84 Buchanan Road to 141 Weld Street.	20	6	6	6	02131	* <b>Prospect Terrace,</b> Chsn., Private way, from 11 Prospect Street to northeasterly.	2	2	1	1	02129
<b>*President Terrace,</b> Bri., Private way, from between 41 and 47 Gardner Street to approximately 80 feet southeasterly.	21	4	9	4	02134	<b>Providence Street,</b> B.P., Public way, from Arlington Street between Boylston Street and St. James Avenue to 211 Berkeley Street.	5	1	2	1	02116
<ul><li>Preston Road, W.R., Public way, from 20 Chapin Avenue to 26 Westmount Avenue.</li></ul>		13	6	6	02131	Providence Street, H.P., from 1249 Hyde Park Avenue to 445 Metropolitan Avenue.	5	1	2	1	02110
<b>Price Road,</b> Bri., Public way, from 83 Glenville Avenue to 27 Long Avenue.	21	7	9	4	02134	Public way, from 5 Westminster Street to approximately 410 feet southwest of 158 Arlington Street.					
<b>Priesing Street,</b> Rox., Public way, from 17 Chestnut Avenue to 30 Mozart Street.	10	7	6	2	02130	*Private way, from 1249 Hyde Park Avenue to a point approximately 410 feet southwest of 158 Arlington Street and after an interval,					
<b>Primrose Street,</b> W.R., Public way, from 38 Fairview Street to 95 Walter Street.	20	4	5	6	02131	from 2 Westminster Street to 445 Metropolitan Avenue. 1 - 49, 2 - 48	18	13	5	8	02136
<b>Primus Avenue,</b> B.P., Private way, from 82 Phillips Street to southeasterly.	5	4	8	1	02114	56 - 350, 57 - 249		13	5	8	02136

Street	Wd	Prec	Dist	PWI	D Zip	Street	Wd	Prec	Dist	PWI	D Zip
Province Court, B.P., Public way, from Ordway Place near 347 Washington Street to		_				Public Alley No. 425, B.P., Public way, from 312 Dartmouth Street to 18 Exeter Street.	5	7	8	1	02116
26 Province Street, B.P., Public way, from 29	3	6	1	1	02108	<b>Public Alley No. 426,</b> B.P., Public way, from 17 Exeter Street to 20 Fairfield Street.	5	8	8	1	02116
Bromfield Street to 30 School Street. <b>Public Alley No. 101, B.P., Public way, from</b>	3	6	1	1	02108	<b>Public Alley No. 427,</b> B.P., Public way, from 9 Fairfield Street to 15 Gloucester Street.	5	8	8	1	02115
Cross Street between Commercial Street and Fulton Street to Richmond Street between Commercial Street and Fulton Street.	3	1	1	1	02113	Public Alley No. 428, B.P., Public way, from 14 Gloucester Street to 32 Hereford Street.	5	9	8	1	02115
<b>Public Alley No. 102,</b> B.P., Public way, from Creek Square at the rear of 88 Blackstone Street to Marshall Street.	3	6	1	1	02108	<b>Public Alley No. 429,</b> B.P., Public way, from 31 Hereford Street to 60 Massachusetts Avenue.	5	9	8	1	02115
<b>Public Alley No. 301,</b> B.P., Public way, from 92 Pinckney Street to 70 River Street.	5	5	8	1	02114	<b>Public Alley No. 430,</b> B.P., Public way, from 45 Hereford Street to 90 Massachusetts Avenue.	5	9	8	1	02115
<b>Public Alley No. 303,</b> B.P., Public way, from 46 Pinckney Street to approximately 65 feet southeasterly, 72 feet northeasterly and 74						Public Alley No. 431, B.P., Public way, from 30 Gloucester Street to 46 Hereford Street.	5	9	8	1	02115
feet southwesterly. <b>Public Alley No. 401,</b> B.P., Public way, from 8	5	3	8	1	02114	<b>Public Alley No. 432,</b> B.P., Public way, from 29 Fairfield Street to 29 Gloucester Street.	5	8	8	1	02115
Garrison Street to St. Botolph Street at Harcourt Street.	4	2	2	1	02116	<b>Public Alley No. 433,</b> B.P., Public way, from 25 Exeter Street to 30 Fairfield Street.	5	8	8	1	02116
<b>Public Alley No. 402,</b> B.P., Public way, from 13 Garrison Street to 261 West Newton Street.	4	2	2	1	02116	<b>Public Alley No. 434,</b> B.P., Public way, from 290 Dartmouth Street to 26 Exeter Street.	5	7	8	1	02116
<b>Public Alley No. 403,</b> B.P., Public way, from 10 Cumberland Street to 258 West Newton Street.	4	5	7	1	02116	<b>Public Alley No. 435,</b> B.P., Public way, from 236 Clarendon Street to 283 Dartmouth Street.	5	7	8	1	02116
Public Alley No. 404, B.P., Public way, from 1 Cumberland Street to Public Alley No. 405.	4	5	, 7	1	02110	<b>Public Alley No. 436,</b> B.P., Public way, from 260 Berkeley Street to 233 Clarendon Street.	5	6	8	1	02116
Public Alley No. 405, B.P., Public way, from 238 Huntington Avenue to 203 St. Botolph						<b>Public Alley No. 437,</b> B.P., Public way, from 15 Arlington Street to 255 Berkeley Street.	5	6	8	1	02116
Street. Public Alley No. 414, B.P., Public way, from	4	5	7	1	02115	Public Alley No. 438, B.P., Public way, from 19 Arlington Street to 229 Berkeley Street.	5	6	8	1	02116
11 Hereford Street to opposite 27 Massachusetts Avenue.	5	9	8	1	02115	<b>Public Alley No. 439,</b> B.P., Public way, from 220 Clarendon Street to 265 Dartmouth Street.	5	7	8	1	02116
<b>Public Alley No. 415,</b> B.P., Public way, from 4 Gloucester Street to 14 Hereford Street.	5	9	8	1	02115	Public Alley No. 440, B.P., Public way, from 270 Dartmouth Street to 28 Exeter Street.	5	7	8	1	02116
<b>Public Alley No. 416,</b> B.P., Public way, from 1 Fairfield Street to 3 Gloucester Street.	5	8	8	1	02115	Public Alley No. 441, B.P., Public way, from 33 Exeter Street to opposite 41 Fairfield	5	,	0	1	02110
<b>Public Alley No. 417, B.P.</b> , Public way, from 5 Exeter Street to 8 Fairfield Street.	5	8	8	1	02116	Street. <b>Public Alley No. 442,</b> B.P., Public way, from	5	8	8	1	02116
<b>Public Alley No. 418,</b> B.P., Public way, from 328 Dartmouth Street to opposite 5 Exeter Street.	5	8	8	1	02116	41 Fairfield Street to 49 Gloucester Street. <b>Public Alley No. 443,</b> B.P., Public way, from	5	8	8	1	02116
Public Alley No. 419, B.P., Public way, from	5	0	0	1	02110	46 Gloucester Street to 66 Hereford Street.	5	9	8	1	02115
<ul><li>274 Clarendon Street to 321 Dartmouth Street.</li><li>Public Alley No. 420, B.P., Public way, from</li></ul>	5	7	8	1	02116	Public Alley No. 444, B.P., Public way, from Hereford Street between Boylston Street and Newbury Street to approximately 370 feet	F	0	0	1	02115
304 Berkeley Street to 279 Clarendon Street.	5	6	8	1	02116	southwesterly. <b>Public Alley No. 502,</b> B.P., Public way, from	5	9	8	1	02115
<b>Public Alley No. 421,</b> B.P., Public way, from 3 Arlington Street to 301 Berkeley Street.	5	6	8	1	02116	Private Alley No. 501 to Public Alley No. 503. Note; this alley, runs parallel with and					
<b>Public Alley No. 422,</b> B.P., Public way, from 11 Arlington Street to 299 Berkeley Street.	5	6	8	1	02116	between Concord Square and Rutland Square.	4	4	7	1	02118
<b>Public Alley No. 423,</b> B.P., Public way, from 282 Berkeley Street to 263 Clarendon Street.	5	6	8	1	02116	<b>Public Alley No. 503,</b> B.P., Public way, from 43 Concord Square to 52 Rutland Square.	4	4	7	1	02118
<b>Public Alley No. 424,</b> B.P., Public way, from 270 Clarendon Street to 303 Dartmouth Street	5	£	0	1	02116	Public Alley No. 539, B.P., Public way, from 12 Braddock Park to 195 West Newton Street .	4	3	2	1	02116
Street.	5	6	8	1	02116	Public Alley No. 542, B.P., Public way, from 5 Braddock Park to 10 Holyoke Street.	4	3	2	1	02116

Street	Wd 1	Prec	Dist	PWD	) Zip	Street	Wd	Prec	Dist	PWI	) Zip
<b>Public Alley No. 543,</b> B.P., Public way, from 5 Holyoke Street to 208 West Canton Street.	4	2	2	1	02116	Public Alley No. 822, Rox., Public way, from Public Alley No. 821 to 241 St. Botolph Street.	4	8	7	10	02115
<b>Public Alley No. 701, B.P., Public way, from</b> 327 Shawmut Avenue to 584 Tremont Street.	3	7	2	1	02118	Public Alley No. 823, Rox., Public way, from	4	0	/	10	02115
<b>Public Alley No. 705,</b> B.P., Public way, from 219 Shawmut Avenue to 512 Tremont Street.	3	7	2	1	02118	238 St. Botolph Street to approximately 222 feet southeasterly.	4	8	7	10	02115
Public Alley No. 706, B.P., Public way, from Newland Street between West Concord Street						Public Alley No. 901, Rox., Public way, from 15 Hemenway Street to 65 Hemenway Street.	4	7	8	10	02115
and Worcester Street to approximately 556 feet northwesterly. <b>Note;</b> this alley, runs parallel with and between West Concord Street and Worcester						<b>Public Alley No. 903,</b> Rox., Public way, from 36 Edgerly Road to Haviland Street between Edgerly Road and Massachusetts Avenue.	4	6	8	10	02115
Street.	9	2	7	1	02118	Public Alley No. 905, B.P., Public way, from 428 Marlborough Street to 51 Massachusetts					
Public Alley No. 710, B.P., Public way, from opposite 28 East Brookline Street to 36 East Newton Street.	8	2	2	1	02118	Avenue. <b>Note;</b> there is a branch to Public Alley No. 905, from its bend to approximately 135 feet southwesterly.	5	9	8	10	02115
<b>Public Alley No. 714,</b> B.P., Public way, from 11 East Springfield Street to Public Alley No. 716.	8	2	2	1	02118	<b>Public Alley No. 908,</b> B.P., Public way, from 459 Marlborough Street to 29 Massachusetts Avenue.	5	9	8	1	02115
<b>Public Alley No. 715,</b> B.P., Public way, from 652 Massachusetts Avenue to Public Alley No. 716.	8	2	2	1	02118	Public Alley No. 909, Rox., Public way, from 8 Hemenway Street to 141 Massachusetts					
<b>Public Alley No. 716,</b> B.P., Public way, from Harrison Avenue between East Springfield Street and Massachusetts Avenue to Public Alley No. 715.	8	2	2	1	02118	Avenue. <b>Note;</b> there is a branch to Public Alley No. 909, from Haviland Terrace to Haviland Street.	4	6	8	1	02115
<b>Public Alley No. 718,</b> B.P., Public way, from 10 East Springfield Street to 1 Worcester						<b>Public Alley No. 1001</b> , Rox., Public way, from 68 Louis Prang Street to approximately 233 feet southwesterly.	4	10	8	10	02115
Square. Public Alley No. 719, B.P., Public way, from	8	2	2	1	02118	Public Alley No. 2001, E.B., Public way, from	1	1	1	0	02129
811 Harrison Avenue to Public Alley No. 718.	8	2	2	1	02118	<ul><li>132 Marginal Street to 137 Webster Street.</li><li>*Pulaski, Avenue, S.B., Private way, from</li></ul>	1	1	1	9	02128
<b>Public Alley No. 801,</b> Rox., Public way, from 45 Gainsborough Street to opposite 23 St. Stephen Street.	4	8	7	10	02115	356 Athens Street to 317 West Third Street. Pulaski Skyway, S.B., Dor.	6	4	2	5	02127
<b>Public Alley No. 802,</b> Rox., Public way, from opposite 112 Camden Street to opposite opposite 237 Northampton Street.	9	3	7	10	02118	Note; see General Casimir Pulaski Skyway. Pulaski Square, S.B. Note; see General Casimir Pulaski Square.					
<b>Public Alley No. 804,</b> B.P., Public way, from 200 Northampton Street to 224 Northampton Street.	9	3	7	1	02118	Pump Station Road, S.B., from the M.P.A. Haul Road to 494 Summer Street. Note; this road, is under the care, control and		_		_	
<b>Public Alley No. 807,</b> Rox., Public way, from 103 Hemenway Street to Private Alley No. 807A at the rear of 133 Hemenway Street.	4	7	8	10	02115	custody of the M.P.A. <b>Purchase Street,</b> B.P., Public way, from 175 Federal Street at Summer Street to opposite	6	1	2	5	02210
<b>Public Alley No. 809,</b> Rox., Public way, from 69 Gainsborough Street to 4 Symphony Road.	4	8	7	10	02115	200 High Street at the John F. Fitzgerald Expressway Surface Road.	3	6	1	1	02110
<b>Public Alley No. 810,</b> Rox., Public way, from Public Alley No. 809 to Public Alley No. 811.	4	8	7		02115	<b>Puritan Avenue,</b> Dor., Public way, from opposite 30 Richfield Street to approximately 255 feet southwest of Wilrose Street.					
<b>Public Alley No. 811,</b> Rox., Public way, from 111 Gainsborough Street to 74 Symphony Road.	4	8	7	10	02115	1 - 17 2 - 12 19 - 29, 20 - 30	15 15 14	1 2 1	3 4 4	3 3 3	02121 02121 02121
<b>Public Alley No. 818,</b> Rox., Public way, from Public Alley No. 819 to 23 St. Stephen Street.	4	7	8	10	02115	<b>Putnam Avenue,</b> B.P., Private way, from 135 Charles Street to 78 West Cedar Street.	5	5	8	1	02120
<b>Public Alley No. 819,</b> Rox., Public way, from 71 Symphony Road to 78 Westland Avenue.	4	7	8	10	02115	*Putnam Place, Rox., Private way, from Malcolm X Boulevard at Roxbury Street to 15 Putnam Street.	9	5	7	10	02119
<b>Public Alley No. 820,</b> Rox., Public way, from 250 Huntington Avenue to 241 St. Botolph Street.	4	8	7	10	02115	<b>Putnam Square,</b> E.B., at the junction of Putnam Street, Trenton Street and White Street.	1	8	1	9	02128
<b>Public Alley No. 821,</b> Rox., Public way, from Public Alley No. 820 to Public Alley No. 822.	4	8	7	10	02115	Putnam Street, Chsn., Public way, from 14 Common Street to the MassDOT Highway.	1	8 1	1	9	02128

<b>Putnam Street,</b> E.B., Public way, from between 312 and 322 Bremen Street to 187		
Condor Street.		
1 - 75	1	8
2 - 114, 105 - 113	1	9
83 - 95	1	7
117 - 155	1	6

Street

Condor Street.					
1 - 75	1	8	1	9	02128
2 - 114, 105 - 113	1	9	1	9	02128
83 - 95	1	7	1	9	02128
117 - 155	1	6	1	9	02128
126 - 198	1	10	1	9	02128
161 - 199	1	5	1	9	02128
Putnam Street, Rox., Public way, from 30					
Dudley Street to opposite 149 Roxbury Street.	9	5	7	10	02119



Street	Wd	Prec	Dist	PW	D Zip	Street	Wd	Prec	Dist	PW	D Zip
*Quail Street, W.R., Private way, from opposite 140 St. Theresa Avenue to	20	5	6	6	02132	Radnor Road, Bri., Public way, from 284 Foster Street to opposite 64 Kirkwood Street.	22	9	9	4	02135
southwesterly. Quaker Lane, B.P., Public way, from 13 Congress Street to opposite 45 Devonshire Street and from 21 Congress Street to 29 State Street.	3	6	1	1	02102	*Railroad Avenue, H.P., Private way, from 121 Pierce Street and 1 Riverside Square opposite Arlington Street and Metropolitan Avenue to southeasterly.	18	15	5	8	02136
<b>Quarley Road,</b> W.R., Public way, from 70 Wyvern Street to approximately 303 feet northeasterly at the Stony Brook.	19	12	6	2	02103	<b>Railroad Street,</b> W.R., Public way, from opposite 28 Corey Street to approximately 489 feet northeasterly.	20	18	6	6	02132
Queen Street, Dor., Public way, from near 18 Claymont Terrace to 155 King Street.	16	5	3	7	02122	Rainier Road, Dor., H.P., Public way, from 66 Greenfield Road to opposite 27 Ralwood Road.	18	5	5	8	02126
Queensberry Street, B.P., Public way, from 41						Rainsford Island, Boston Harbor.	1				
Park Drive to 211 Park Drive. 1 - 85, 2 - 88 92 - 114, 93 - 111	5 21	2 1	8 8	10 10	02215 02215	Raldne Road, H.P., Public way, from opposite 24 Stonehill Road to West Boundary Road.	18	19	5	8	02136
*Quincefield Place, Dor., Private way, from 5 Quincefield Street to southwesterly.	7	10	7	3	02125	<b>Raleigh Street,</b> B.P., Public way, from Back Street between Charlesgate West and Deerfield Street to 632 Beacon Street.	5	10	8	1	02215
<b>Quincefield Street,</b> Dor., Public way, from 44 Humphreys Street to opposite 15 Wendover Street.	7	10	7	3	02125	<b>Ralston Road,</b> Dor., H.P., Public way, from 66 Greenfield Road to 67 Oakcrest Road opposite 126 Taunton Avenue.	18	5	5	8	02126
*Quincy Court, B.P., Private way, from 185 North Street to southeasterly.	3	1	1	1	02113	Ralwood Road, H.P., Public way, from opposite 24 Ralston Road to 27 Ranley Road.	18	5	5	8	02126
*Quincy Place, Rox., Private way, from 23 Quincy Street to southwesterly.	12	6	7	10	02121	<b>Rambler Road,</b> W.R., Public way, from 1051 Centre Street to approximately 581 feet northwesterly.	19	2	6	6	02130
<b>Quincy Street,</b> Rox., Dor., Public way, from 316 Bowdoin Street to 434 Warren Street. 1 - 75, 2 - 76 81 - 209, 86 - 170	12 13	6 1	7 7	10 3	02121 02121	Ramsdell Avenue, H.P., W.R., Public way, from opposite 687 Hyde Park Avenue to opposite 70 Navarre Street.	18	8	5	8	02130
174 - 264 211 - 291 266 - 372, 303 - 401	13 14 15	4 1 1	7 4 3	3 3 3	02121 02121 02125	Ramsey Street, Dor., Public way, from 780 Dudley Street to opposite 7 Hamlet Street.	7	10	7	3	02125
374 - 500 403 - 497	15 15	4 3	3 3	3 3	02125 02125	*Rand Place, Rox., Private way, from 38 Rand Street to northeasterly.	13	1	7	3	02125
<b>Quinn Way</b> , W.R., Public way, from 1996 Centre Street to approximately 550 feet southeasterly and northeasterly.	20	14	6	6	02132	Rand Street, Rox., Public way, from between 9 and 18 Brookford Street to 21 Julian Street.	13	1	7	3	02125
<b>Quint Avenue,</b> Bri., Public way, from 190 Brighton Avenue to 39 Glenville Avenue.						*Randlett Place, Rox., Private way, from 9 Brookford Street to southeasterly.	13	4	7	3	02125
1 - 61 2 - 78	21 21	6 5	9 9	4 4	02134 02134	Randolph Street, B.P., Public way, from 439 Albany Street to 518 Harrison Avenue.	3	7	2	1	02118
63 - 75 *Radcliffe Road, Bri., Private way, from 61	21	7	9	4	02134	Ranelegh Road, Bri., Public way, from 73 Hobart Street to 29 Riverview Road.	22	1	9	4	02135
Quint Avenue to northwesterly. Odd Even	21 21	6 7	9 9	4 4	02134 02134	<b>Range Road,</b> Dor., Public way, from opposite 2020 Dorchester Avenue to 40 Mercier Avenue.	17	4	3	7	02124
Radcliffe Road, Dor., H.P., Public way, from 112 Greenfield Road to 43 Tileston Street.	10		_	0		<b>Rangeley Street,</b> Dor., Public way, from 409 Gallivan Boulevard to 10 Milton Street.	16	11	3	7	02124
1 - 101, 2 - 72 76 - 100	18 18	6 5	5 5	8 8	02126 02126	Ranley Road, Dor., H.P., Public way, from 78 Greenfield Road to 11 Ralwood Road.	18	5	5	8	02126
<b>Radcliffe Street</b> , Dor., Public way, from 12 Carmen Street to 95 Harvard Street.	14	2	4	3	02121	Ransom Road, Bri., Public way, from 18 Claymoss Road to 15 Colborne Road.	21	11	9	4	02135
Radford Lane, Dor., from 29 Carruth Street to the M.B.T.A. Railroad. Public way, from 29 Carruth Street to opposite 69 Bushnell Street.						<b>Raven Street,</b> Dor., Public way, from 39 Crescent Avenue to approximately 449 feet southwesterly.	13	7	3	3	02125
*Private way, from 69 Bushnell Street to the M.B.T.A. Railroad.	16	8	3	7	02124	Ravenna Road, W.R., Public way, from 11 Cerdan Avenue to 224 Weld Street.	20	6	6	6	02131
<b>*Radford Place,</b> H.P., Private way, from 1348 River Street to approximately 233 feet southeasterly.	18	18	5	8	02136	<b>Rawson Street,</b> S.B., Public way, from 96 Boston Street to approximately 300 feet southeasterly.	7	8	2	5	02125

Street	Wd	Prec	Dist	PWI	D Zip	Street	Wd	Prec	Dist	PWI	D Zip
<b>Rawston Road,</b> W.R., Public way, from opposite 31 Ethel Street to 165 Metropolitan Avenue.	18	10	5	6	02131	<b>Reed Street,</b> B.P., Rox., Public way, from Melnea Cass Boulevard between Harrison Avenue and Washington Street to 70					
<b>Raymond Street,</b> Bri., Public way, from 269 Everett Street to 144 Franklin Street.	22	2	9	4	02134	Northampton Street. <b>Note;</b> the portion of Reed Street, at Melnea Cass Boulevard, is not accessible.	8	3	7	10	02118
<b>Raynes Road,</b> H.P., Public way, from 8 Prospect Street to approximately 220 feet southeasterly.	18	16	5	8	02136	<b>Reedsdale Street,</b> Bri., Public way, from 78 Brighton Avenue to 100 Linden Street and at the rear of 1197 Commonwealth Avenue.					
<b>Raynor Circle,</b> Rox., Public way, from 81 Ruggles Street to 159 Ruggles Street.	9	4	7	10	02120	Odd Even	21 21	5 3	9 9	4 4	02134 02134
*Readfield Place, Dor., Private way, from 47 West Cottage Street to northeasterly.	8	5	7	3	02125	Regal Street, Bri., Public way, from 45 North Crescent Circuit to 52 South Crescent Circuit.	22	4	9	4	02135
<b>Reading Street,</b> Rox., Public way, from 100 Hampden Street to 39 Island Street.	8	3	7	10	02119	<b>Regan Road,</b> Dor., Public way, from opposite 9 Galty Avenue to opposite 31 Range Road.	17	4	3	7	02124
Readville Street, H.P., Public way, from 1724 River Street at Neponset Valley Parkway to						<b>Regent Circle,</b> W.R., Private way, from 47 Burroughs Street to northeasterly.	19	5	6	10	02130
100 West Milton Street. 1 - 59, 2 - 51 58 - 170, 69 - 173	18 18	19 20	5 5	8 8	02136 02136	*Regent Place, Rox., Private way, from 19 Regent Street to northwesterly.	12	1	7	10	02119
<b>Realton Road,</b> W.R., Public way, from 366 Weld Street to Willowdean Avenue at 8						*Regent Square, Rox., Private way, from 82 Regent Street to southeasterly.	12	3	7	10	02119
<ul> <li>Parklawn Road.</li> <li>Rector Road, Dor., from 633 River Street to the M.B.T.A. Railroad.</li> <li>Public way, from 633 River Street to 119 Hollingsworth Street.</li> <li>*Private way, from 119 Hollingsworth Street to the M.B.T.A. Railroad.</li> <li>Note; the private portion of Rector Road, runs parallel, with Greenfield Road Footway to the M.B.T.A. Railroad.</li> </ul>	20	19	6	6	02132	<ul> <li>Regent Street, Rox., from 101 Dale Street to opposite 136 Warren Street.</li> <li>Public way, from 101 Dale Street to Circuit Street between Fenwick Place and Herman Street and after an interval, from 63 Alpine Street to opposite 136 Warren Street.</li> <li>*Private way, from 63 Alpine Street to Circuit Street between Fenwick Place and Herman Street.</li> <li>1 - 77, 2 - 66</li> </ul>	12	1	7	10	02119
Odd Even	18 18	4 5	4 5	8 8	02126 02126	70 - 124 85 - 125	12 9	3 5	7 7	10 10	02119 02119
<b>Reddy Avenue,</b> H.P., Public way, from 917 River Street to approximately 192 feet northwest of Frazer Street at the Wesley G.						Regina Road, Dor., Public way, from 54 Alpha Road to 464 Washington Street. Regis Road, Dor., Public way, from 1525 Blue	17	3	4	7	02124
Ross Playground. 1 - 89, 2 - 90 97 - 149, 98 - 150	18 18	15 8	5 5	8 8	02136 02136	Hill Avenue to 820 Cummins Highway. Remington Street, Dor., Public way, from 212	18	21	5	7	02126
Redfield Street, Dor., Public way, from	10	0	5	0	02130	Centre Street to opposite 41 Nixon Street. Rena Street, Bri., Public way, from 258 North	16	3	3	7	02124
William T. Morrissey Boulevard at 410 Neponset Avenue at Neponset Circle to opposite 118 Walnut Street at Water Street.	16	10	3	7	02122	Harvard Street to approximately 17 feet northeast of Travis Street.	22	1	9	4	02134
<b>*Redford Street,</b> Bri., Private way, from 75 Brainerd Road to 1322 Commonwealth Avenue.						<b>Rendall Road,</b> W.R., Public way, from opposite 152 Church Street to opposite 366 Weld Street.	20	19	6	6	02132
Odd Even	21 21	8 5	9 9	4 4	02134 02134	<b>Renfrew Street</b> , Rox., Public way, from Eustis Street between Harrison Avenue and Washington Street to 1115 Harrison Avenue.	8	4	7	10	02119
<b>Redgate Road,</b> W.R., Public way, from 15 Emmonsdale Road to near 132 St. Theresa Avenue.	20	14	6	6	02132	<b>Reservation Avenue,</b> H.P., Private way, from Commonwealth Road to Ruskin Road.	18	8	5	8	02136
<b>Redlands Road,</b> W.R., Public way, from 3 Alameda Road to 1765 Centre Street. 1 - 111, 2 - 108 114 - 142, 115 - 141	20 20	18 20	6 6	6 6	02132 02132	<b>Reservation Road,</b> H.P., Public way, from between 1531 and 1587 Hyde Park Avenue to Smith Field Road within the Stony Brook Reservation.					
Red Pine Road, H.P., Public way, from 85 Milton Avenue to approximately 260 feet	10	16	F	0	02126	1 - 49, 2 - 50 65 - 189, 66 - 272 195 - 257	18 18 18	18 19 12	5 5 5	8 8 8	02136 02136 02136
southwesterly. <b>Redwood Street,</b> Dor., Public way, from 271		16	5	8	02136	<b>Reservoir Road,</b> Bri., Public way, from 2496 Beacon Street to the Boston and Brookline					
Centre Street to 12 Whitten Street.	16	4	3	7	02122	Boundary Line.	21	16	9	4	02167

Street	Wd	Prec	Dist	PWI	) Zip	Street	Wd	Prec	Dist	PW	D Zip
<b>Reverend Anthony Ciao Footway,</b> E.B., Public way, from between and opposite 86 and 102 Bremen Street to Gove Street at the rear of 120 Orleans Street.	1	3	1	9	02128	*Richard B. Ross Way, B.P., Private way, from 1325 Boylston Street to 70 Van Ness Street.	5	2	8	10	02215
Reverend Francis X. Coppens Square, Dor., at the junction of Adams Street, Bowdoin Street and Church Street.		3/4	3	3	02128	<b>Richards Street,</b> S.B., Public way, from A Street between Iron Street and West First Street to the South Boston Haul Road.	6	1	2	5	02210
<b>Reverend James J. Murphy Footway,</b> Bri., Public way, from 101 Nonantum Street to 78Tremont Street.	22	4	9	4	02135	Richardson Street, Bri., Public way, from opposite 11 Mackin Street to 482 Western Avenue.	22	5	9	4	02135
<b>Reverend James L. McGovern Footbridge,</b> Dor., passing over William T. Morrissey Boulevard near Boston College High School.						Richfield Park, Dor., Public way, from 51 Richfield Street to approximately 185 feet southwesterly.	15	2	4	3	02125
Note; this footbridge, is under the care, control and custody of the D.C.R. Reverend John M. Chmielinski Square,	13	3	3	3	02125	<b>Richfield Street,</b> Dor., Public way, from 315 Columbia Road at Columbia Terrace to 27 Olney Street. 1 - 29, 2 - 32	15	1	3	3	02125
S.B., at the junction of General William H. Devine Way and General Lawrence J. Logan Way.	7	6/	2	5	02127	31 - 81, 44 - 83 * <b>Rich-Hood Avenue,</b> H.P., Private way, from	15	2	4	3	02125
<b>Reverend Richard A. Burke Street,</b> S.B., Public way, from 266 Dorchester Street to 109 Mercer Steet. 2 - 32, 7	7	5	2	5	02127	<ul><li>124 Summit Street to southeasterly.</li><li>Richmere Road, Dor., Public way, from 739 Cummins Highway to 97 Greenfield Road.</li></ul>	18 18	16 21	5 5	8	02136 02126
19 - 65, 40 - 64 Reverend Robert M. Costello Place, Dor.,	7 7	6	2	5	02127	<b>Richmond Place,</b> B.P., Private way, from opposite 30 Parmenter Street to northeasterly.	3	3	1	1	02113
Private way, from 30 Minot Street to southeasterly. Revere Street, B.P., Public way, from	16	10	3	7	02122	<b>Richmond Street</b> , B.P., Public way, from 101 Atlantic Avenue to 275 Hanover Street. 1 - 125, 2 - 118	3	1	1	1	02109
Embankment Road between Pinckney Street and West Hill Place to 47 Irving Street. 1 - 93, 2 - 94 96 - 142, 97 - 141	5 5	4 5	8 8	1 1	02114 02114	130 - 154, 135 - 155 <b>Richmond Street,</b> Dor., Public way, from 1049 Adams Street to 1100 Washington Street.	-	3 13	3	1 7	02109 02124
<b>Revere Street,</b> W.R., Public way, from 8 Alveston Street to Roanoke Avenue opposite 36 Elm Street.	19	6	6	2	02130	Richmond Street Entrance, Dor., from opposite 2171 Dorchester Avenue to 90 Richmond Street.	17	15	5	,	02124
<b>Rexford Street,</b> Dor., Public way, from 1537 Blue Hill Avenue to 876 Cummins Highway. Odd	18	21	5	7	02126	Note; this is a pathway, passing through Dorchester Park. Richview Street, Dor., Public way, from 75	17	13	3	7	02124
Even Rexhame Street, W.R., Public way, from 292	18	4	4	7	02126	Hillsdale Street to 87 Hillsdale Street.	16	11	3	7	02124
Belgrade Avenue to 41 Colberg Avenue. <b>Reynold Road,</b> H.P., Public way, from 60	20	8	5	6	02131	<b>Richwood Street,</b> W.R., Public way, from 1913 Centre Street to 66 Montview Street.	20	12	6	6	02132
Chesterfield Street to 35 Como Road. <b>Reynolds Court,</b> B.P. <b>Note;</b> see Monsignor Reynolds Court.	18	20	5	8	02136	<b>Ricker Terrace,</b> Bri., Public way, from 11 Cufflin Street to the Boston and Newton Boundary Line.	22	4	9	4	02135
<b>Reynolds Way</b> , B.P. <b>Note</b> ; see Monsignor Reynolds Way.						<b>Rickerhill Road,</b> W.R., Public way, from 197 Manthorne Road to approximately 68 feet northeast of Brucewood Street.	•	•			
<b>Rhoades Street,</b> Dor., Public way, from 1155 Blue Hill Avenue to between 668 and 676 Morton Street.	14	14	3	7	02124	1 - 9, 2 - 36 15 - 37	20 20	20 19	6 6	6 6	02132 02132
*Rhoda Street, W.R., Private way, from 1698 Centre Street at the West Roxbury Parkway to	•	_		_		<ul><li>Ridge Road, Bri., Private way, from 116 Dustin Street to 139 Murdock Street.</li><li>Ridge Street, W.R., Public way, from 172</li></ul>	22	6	9	4	02135
11 Colbert Street. <b>Rice Street,</b> Dor., Public way, from near 34 Taylor Street to 59 Walnut Street.	20 16	7 10	6 3	6 7	02132 02122	Brown Avenue to 171 Sycamore Street. 1 - 37, 2 - 50 47 - 51	19 19	10 13	5 5	2 2	02131 02131
<b>Rich Street,</b> Dor., Public way, from opposite 157 Delhi Street to 169 West Selden Street.	18	2	4	7	02126	*Ridgecrest Drive, W.R., Private way, from opposite 10 Mann Street to 5114 Washington	.,	10	ĩ	-	02101
*Richard Terrace, Dor., Private way, from 39 Wentworth Street to approximately 161 feet northwesterly.	17	8	4	7	02124	Street. <b>*Ridgecrest Terrace,</b> W.R., Private way, from	20	3	6	6	02132
norunwesterry.	1/	0	4	1	02124	near 33 Ridgecrest Drive to approximately 450 feet southeasterly.	20	3	6	6	02132

Street	Wd 1	Prec	Dist	PWI	) Zip	Street	Wd	Prec	Dist	PWI	D Zip
<b>Ridgemont Street,</b> Bri., Public way, from 47 Gordon Street to approximately 136 feet southwest of 9 Eleanor Street.	21		0		00104	<b>River Street Terrace,</b> H.P., Private way, from 946 River Street to approximately 370 feet southeasterly.	18	15	5	8	02136
1 - 47 2 - 64, 63	21 21	6 9	9 9	4 4	02134 02134	*Riverbank Place, Dor., Private way, from Gillespie's Lane to 430 River Street.	18	1	4	7	02126
<b>Ridgeview Avenue,</b> Dor., Public way, from 295 River Street to approximately 83 feet northeast of 18 Donwood Terrace.	18	4	4	7	02126	<b>Riverdale Road,</b> Dor., Private way, from southeast of 23 Desmond Road, running parallel with the Neponset River Reservation					
<b>Ridgeway Lane</b> , B.P., Public way, from 138 Cambridge Street to Derne Street between Hancock Street and Temple Street.	3	6	1	1	02114	to southwest of 15 Duxbury Road, running parallel with the Neponset River Reservation.	18	1	4	7	02126
Ridgewood Street, Dor., Public way, from 36 Draper Street to 90 Topliff Street. Odd	15	5	4	3	02122	<ul><li>Riverdale Street, Bri., Public way, from 52 Raymond Street to 203 Western Avenue.</li><li>Rivermoor Street, W.R., from Gardner Street</li></ul>	22	2	9	4	02134
Even	15	7	3	3	02122	at 59 Charles Park Road to approximately 1,493 feet southwesterly.					
<b>Ridlon Road,</b> Dor., H.P., Public way, from 118 Blake Street to 645 Cummins Highway. 1 - 65, 2 - 70 71 - 79	18 18	6 21	5 5	8 8	02126 02126	Public way, from Gardner Street at 59 Charles Park Road to approximately 734 feet southwesterly.					
<b>*Riley Road,</b> H.P., Private way, from 236 Neponset Valley Parkway to 45 Sierra Road.	18	20	5	8	02136	*Private way, from the end of the public way to approximately 759 feet southwesterly.	20	5	6	6	02132
<b>Rill Street</b> , Dor., from 97 Hancock Street to southwest of opposite 14 Ware Street. Public way, from 97 Hancock Street to 14 Ware Street. Private way, from opposite 14 Ware Street to	15		3		02125	Riverside Square, H.P., from 760 Metropolitan Avenue to 976 River Street. Public way, from 760 Metropolitan Avenue to approximately 525 feet northeasterly and after an interval, from a point approximately 150 feet southeast 976 River Street to 976 River Street.					
southwesterly. <b>Ring Road,</b> B.P., Private way, from the Hynes Auditorium to northeasterly, running parallel with Boylston Street, in front of the Prudential Center and from Boylston Street to		4		3		*Private way, from a point approximately 525 feet northeast of 760 Metropolitan Avenue to a point approximately 150 feet southeast of 976 River Street.	18	15	5	8	02136
Huntington Avenue. <b>Ringgold Street,</b> B.P., Public way, from	4	2	2	1	02115	<b>Riverview Road,</b> Bri., Public way, from 14 Brooks Street to 234 Parsons Street.	22	11	9	4	02135
opposite 1 Hanson Street to opposite 68 Waltham Street.	3	7	2	1	02118	<b>Riverway</b> , Rox., from near 259 Brookline Avenue at Pilgrim Road opposite Fenway to opposite 914 Huntington Avenue.					
<b>Ripley Road,</b> Dor., Public way, from 43 Harvard Street to 24 Vassar Street.	14	2	4	3	02121	<b>Note;</b> this is a park road, under the care, control and custody of the D.C.R.					
<b>Risley Road,</b> W.R., Public way, from 101 Hackensack Road to the Boston and Brookline Boundary Line.	20	6	6	6	02167	100 - 314 352 - 396	4 10	10 4	8 8	10 10	02215 02215
<b>Rita Road,</b> Dor., Public way, from 597 Gallivan Boulevard to opposite 52 St.						Roach Street, Dor., Public way, from 1175 Dorchester Avenue to 142 Pleasant Street.	15	4	3	3	02125
Brendan Road. Ritchie Street, Rox., Public way, from 1542	16	12	3	7	02124	Roanoke Avenue, W.R., Public way, from 16 Alveston Street to opposite 36 Elm Street and opposite 3 Revere Street.	19	6	6	2	02130
Columbus Avenue to 42 Marcella Street. 1 - 17, 2 - 18 19 - 107 20 - 108	11 11 11	4 2 1	6 7 7	10 10 10	02119 02119 02119	<b>*Roanoke Road,</b> H.P., Private way, from near 97 Wood Avenue to northwest of 121 Pleasantview Street.					
<b>River Street,</b> B.P., Public way, from 70 Beacon Street to Public Alley No. 301.	5	5	8	1	02108	50 - 116, 111 - 115 59 - 107	18 18	8 6	5 5	8 8	02126 02126
<b>River Street,</b> Dor., H.P., Public way, from 1141 Washington Street to the Boston and						<b>Robbart Lane,</b> H.P., Private way, from opposite 69 Prospect Street to southeasterly.	18	16	5	8	02136
Dedham Boundary Line. 1 - 141, 2 - 100 102 - 514, 143 - 249 295 - 633, 520 - 644	17 18 18	14 1 4	3 4 4	7 7 7/8	02126 02126 02126	<b>Robert Street,</b> W.R., Public way, from opposite 22 Belgrade Avenue to 902 South Street. 1 - 9, 2 - 8	20	2	5	6	02131
637 - 811, 654 - 830 815 - 853 838 - 1070, 857 - 1067	18 18	5 6 15	5 5 5	8 8 8	02126 02126 02136	14 - 104, 15 - 97 <b>Robert S. Peabody Circle,</b> W.R., from	20	4	5	6	02131
1072 - 1178, 1073 - 1141 1145 - 1267, 1182 - 1378 1275 - 1299 1306 - 1445 1382 - 1916, 1455 - 1915	18 18 18 18 18	13 18 13 12 19	5 5 5 5 5	8 8 8 8	02136 02136 02136 02136 02136	Franklin Park Road to Glen Lane near and opposite 640 Blue Hill Avenue. <b>Note;</b> this circle, is within Franklin Park, it is under the care, control and custody of the Boston Parks and Recreation Department.	12	7	7	2	02130

Street	Wd	Prec	Dist	PWI	D Zip	Street	Wd	Prec	Dist	PW	D Zip
*Roberts Place, H.P., Private way, from 39 West Milton Street to southwesterly.	18	20	5	8	02136	<b>Rockledge Street,</b> Rox., Public way, from 64 Lambert Avenue to 9 Thornton Street.	9	5	7	10	02119
<b>Robeson Street,</b> W.R., Public way, from 70 Forest Hills Street to 32 Sigourney Street.	11	7	6	2	02130	<b>Rockmere Street,</b> Dor., Public way, from 26 Caspian Way to 15 Grampian Way.	13	10	3	3	02125
Robey Street, Dor., Public way, from 53 Marshfield Street to approximately 263 feet						<b>*Rockmount Street,</b> Dor., Private way, from 12 Puritan Avenue to 10 Rock Terrace.	15	2	4	3	02121
southwest of opposite 52 East Cottage Street. 1 - 71, 2 - 72 77 - 105, 78 - 104	8 8	6 5	7 7	3 3	02119 02119	<b>Rockne Avenue,</b> Dor., Public way, from 553 Gallivan Boulevard to 61 Hill Top Street.	16	12	3	7	02124
<b>Robin Street,</b> W.R., Public way, from 105 La Grange Street to approximately 133 feet northeast of 392 Park Street.	20	10	6	6	02132	<b>Rockvale Circle,</b> W.R., Public way, from 3430 Washington Street to approximately 570 feet southeasterly.	11	7	6	6	02130
<b>Robin Hood Street,</b> Dor., Public way, from 14 Hartford Street to opposite 40 Magnolia						*Rockview Place, W.R., Private way, from 10 Rockview Street to southeasterly.	19	4	6	2	02130
Street. Odd Even	13 13	2 4	7 7	3 3	02125 02125	<b>Rockview Street,</b> W.R., Public way, from 44 Green Street to 57 Spring Park Avenue. 1 - 25, 2 - 70	19	4	6	2	02130
<b>Robinson Street,</b> Dor., Public way, from 161 Adams Street to 31 Draper Street.	15	9	3	3	02122	49 - 91 78 - 118, 93 - 115	19 19	5 6	6 6	$\frac{1}{2}$	02130 02130
<b>Robinwood Avenue,</b> W.R., Public way, from 536 Centre Street to opposite 40 Rockview Street. 1 - 107, 40, 40A, 42, 48	19	5	6	2	02130	<b>Rockville Park</b> , Rox., from 162 Warren Street to approximately 225 feet northeasterly and from 188 Warren Street to approximately 350 feet southeasterly to approximately 38 feet					
2 - 108, Except for above and below addresses. 66, 72	19 19 19	4 5	6 6	2 2 2	02130 02130 02130	northeasterly. Public way, from 162 Warren Street to approximately 225 feet northeasterly and from 188 Warren Street to approximately 350					
<b>Robken Road,</b> W.R., Public way, from 15 Hazelmere Road to opposite 44 Selwyn Street.	20	1	5	6	02131	feet southeasterly. *Private way, from a point approximately 225 feet northeast of 162 Warren Street to	10	1	7	10	02110
<b>*Rock Avenue,</b> Dor., Private way, from 229 Norfolk Street to northwesterly.	17	7	4	7	02124	approximately 38 feet northeasterly. <b>*Rockway Street</b> , Dor., Private way, from 61	12	1	7	10	02119
*Rock Road, Dor., H.P., Private way, from 158 Greenfield Road to southwesterly.	18	6	5	8	02126	Regis Road to 19 Rexford Street. Rockwell Street, Dor., Public way, from 90	18	21	5	7	02126
*Rock Terrace, Dor., Private way, from 63 Olney Street to Rockmount Street. Odd	15	2	4	2	02121	Milton Avenue to 801 Washington Street. Odd Even	17 17	8 10	4 4	7 7	02124 02124
Even	15 14	2 1	4 4	3 3	02121	<b>Rockwood Street,</b> W.R., Public way, from 295 Pond Street to the Boston and Brookline					
Rockdale Street, Dor., Public way, from 853 Cummins Highway to 11 Rector Road.	18	4	4	8	02126	Boundary Line. Rockwood Terrace, W.R., Public way, from	19	2	6	2	02130
Rockford Street, Dor., Public way, from 15 Clifton Street to 504 Dudley Street. Odd	8	6	7	3	02119	29 Rockwood Street to approximately 480 feet easterly and southerly.	19	2	6	2	02130
Even *Rock Hill Road, W.R., Private way, from 12 Paul Gore Street to 38 Paul Gore Street.	8 19	5	7 6	3	02119 02130	<b>Rocky Nook Terrace,</b> W.R., Public way, from 46 Glen Road to approximately 260 feet northeasterly.	11	7	6	2	02130
*Rockingham Avenue, W.R., Private way,	19	1	0	2	02130	Rodman Street, W.R., Public way, from 65 Patten Street to 170 Wachusett Street.	19	7	6	2	02130
from 5095 Washington Street to approximately 315 feet northwesterly. <b>Rockingham Road,</b> Dor., Public way, from	20	3	6	6	02132	*Rodney Street, Bri., Private way, from 667 Cambridge Street to northeasterly.	21	6	9	4	02135
711 Cummins Highway to 125 Greenfield Road.	18	21	5	8	02126	<b>Rogers Street,</b> S.B., Public way, from 374 Dorchester Street to 32 General William H. Devine Way.	7	6	2	5	02127
<b>Rockland Avenue,</b> Rox., Public way, from 43 Dale Street to 20 Rockland Street.	12	3	7	10	02119	Rogers-Crowley Way, S.B. Note; see Crowley-Rogers Way.					
<b>Rockland Street,</b> Rox., Public way, from 95 Dale Street to Kensington Park near 3 Sherman Street.	12	1	7	10	02110	<b>Rogers Park Avenue,</b> Bri., Public way, from opposite 120 Foster Street to 217 Lake Street. 1 - 17 2 - 66	22	8	9	4	02135
1 - 27, 2 - 8 10 - 124, 29 - 91	12 12	1 3	7 7	10 10	02119 02119	2 - 66 21 - 65	22 22	10 9	9 9	4 4	02135 02135
<b>Rockland Street,</b> W.R., Public way, from 5290 Washington Street to the Boston and Dedham Boundary Line.	20	15	6	6	02132	<b>Roland Street,</b> Chsn., Public way, from the M.B.T.A. Railroad to the Boston and Somerville Boundary Line.	2	7	1	1	02129

Street	Wd	Prec	Dist	PW	D Zip	Street	Wd	Prec	Dist	PW	D Zip
<b>Rollins Place,</b> B.P., Private way, from 25 Revere Street to northwesterly.	5	4	8	1	02114	Rosemont Street, Dor., Public way, from 496 Adams Street to opposite 74 Train Street.					
*Rollins Street, B.P., Private way, from between 519 and 535 Harrison Avenue to	2	-	2		00110	Odd Even	16 16	7 5	3 3	7 7	02122 02122
1310 Washington Street. *Romar Terrace, Rox., Private way, from 140	3	7	2	1	02118	<b>Rosemont Street</b> , H.P., Public way, from 107 Taunton Avenue to 19 Tileston Street.	18	5	5	8	02126
Cedar Street to southwesterly. *Romsey Circle, Dor., Private way, from 29	11	1	7	10	02119	<b>Roseway</b> , W.R., Public way, from 470 Centre Street to approximately 506 feet	10	2	6	2	02120
Romsey Street to southwesterly. Romsey Street, Dor., Public way, from 1002	13	8	3	3	02125	southeasterly. Rosewood Street, Dor., Public way, from 837	19	3	6	2	02130
Dorchester Avenue to opposite 115 Sydney Street.	13	8	3	3	02125	Cummins Highway to 27 Rector Road. Roslin Street, Dor., Public way, from 60	18	4	4	8	02126
<b>Ronald Street,</b> Dor., from 9 Brinsley Street to the M.B.T.A. Railroad.						Ocean Street to between 726 and 740 Washington Street.	17	9	4	7	02124
Public way, from 9 Brinsley Street to approximately 88 feet southeast of 23 Morse Street.						<b>Roslindale Avenue,</b> W.R., Public way, from 784 West Roxbury Parkway between Nikisch Avenue and Orange Street to approximately					
*Private way, from the end of the public way to the M.B.T.A. Railroad.	14	4	4	3	02121	90 feet northeast of 107 Albano Street. 68 - 128, 73 - 151	20	2	5	6	02131
<b>Ronan Street</b> , Dor., Public way, from 26 Bellevue Street to approximately 378 feet southeasterly.	15	4	3	3	02125	132 - 288, 155 - 289 <b>*Roslyn Place,</b> W.R., Private way, from 151	20	9	5	6	02131
<b>Rosa Street</b> , H.P., Public way, from 943 River Street to approximately 580 feet						Chestnut Avenue to northwesterly. <b>*Ross Place,</b> S.B., Private way, from 130 O	19	1	6	2	02130
northwesterly at the Wesley G. Ross Playground.	10		_	0	00106	Street to easterly. *Ross Road, Dor., Private way, from 546	6	9	2	5	02127
1 - 91, 2 - 110 99 - 151, 118 - 166	18 18	15 8	5 5	8 8	02136 02136	Gallivan Boulevard to 176 Minot Street. *Ross Way, B.P.	16	9	3	7	02124
<b>Rosaria Street,</b> Dor., Public way, from 59 Chickatawbut Street to 89 Oakton Avenue.	16	9	3	7	02122	Note; see Richard B. Ross Way.					
Rosebery Road, Dor., H.P., Public way, from 86 Greenfield Road to 98 Taunton Avenue. Odd	18	6	5	8	02126	Rosselerin Road, Dor., Public way, from 40 Daly Street to opposite 112 Train Street.	16	7	3	7	02122
Even	18	5	5	8	02120	Rosseter Street, Dor., Public way, from 96 Bowdoin Avenue to 39 Eldon Street.	14	4	4	3	02121
<b>Roseclair Street</b> , Dor., Public way, from 256 Boston Street to 857 Dorchester Avenue at 39 Mt. Vernon Street.	7	9	2	3	02125	Rossmore Road, W.R., Public way, from 281 Forest Hills Street to 3520 Washington Street.	11	8	6	2	02130
<b>Rosecliff Street,</b> W.R., Public way, from opposite 130 Kittredge Street to 4374 Washington Street.	18	10	5	6	02131	<b>Roswell Street,</b> Rox., Public way, from 63 Langdon Street between George Street and Norfolk Avenue opposite Cedric Street to opposite 89 Shirley Street.	8	6	7	3	02119
<b>Rosecliff Terrace,</b> W.R., Public way, from 29 Rosecliff Street to approximately 235 feet southwesterly.	18	10	5	6	02131	*Rougemont Place, Rox., Private way, from opposite 1926 Columbus Avenue near 22 West Walnut Park to southwesterly.	11	4	7	10	02119
<b>Rosedale Street,</b> Dor., Public way, from 533 Washington Street to 73 Whitfield Street.	17	3	4	7	02124	Round Hill Street, Rox., Public way, from 60 Day Street to 81 Walden Street.	10	6	6	10	02130
<b>Rose Garden Circle,</b> Bri., Public way, from 242 Foster Street to approximately 233 feet southeasterly.	22	9	9	4	02135	<b>*Rowe Court,</b> W.R., Private way, from 134 Rowe Street to 148 Rowe Street.	19	10	5	2	02131
<b>Roseglen Road,</b> H.P., Public way, from 59 Birchcroft Road to approximately 210 feet northeasterly.	18	6	5	8	02126	Rowe Street, W.R., Public way, from 161 Brown Avenue to opposite 71 Seymour Street.	19	10	5	2	02131
<b>Roseland Street,</b> Dor., Public way, from 1735 Dorchester Avenue to opposite 43 Samoset Street.	16	3	3	7	02124	Rowell Street, Dor., Public way, from 65 Cushing Avenue to 90 Hancock Street. Odd	13	6	3	3	02125
<b>Rosemary Street,</b> W.R., Public way, from 158 South Street to approximately 510 feet southeasterly at the M.B.T.A. Railroad.	11	10	6	2	02130	Even <b>*Rowen Court,</b> W.R., Private way, from 13 Union Avenue to northwesterly.	13 11	5 7	7 6	3 2	02125 02130
<b>*Rosemere Court,</b> W.R., Private way, from between 12 and 24 Florence Street to approximately 125 feet northeasterly.	19	10	5	2	02131	Rowena Street, Dor., Public way, from opposite 35 Bushnell Street to 21 Carruth Street.	16	8	3	7	02124
approximately 125 feet normedisterry.	.,	10	5	-	02101		10	0	5	,	0212

Street	Wd	Prec	Dist	PWI	) Zip	Street	Wd	Prec	Dist	PWI	D Zip
<b>*Rowe's Wharf</b> , B.P., Private way, from Atlantic Avenue between East India Row and Seaport Boulevard opposite High Street.	3	6	1	1	02110						
<b>Rowley Street,</b> Dor., Public way, from 94 Houghton Street to Worrell Street near Pope's Hill Street.	16	5	3	7	02122	Rumford Road, W.R., from 367 Baker Street to 106 Sanborn Avenue. Public way, from 367 Baker Street to 96 Chesbrough Road.					
Roxana Street, H.P., Public way, from 1467 River Street to opposite 27 Sunnyside Street.	18	19	5	8	02136	*Private way, from 89 Chesbrough Road to 106 Sanborn Avenue. 1 - 19	20	5	6	6	02132
<b>Roxbury Court,</b> Rox., Public way, from 55 Malcolm X Boulevard and Roxbury Street to approximately 238 feet northeasterly.	9	5	7	10	02120	2 - 20 23 - 37, 24 - 32	20 20 20	17 13	6 6	6 6	02132 02132 02132
<b>Roxbury Street,</b> Rox., Public way, from Anita Terrace to Malcolm X Boulevard and after an interval, from near 55 Malcolm X Boulevard to 2343 Washington Street. 1 - 321, 2 - 286	9	5	7	10	02119	<ul> <li>Rundel Park, Dor., from 297 Ashmont Street to near 40 Elmer Road.</li> <li>Public way, from 297 Ashmont Street to approximately 253 feet southeasterly.</li> <li>*Private way, from the end of the public way to near 40 Elmer Road.</li> </ul>	16	8	3	7	02124
292 - 316	11	1	, 7	10	02119	*Running Brook Road, W.R., Private way,	10	0	5	,	02121
<b>Roxton Street,</b> Dor., Public way, from 150 Glenway Street to 99 Greenwood Street.	14	2	4	3	02121	from 69 Woodley Avenue to opposite 136 Woodley Avenue.	20	3	6	6	02132
Royal Street, Bri., Public way, from opposite 53 Coolidge Road to near 500 Lincoln Street. Odd Even	22 22	1 2	9 9	4	02134 02134	<b>Rusfield Street</b> , Rox., Public way, from near 32 Allerton Street to 953 Massachusetts Avenue.	8	6	7	10	02119
<b>Royce Road,</b> Bri., Public way, from 29 Brainerd Road to 1246 Commonwealth Avenue.	21	5	9	4	02134	Rushmore Street, Bri., from 97 Academy Hill Road to 28 Mt. Vernon Street. Public way, from 97 Academy Hill Road to approximately 420 feet northwesterly.					
<b>Roys Street,</b> Rox., Public way, from 18 Chestnut Avenue to 39 Lamartine Street.	10	7	6	2	02130	*Private way, from the end of the public way to 28 Mt. Vernon Street.	22	9	9	4	02135
<b>Roy Smith Bridge,</b> Dor., that portion of the Southeast Expressway, over the Neponset River, connecting with the Sargent William G. Walsh Memorial Expressway. <b>Note;</b> this bridge, is under the care, control and custody of the MassDOT.						<ul> <li>Ruskin Road, H.P., Private way, from 1 Farrar Avenue at 129 Wood Avenue to 99 Farrar Avenue.</li> <li>Note; the portion of Ruskin Road, from 99 Farrar Avenue to approximately 125 feet northerly, is open to public travel.</li> </ul>	18	8	5	8	02136
<b>Rozella Street,</b> Dor., Public way, from 440 Adams Street to opposite 15 Elmdale Street.	16	5	3	7	02122	<b>Ruskin Street</b> , W.R., Public way, from 225 Corey Street to between 608 and 634 Weld Street.	20	20	6	6	02132
<b>Ruffing Street,</b> H.P., Public way, from 25 Lodgehill Road to 161 Sherrin Street.	18	22	5	8	02136	<b>Ruskindale Road,</b> H.P., Public way, from opposite 40 Ralston Road to 122 Wood Avenue.					
<b>Rugby Road,</b> Dor., Public way, from 677 Cummins Highway to 149 Greenfield Road. 1 - 23, 2 - 46	18	21	5	8	02126	1 - 165, 2 - 164 171 - 211, 172 - 210	18 18	6 5	5 5	8 8	02126 02126
25 - 41 <b>Rugdale Road,</b> Dor., Public way, from 14	18	6	5	8	02126	Russell Street, Chsn., Public way, from 27 Auburn Street to 36 Pearl Street. 1 - 15, 2 - 16	2	5	1	1	02129
Valley Road to 1020 Washington Street. Odd	17	13	3	7	02124	15B - 49 18 - 120, 93 - 119	$\frac{1}{2}$	6 6	1 1	1 1	02129 02129
Even	17	4	3	7	02124	51 - 91 1/2	$\frac{2}{2}$	5	1	1	02129
<b>Rugg Road,</b> Bri., Public way, from 84 Braintree Street to 441 Cambridge Street.	22	2	9	4	02134	<b>Russett Road</b> , W.R., Public way, from 10 Esther Road to the Boston and Brookline					
<b>Ruggles Court,</b> Rox., Public way, from opposite 13 Ruggles Street to approximately 259 feet southwesterly.	9	5	7	10	02119	Boundary Line. 1 - 75, 2 - 76 80 - 180, 83 - 185	20 20	7 19	6 6	6 6	02132 02132
Ruggles Street, Rox., Public way, from opposite 499 Huntington Avenue to 1175						Rustic Road, W.R., Public way, from 205 Bellevue Street to 52 Emmonsdale Road.	20	14	6	6	02132
Tremont Street opposite Whittier Street and after an interval, from opposite 1155 Tremont Street at Columbus Avenue to 2193 Washington Street.						Rustlewood Road, W.R., Public way, from 194 Corey Street to approximately 390 feet southwesterly.	20	18	6	6	02132
1 - 237, 148 - 238 2 - 40 42 - 144	9 9 9	4 5 5	7 7 7	10 10 10	02119 02119 02120	Ruth Street, E.B., Public way, from Brigham Street to 210 Marginal Street and 195 Webster Street.	1	1	1	9	02128
245 - 379, 250 - 380	4	9	7	10	02115						

Street	Wd	Prec	Dist	PW	D Zip	Street	Wd	Prec	Dist	PW	D Zip
Rutherford Avenue, Chsn., Public way, from						<b>Rutland Street,</b> B.P., Public way, from 692 Tremont Street to near 1601 Washington Street.					
New Rutherford Avenue near City Square to						Odd	9	1	2	1	02118
31 Union Street and after an interval, from						Even	9	2	7	1	02118
New Rutherford Avenue near West School Street to 24 Cambridge Street at Sullivan Square.						Rutledge Street, W.R., Public way, from 56 Bellevue Street to 167 Park Street.					
1 - 269, 2 - 330	2	1	1	1	02129	1 - 29, 2 - 12	20	11	9	6	02132
277 - 419	2	6	1	1	02129	16 - 30	20	14	9	6	02132
350 - 628, 425 - 627 <b>*Ruthven Park</b> , Rox., Private way, from 71	2	7	1	1	02129	<b>Ruxton Road,</b> Dor., Public way, from 63 Ridlon Road to 21 Rugby Road.					
Ruthven Street to southwesterly.	12	9	7	10	02121	Odd	18	21	5	8	02126
Runven Succe to sounwesterry.	12	,	/	10	02121	Even	18	6	5	8	02126
<b>Ruthven Street,</b> Rox., Public way, from 55 Elm Hill Avenue to 346 Walnut Avenue. 1 - 25, 2 - 106 53 - 187, 122 - 198	12 12	8 9	7 7	10 10	02121 02121	<b>Ryan Road,</b> Bri., Public way, from near 15 Keenan Road to approximately 96 feet northeasterly and approximately 150 feet southwesterly.	22	12	9	4	02135
Rutland Square, B.P., Public way, from 488 Columbus Avenue to 705 Tremont Street.	4	4	7	1	02118	<b>Ryder Hill Road,</b> Bri., Public way, from 128 Brayton Road to approximately 176 feet	22	4	9	4	02135
						southwesterly.	22	4	9	4	02133



Street	Wd	Prec	Dist	PWI	) Zip	Street	Wd	Prec	Dist	PWI	) Zip
Sachem Street, Rox., Public way, from 61 Calumet Street to 80 Parker Hill Avenue. 1 - 19, 2 - 12	10	3	8	10	02120	Sanborn Avenue, W.R., Public way, from opposite 18 Tarleton Road to 366 Vermont Street.					
16 - 42, 35 - 41 46 - 80, 47 - 81	10 10	5 4	8 8	10 10	02120 02120	1 - 139, 64 - 140 2 - 60 143 - 153, 144 - 154	20 20 20	13 5 17	6 6 6	6 6 6	02132 02132 02132
Sackville Street, Chsn., Public way, from 277 Bunker Hill Street to 354 Medford Street.	2	5	1	1	02129	Sanderson Place, Bri., Public way, from 30 Faneuil Street to approximately 345 feet	20	17	0	0	02132
Saco Street, Dor., Public way, from 12 Neponset Avenue to approximately 297 feet northeasterly.	16	2	3	7	02122	southwesterly. Sandgrav Road, Chsn., Public way, from New	22	12	9	4	02135
Safford Street, H.P., Public way, from 612 Metropolitan Avenue to 175 Wood Avenue.	18	- 8	5	8	02122	Rutherford Avenue opposite 46 Rutherford Avenue to approximately 365 feet southwesterly.	2	1	1	1	02129
Sagamore Street, Dor., Public way, from 72 Savin Hill Avenue to opposite 52 Sudan						*Sandpiper Lane, W.R., Private way, from Kingbird Road to Osprey Way.	2 14	9	4	7	02129
Street. 1 - 31, 2 - 50 35 - 49	13 13	9 10	3 3	3 3	02125 02125	Sanford Street, Dor., Public way, from 49 Cedar Street to 1221 Washington Street.		14	3	, 7	02124
51 - 75, 54 - 74 Salcombe Street, Dor., Public way, from 108	13	8	3	3	02125	*Sanford Street, H.P., Private way, from 64 Vallaro Road to the Boston and Dedham	1,		5	,	02120
Cushing Avenue to 125 Stoughton Street. Odd Even	13 13	6 9	3 3	3 3	02125 02125	Boundary Line. Odd Even	18 18	19 20	5 5	8 8	02136 02136
Salem Street, B.P., Public way, from 42 Charter Street to near 46 Cross Street between	15	7	5	5	02125	Sanger Street, S.B., Public way, from 474 East Eighth Street to 447 East Seventh Street.	7	3	2	5	02130
Endicott Street and Hanover Street. 1 - 169, 2 - 76	3	3	1	1	02113	San Juan Street, B.P., Public way, from 385 Shawmut Avenue to 419 Shawmut Avenue.	, 9	1	2	1	02127
78 - 134 136 - 160 162 - 202, 171 - 211	3 3 3	4 3 2	1 1 1	1 1 1	02113 02113 02113	Santuit Street, Dor., Public way, from 9 Roseland Street to 156 Welles Avenue.	16	3	-	7	02124
Salem Street, Chsn., Public way, from 102 High Street to 271 Main Street.	2	6	1	1	02129	Saranac Street, Dor., Public way, from 740 Adams Street to 155 Minot Street.	16	9	3	7	02122
Salem Street Avenue, Chsn., Public way, from 108 High Street to 8 Salem Street.	2	6	1	1	02129	Saratoga Place, E.B., Private way, from opposite 13 Saratoga Street to northwesterly.	1	6	1	9	02128
<b>*Salem Hill Court,</b> Chsn., Private way, from opposite 7 Holden Row to 8 Pearl Street.	2	6	1	1	02129	Saratoga Street, E.B., Public way, from Central Square at 235 Meridian Street to the					
<b>*Salerno Place,</b> S.B., Private way, from 528 East Seventh Street to northerly.	7	2	2	5	02127	Boston and Winthrop Boundary Line. 1 - 259, 2 - 258 301 - 601, 302 - 586	1 1	6 10	1 1	9 9	02128 02128
Salina Road, Dor., Public way, from 5 Pope's Hill Street to 12 Southwick Street.	16	7	3	7	02122	588 - 864, 603 - 863 865 - 979, 866 - 986 992 - 1276, 993 - 1275	1 1 1	11 13 12	1 1 1	9 9 9	02128 02128 02128
<b>*Salisbury Park</b> , Dor., Private way, from 111 Park Street to northwesterly.	16	1	3	7	02122	*Sargent Crossway, W.R., Private way, from 329 Perkins Street to the Boston and	1	12	1	,	02128
Salman Street, W.R., Public way, from 39 Crosstown Avenue to opposite 43 Fairlane Road.	20	15	6	10	02132	Brookline Boundary Line. Sargent Square, Rox., at the junction of the	19	3	6	2	02146
Salt Lane, B.P., Public way, from Creek Square at Scott Alley to 25 Union Street.	3	6	1	1	02108	entrance to Franklin Park, Seaver Street and Walnut Avenue.	12	8	7	2	02130
Salutation Street, B.P., Public way, from 372 Commercial Street to 439 Hanover Street.	3	1	1	1	02109	Sargent Street, Dor., Public way, from 51 Hartford Street to 94 Howard Avenue.	13	4	7	3	02125
Sammett Avenue, W.R., Public way, from Toppan Avenue to approximately 290 feet northerly and approximately 260 feet						<b>Sargent's Wharf</b> , B.P., Private way, from opposite 266 Commercial Street at the end of Eastern Avenue.	3	1	1	1	02109
southerly. Samoset Street, Dor., Public way, from 167	18	7	5	2	02131	Sargent William G. Walsh Memorial Expressway, Dor., the portion of the Southeast Expressway, from its connection					
Centre Street to 144 Welles Avenue. *Samuel Morse Way, Chsn., Private way,	16	3	3	7	02124	with the General Casimir Pulaski Skyway to the Roy Smith Bridge.					
from 25 Corey Street to 66 Decatur Street.	2	2	1	1	02129	Note; this expressway, is under the care, control and custody of the MassDOT.					
						Saunders Street, Bri., Public way, from 587 Cambridge Street to 78 North Beacon Street.	21	6	9	4	02134

Street	Wd	Prec	Dist	PWI	) Zip	Street	Wd	Prec	Dist	PW	D Zip
<ul><li>Savannah Avenue, Dor., from 118 Almont Street to 700 Cummins Highway.</li><li>Public way, from 118 Almont Street to 25</li></ul>						Schiller Road, W.R., Public way, from 37 Rockland Street to the Boston and Dedham Boundary Line.	20	15	6	6	02132
Monterey Avenue and after an interval, from a point approximately 124 feet northeast of between 57 and 75 Messinger Street to 700						Schiller Street, Rox., Public way, from 188 Heath Street to 91 Minden Street.	10	6	6	10	02130
Cummins Highway. *Private way, from near 20 Monterey Avenue to a point approximately 124 feet northeast of between 57 and 75 Messinger Street.						Schirmer Road, W.R., Public way, from 128 Church Street to 121 Willow Street. 1 - 89, 2 - 88 92 - 126	20 20	19 18	6 6	6 6	02132 02132
1 - 137, 2 - 132 136 - 250, 139 - 249	18 18	3 21	5 5	7 7	02126 02126	93 - 125	20	20	6	6	02132
Saville Street, W.R., Public way, from 334 Park Street and 45 Woodard Road to 201 Stratford Street.	20	11	ć	ſ	00100	School Street, B.P., Public way, from 58 Tremont Street to 283 Washington Street. Note; there is a branch to School Street, from 10 School Street to 315 Washington Street.	3	6	1	1	02108
Odd Even	20 20	11 10	6 6	6 6	02132 02132	<b>School Street,</b> Bri., Private way, from 46 South Waverly Street to southwesterly.	22	5	9	4	02135
Savin Street, Rox., Public way, from opposite 270 Blue Hill Avenue to 390 Warren Street.	12	6	7	10	02119	School Street, Chsn., Public way, from	22	3	9	4	02155
Savin Hill Avenue, Dor., Public way, from 80 Pleasant Street to and then around Savin Hill						between 220 and 230 Bunker Hill Street to 231 Main Street. 1 - 21	2	1	1	1	02129
to 432 Savin Hill Avenue. <b>Note;</b> the bridge, crossing over the Southeast						2 - 22 26 - 90, 27 - 91	$\frac{1}{2}$	6 5	1	1	02129 02129
Expressway and the M.B.T.A. Railroad, is know as the John T. Marr Bridge, this bridge, is under the care, control and custody of the MassDOT.						School Street, Dor., Public way, from 70 Harvard Street at Thane Street to 427 Washington Street.	17	1	4	3	02124
1 - 37 2 - 82	15 13	4 9	3 3	3 3	02125 02125	School Street, Rox., W.R., Public way, from					
39 - 81 83 - 389, 84 - 432	15 13	6 10	3 3	3	02125 02125	between 170 and 186 Amory Street to 427 Walnut Avenue.					
Savin Hill Court, Dor., Public way, from 371 Savin Hill Avenue to approximately 258 feet	15	10	5	5	02125	1 - 91, 2 - 90 94 - 188, 95 - 179	11 11	5 4	7 6	2 2	02119 02119
northeasterly.	13	10	3	3	02125	*School Street Place, W.R., Private way, from 16 Cleaves Street to 37 School Street.	11	5	7	2	02119
Savin Hill Lane, Dor., Private way, from 249 Savin Hill Avenue to southeasterly.	13	10	3	3	02125	*School House Court, Chsn., Private way, from Charles Street Place to approximately	2	7	1	1	02120
*Savin Hill Terrace, Dor., Private way, from 225 Savin Hill Avenue to southeasterly.	13	10	3	3	02125	177 feet southeasterly. *Schortmann's Terrace, W.R., Private way,	2	7	1	1	02129
Savoy Street, B.P., Public way, from 495 Harrison Avenue to 1284 Washington Street.	3	7	2	1	02118	from opposite 27 Goethe Street to 65 Rockland Street.	20	15	6	6	02132
Sawyer Avenue, Dor., Public way, from 95 Cushing Avenue to 85 Pleasant Street. 1 - 113, 20 - 78	13	9	3	3	02125	*Schrepel Place, S.B., Private way, from 550 East Third Street to northerly.	6	5	2	5	02127
80 - 114 *Sawyer Terrace, Bri., Private way, from 66	13	6	3	3	02125	Schroeder Plaza, Rox., near 1199 Tremont Street between Prentiss Street and Ruggles Street.					
Ashford Street to approximately 258 feet northeasterly.		_				<b>Note;</b> this is the location of the City of Boston Police Headquarters.	9	4	7	10	02120
1 - 15, 16 - 20 2 - 12	21 21	3 4	9 9	4 4	02134 02134	*Schubert Street, W.R., Private way, from 4629 Washington Street to approximately 256 foot parthugatorly at the Watt Boxhum					
Saxton Street, Dor., Public way, from 67 Romsey Street to 84 Savin Hill Avenue.	10	10	2	2	00105	feet northwesterly at the West Roxbury Parkway.	20	9	5	6	02131
1 - 83, 58 - 76 2 - 56 87 - 115, 90 - 120	13 13 13	10 9 8	3 3 3	3 3 3	02125 02125 02125	Schuyler Street, Rox., Public way, from 515 Blue Hill Avenue to 90 Elm Hill Avenue.	12	7	7	10	02121
Saybrook Street, Bri., Public way, from 102 Dustin Street to 218 Market Street.	22	6	9	4	02135	*Science Drive, Bri., Private way, from Academic Way to Stadium Road.	22	1	9	4	02134
*Saybrook Terrace, Bri., Private way, from 18 Saybrook Street to northeasterly.	22	6	9	4	02135	Scollay Square, B.P., Public way, from Court Street and Tremont Street to Somerset Street	2	6	1	1	02114
<b>*Sayward Place,</b> S.B., Private way, from opposite 19 Woodward Street to northeasterly.	7	5	2	5	02127	and Sudbury Street. <b>Scotia Street,</b> Rox., Public way, from 40 Dalton Street to St. Cecilia Street.	3	6	1 8	1	02114 02115
Sayward Street, Dor., Public way, from opposite 61 Bird Street to 468 Columbia			_	-		Scott Alley, B.P., Public way, from Creek	4	6			
Road.	15	1	3	3	02125	Square at Salt Lane to 24 North Street.	3	6	1	1	02108

Street	Wd	Prec	Dist	PWI	) Zip	Street	Wd	Prec	Dist	PW	D Zip
<b>*Scott Place,</b> S.B., Private way, from 708 East Fifth Street to northerly.	6	8	2	5	02127	Sedalia Road, Dor., Public way, from 80 Beaumont Street to opposite 90 Elmer Road.	16	8	3	7	02124
Scottfield Road, Bri., Public way, from 1356 Commonwealth Avenue to 208 Kelton Street.	21	8	9	4	02134	Sedgwick Street, W.R., Public way, from 25 John A. Andrew Street to 34 South Street. 1 - 119, 100 - 120	19	6	6	2	02130
Scribner Road, H.P., Public way, from 57 Sunnyside Street to approximately 194 feet northwesterly.	18	19	5	8	02136	2 - 88 <b>*Seeanar Road,</b> W.R., Private way, from 164	19	9	6	2	02130
Seaborn Street, Dor., Public way, from 74 Centre Street to 45 Kenwood Street.	17	6	4	7	02124	Florence Street to approximately 654 feet northeasterly.	19	13	5	2	02131
<b>*Seafood Way,</b> S.B., Private way, from Fid Kennedy Avenue to northeasterly.	6	1	2	5	02210	Sefton Street, Dor., H.P., Public way, from 196 Greenfield Road to 33 Mariposa Street.	18	6	5	8	02126
Seager Court, Bri., Private way, from 16 Faneuil Street to southwesterly.	22	12	9	4	02135	Segel Street, W.R., Public way, from 267 Chestnut Avenue to approximately 230 feet northwesterly.					
<b>Seaport Boulevard</b> , B.P., S.B., Public way, from 440 Atlantic Avenue to D Street at 212 Northern Avenue.						Odd Even	19 19	4 6	6 6	2 2	02130 02130
Note; the portion of Seaport Boulevard, from B Street to D Street at 212 Northern Avenue, is under the care, control and custody of the M.P.A.	3	6	1	5	02210	<ul> <li>Selden Street, Dor., Public way, from 105 Milton Avenue to between 920 and 952 Morton Street.</li> <li>Selkirk Road, Bri., Public way, from 69</li> </ul>	17	10	4	7	02124
<b>Seaport Lane,</b> S.B., Private way, from Congress Street between D Street and World Trade Center Avenue to 200 Seaport	3	0	1	5	02210	Chiswick Road to 143 Kilsyth Road. 1 - 25, 2 - 24 44 - 58, 45 - 63	21 21	14 13	9 9	4 4	02146 02146
Boulevard. Note; this lane, is under the care, control and custody of the M.P.A.	6	1	2	5	02210	*Selma Street, E.B., Private way, from 93 Gladstone Street to 98 Orient Avenue.	1	13	1	9	02128
Searle Road, W.R., Public way, from 84 La Grange Street to opposite 78 Maplewood		10				Selwyn Street, W.R., from opposite 50 Farquhar Street to Morrison Street at the rear of 16 Weld Street.					
Street. Seattle Street, Bri., Public way, from 163	20	10	6	6	02132	Public way, from opposite 50 Farquhar Street to 2 Robken Road. *Private way, from 1 Robken Road to					
Cambridge Street to approximately 398 feet northwest of 46 Hopedale Street.	22	1	9	4	02134	Morrison Street at the rear of 16 Weld Street. 1 - 131, 66 - 132 2 - 64	20 20	1 4	5 5	6 6	02131 02131
<b>*Seaver Place,</b> B.P., Private way, from 263 Tremont Street to opposite 80 Warrenton Street.	5	1	2	1	02116	Seminary Street, Chsn., Public way, from 12 Austin Street to opposite 16 Lawrence Street.	2	1	1	1	02129
Seaver Square, Rox., at the junction of Cabot Street and Ruggles Street.	9	4	7	10	02120	Seminole Street, Dor., H.P., Public way, from 575 Cummins Highway to opposite 99 Wood	10		~	0	00106
Seaver Street, Dor., Rox., Public way, from 37 Erie Street to 366 Walnut Avenue. 2 - 44	12	8	7	10/2	02121	Avenue. Semont Road, Dor., Public way, from 1740	18	6	5	8	02126
52 - 88 94 - 304 and Franklin Park.	12 12	9 7 3	7 7	10/2 10/2	02121 02121	Dorchester Avenue to opposite 30 St. Marks Road. *Senator Bolling Circle, W.R., Private way,	16	4	3	7	02124
315 - 365, 324 - 364 380 - 432, 381 - 431 Seaver Street, E.B., Public way, from 403	14 14	6	4 4	3 3	02121 02121	from 367 Harvard Street to 401 Harvard Street.	14	9	4	7	02124
Sumner Street, D.D., Fublic way, from 403 Sumner Street to 188 Webster Street. Seaverns Avenue, W.R., Public way, from 672	1	1	1	9	02128	Senders Court, H.P., Public way, from 48 Dietz Road to approximately 450 feet			_		
Centre Street to between 1 and 30 Elm Street. Sea View Avenue, E.B., Public way, from	19	6	6	2	02130	southeasterly and southwesterly. Sentry Hill Place, B.P., Private way, from 79	18	19	5	8	02136
opposite 20 Drumlin Road to 99 Orient Avenue.	1	14	1	9	02128	Revere Street to northeasterly. Service Place, Rox., Public way, from	5	4	8	1	02114
*Sea View Terrace, Dor., Private way, from 349 Savin Hill Avenue to northeasterly.	13	10	3	3	02125	Theodore A. Glynn Way at the rear of 133 Southampton Street to approximately 146 feet northwesterly.	8	6	7	1	02118
Second Avenue, Chsn., Private way, from Sixth Street between First Avenue and Third Avenue to Sixteenth Street between First Avenue and Third Avenue.	2	2	1	1	02129	Service Road, E.B., from Lovell Street to Neptune Road. Note; this road, is under the care, control and custody of the MassDOT	1	10	1	9	02128
Second New Way, H.P., Public way, from 1 Nott Street opposite 87 Fairmount Avenue to Walnut Street.	18	13	5	8	02136	Seventh Street, Chsn., Public way, from First Avenue between Ninth Street and Sixthe					
wantut Succi.	10	13	5	0	02130	Street to 38 Third Avenue.	2	2	1	1	02129

Street	Wd 1	Prec	Dist	PWI	) Zip	Street	Wd	Prec	Dist	PWD	) Zip
Sewall Street, Rox., Public way, from 19 Delle Avenue to 1466 Tremont Street.	10	2	8	10	02120	Sheafe Street, B.P., Public way, from 160 Salem Street to between 19 and 31 Snow Hill					
<b>*Sexton Court,</b> Dor., Private way, from 227 Boston Street to northwesterly.	7	9	2	3	02125	Street. Odd Even	3 3	2 3	1 1	1 1	02113 02113
Seymour Road, W.R., Private way, from opposite 6 Banks Street to 354 Corey Street.	20	17	6	6	02132	*Sheafe Street, Chsn., Private way, from 12 Cook Street to opposite 7 Cook Street Court.	2	5	1	1	02129
Seymour Street, W.R., Public way, from 25 Brown Avenue to near 1017 Canterbury Street.	19	10	5	8	02131	Sheffield Road, W.R., Public way, from 96 Selwyn Street to 22 Walter Street.	20	1	5	6	02131
Shabazz Way, Rox., Public way, from opposite 15 Bethune Way to 1130 Harrison Avenue.	8	4	7	10	02119	Shelby Street, E.B., Public way, from 313 Lexington Street to 472 Saratoga Street. 1 - 19, 2 - 20 21 - 41, 22 - 38	1 1	9 10	1 1	9 9	02128 02128
<b>Shafter Street,</b> Dor., Public way, from opposite 25 Vassar Street to 5 Waterlow Street.	14	2	4	3	02121	Sheldon Street, W.R., Public way, from 100 Cummins Highway to opposite 53 Prospect Avenue.	19	10	5	2	02131
Shandon Road, W.R., Public way, from 15 Franklin Hill Avenue to 45 Franklin Hill Avenue.	14	9	4	7	02124	Shenandoah Street, Dor., Public way, from opposite 76 Carruth Street to Wessex Street.	16	11	3	7	02124
Shanley Street, Bri., from 446 Washington Street to southwesterly at Rogers Park.	14	,	т	,	02124	*Shepard Court, H.P., Private way, from 211 Reservation Road to northeasterly.	18	12	5	8	02136
Public way, from 446 Washington Street to approximately 283 feet southwesterly. *Private way, from the end of the public way						<b>Shepard Place,</b> Bri., Private way, from 41 Shepard Street to northwesterly.	22	3	8	4	02135
to southwesterly at Rogers Park. Shannon Street, Bri., Public way, from 63	22	10	9	4	02135	Shepard Street, Bri., Public way, from 89 Union Street to 256 Washington Street.	22	3	8	4	02135
Union Street, D.I., Fuble way, from 05 Union Street to 230 Washington Street. Sharon Court, E.B., Private way, from 186	22	3	9	4	02135	Shepard Way, Bri., Private way, from 36 Shepard Street to southeasterly.	22	3	8	4	02135
Havre Street, Dor., Public way, from 13	1	6	1	9	02128	Shepherd Avenue, Rox., Public way, from 824 Huntington Avenue to approximately 160 feet southerly.	10	4	8	10	02115
Allston Street to approximately 324 feet northeasterly at the M.B.T.A. Railroad.	17	6	4	7	02124	Shepton Street, Dor., Public way, from 1782 Dorchester Avenue to 51 Florida Street.	16	6	3	7	02124
*Shattuck Street, Rox., Private way, from Binney Street between Children's Way and Francis Street to southeasterly.	4	10	8	10	02115	<b>*Shepton Terrace,</b> S.B., Private way, from 679 East Eighth Street to southerly.	7	1	2	5	02127
Shaughnessy Square, Rox. Note; see Herbert P. Shaughnessy Square.						<b>Sherbrook Street,</b> W.R., Public way, from 560 La Grange Street to 189 Temple Street.	20	12	6	6	02132
Shaw Street, W.R., Public way, from 180 La Grange Street at 4 Brier Road to 14 Sparrow			_			7 - 23, 8 - 24 37 - 59, 58 <b>*Sheridan Place,</b> Rox., W.R., Private way,	20 20	12 13	6 6	6 6	02132
Street. Shawmut Avenue, B.P., Rox., Public way,	20	10	6	6	02132	from 97 Forbes Street to 100 Sheridan Street. Sheridan Square, B.P., Rox., at the junction of	19	1	6	2	02130
from 51 Roxbury Street at Malcolm X Boulevard to 330 Tremont Street. 1 - 209	5	1	2	1	02118	Albany Street, Rox., W.R., Public way, from	8	2/3	2/7	10	02119
2 - 208 211 - 333, 212 - 346 335 - 453, 348 - 452	3 3 9	8 7 1	2 2 2 2	1 1 1	02118 02118 02118	376 Centre Street to 115 Chestnut Avenue. *Sherman Court, S.B., Private way, from 273	19	1	6	2	02130
454 - 534, 457 - 533 535 - 675, 540 - 676	9 9	2 3	7 7	1 10	02118 02118	Athens Street to 338 West Broadway. *Sherman Road, W.R., Private way, from	6	3	2	5	02127
677 - 753, 686 - 750 757 - 839, 762 - 840 <b>Shawmut Street,</b> B.P., Public way, from 69 Church Street to Coconut Grove Lane.	9 9 5	4 5 1	7 7 2	10 10 1	02119 02119 02116	Independence Drive at the Boston and Brookline Boundary Line to the Boston and Brookline Boundary Line. 107 - 135, and all of the even numbers.	20	20	6	6	02167
Shawsheen Road, E.B., from 124 Bayswater Street to the M.B.T.A. Railroad. Public way, from 124 Bayswater Street to 1129						*Sherman Square, Chsn., Private way, from near 3 Mystic Avenue between Dorrance Street and Sherman Street.	2	7	1	1	02129
Saratoga Street and after an interval, from 127 Barnes Avenue to approximately 147 feet northeasterly at the M.B.T.A. Railroad. *Private way, from 1132 Saratoga Street to				-		*Sherman Street, Chsn., Private way, from near 3 Mystic Avenue at Sherman Square to the Boston and Somerville Boundary Line.	2	7	1	1	02129
127 Barnes Avenue.	1	12	1	9	02128	Sherman Street, Rox., Public way, from 17 Dale Street to 10 Rockland Street at Kensington Park	12	3	7	10	02119

Street	Wd	Prec	Dist	PW	D Zip	Street	Wd	Prec	Dist	PWI	) Zip
<ul> <li>*Sherman Street, W.R., Private way, from 61 Hawthorne Street to 182 Poplar Street.</li> <li>Sherrin Street, H.P., from 95 Dale Street to</li> </ul>	19	10	5	6	02131	<b>Sierra Road,</b> H.P., from 284 Neponset Valley Parkway to 20 Riley Road. Public way, from 284 Neponset Valley					
opposite 18 Magee Street. Public way, from opposite 18 Magee Street to 779 Beechmont Street and after an interval, from a point approximately 68 feet southwest						Parkway to approximately 200 feet northeasterly. *Private way, from the end of the public way to 20 Riley Road.	18	20	5	8	02136
of 127 Windham Road to a point approximately 111 feet northeast of 120 Windham Road. *Private way, from opposite 779 Beechmont Street to a point approximately 68 feet southwest of 127 Windham Road and after an interval, from a point approximately 111 feet						Sigourney Street, W.R., Public way, from opposite 79 Glen Road to 495 Walnut Ave at Peter Parley Road. 1 - 25, 2 - 66 From 27 Sigourney Street to Walnut Avenue, on the southeasterly side of Sigourney Street only.	11 12	7 7	6 7	2	02130 02130
northeast of 120 Windham Road to 95 Dale Street.	18	22	5	8	02136	Silber Way, B.P., Public way, from Back Street					
*Sherwood Court, Rox., Private way, from 8 Shetland Street to 121 Shirley Street.	8	6	7	3	02119	between Deerfield Street and Granby Street to 595 Commonwealth Avenue.	5	10	8	1	02215
Sherwood Street, W.R., Public way, from 140 Cummins Highway to between 205 and 213	19					Silloway Street, Dor., Public way, from 7 Mather Street to between 115 and 125 Melville Avenue.	16	3	3	7	02124
Florence Street. Shetland Street, Rox., Public way, from 176		10	5	2	02131	*Silva Place, Rox., Private way, from 30 Hazelwood Street to southwesterly.	12	6	7	10	02119
Norfolk Avenue to 145 Shirley Street. Shipway Place, Chsn., Private way, from 104	8	6	7	3	02119	*Silver Place, B.P., Private way, from 151 Charles Street to easterly.	5	5	8	1	02114
First Avenue between Ninth Street and Thirteenth Street to Boston Harbor.	2	2	1	1	02129	Silver Street, S.B., Public way, from 150	-	-	Ĩ	-	
Shirley Square, Rox. Note; see Governor Shirley Square.						Dorchester Avenue to the northwesterly side of the South Boston Haul Road, then from the southeasterly side of the South Boston Haul Road to 88 B Street and after an interval,					
Shirley Street, Rox., Public way, from 490 Dudley Street to near 1033 Massachusetts Avenue.						from 233 D Street to 29 G Street. 1 - 79, 2 - 72 183 - 275, 186 - 276	6 6	1 3	2 2	5 5	02127 02127
1 - 51, 2 - 50 55 - 171, 72 - 172	8 8	5 6	7 7	3 3	02119 02119	277 - 383, 278 - 376	6	4	2	5	02127
*Short Road, W.R., Private way, from 179 Grove Street to opposite and near 19 Overlook Road.	20	15	6	6	02132	Silver Lane Way, S.B., from D Street to Northern Avenue. Note; this way, is under the care, control and custody of the M.P.A.	6	1	2	5	02210
Short Street, Chsn., Public way, from 417 Bunker Hill Street to 526 Medford Street.	2	7	1	1	02129	Silvia Court, H.P., Public way, from 42 Raldne	0	1	2	5	02210
Short Street, E.B., Private way, from opposite	2	/	1	1	02129	Road to approximately 490 feet southwesterly and southeasterly.	18	19	5	8	02136
109 Coleridge Street to northwesterly at the M.B.T.A. Railroad.	1	11	1	9	02128	*Simbroco Street, W.R., Private way, from 83 Gardner Street to approximately 413 feet		_	_		
*Short Street, Rox., Private way, from 331 Brookline Avenue to opposite and near 103						northeasterly. *Sinclair Road, Bri., Private way, from 45	20	5	6	6	02132
Pilgrim Road. Short Street Place, Chsn., Private way, from	4	10	8	10	02215	North Beacon Street to northeasterly. Sixteenth Street, Chsn., Public way, from	22	5	9	4	02134
opposite 9 Short Street to northwesterly. *Shrewsbury Road, W.R., Private way, from	2	7	1	1	02129	Chelsea Street to First Avenue.	2	2	1	1	02129
near 1305 Centre Street to 2 Veterans of Foreign Wars Parkway.	20	6	6	6	02131	Sixth Street, Chsn., Public way, from 34 First Avenue to Third Avenue.	2	2	1	1	02129
Shurland Street, W.R., Public way, from 24 Gartland Street to 23 Kenton Road.	11	7	6	2	02130	<b>Skyline Road,</b> H.P., Public way, from 69 Prospect Street to approximately 472 feet northwesterly.	18	16	5	8	02136
<b>Sidlaw Road,</b> Bri., Public way, from opposite 125 Chiswick Road to 1847 Commonwealth Avenue.	21	15	9	4	02135	<b>Slayton Way</b> , Rox., Public way, from Ritchie Street at Columbus Avenue to approximately 455 feet southerly, easterly and southerly.	11	2	7	10	02119
<b>Sidley Road,</b> W.R., Public way, from 84 Church Street to approximately 219 feet southwest of Ardmore Rd.						, , , , , , , , , , , , , , , , , , ,	-	-	-		
11 17 - 25	20 20	19 7	6 6	6 6	02132 02132						

Street	Wd ]	Prec	Dist	PWI	D Zip	Street	Wd	Prec	Dist	PWI	) Zip
Sleeper Street, S.B., Public way, from 308 Congress Street to opposite 12 Northern Avenue. Note; there is still a portion of the original Sleeper Street (before it use releasted in						<b>Soldiers Field Road Extension,</b> Bri., from Leo M. Birmingham Parkway and Western Avenue to North Beacon Street. <b>Note;</b> this is a park road, under the care,	22	12	0	4	00125
Sleeper Street (before it was relocated in "2012"), that runs parallel with the current location of Sleeper Street, (from Northern						control and custody of the D.C.R. Soley Street, Chsn., Public way, from 47 Monument Square to 55 Warren Street.	22 2	12 3	9	4	02135 02129
Avenue to below Seaport Boulevard), that is still a public way. <b>Note;</b> see Old Sleeper Street.	6	1	2	5	02210	Somerset Street, B.P., Public way, from 1 Beacon Street to 98 Cambridge Street.	2	6	1	1	02129
<b>Slocum Road,</b> W.R., Public way, from 173 Moss Hill Road to approximately 750 feet northeast and northwest of Surreyhill Lane.	19	2	6	2	02130	Songin Way, S.B. Note; see Father Anthony Songin Way.					
*Smith Court, B.P., Private way, from 46 Joy Street to westerly.	3	6	1	1	02130	<b>Sonoma Street,</b> Rox., Public way, from 108 Elm Hill Avenue to 83 Maple Street.	12	7	7	10	02121
Smith Street, Rox., Public way, from 662 Huntington Avenue to 34 Worthington Street and after an interval, from 22A St. Alphonsus	5	0	1	1	02114	<b>Sorrento Street,</b> Bri., Public way, from 177 Cambridge Street to approximately 240 feet northwesterly.	22	1	9	4	02134
Street to 673A Parker Street. 1 - 35, 2 - 148 43 - 149	10 10	2 1	8 8	10 10	02120 02120	<b>South Street,</b> B.P., Public way, from 178 Kneeland Street to Essex Street between Atlantic Avenue and Lincoln Street.	3	8	2	1	02111
Smith Way, Dor. Note; see Bishop Joe L. Smith Way.						South Street, Bri., Public way, from 225 Chestnut Hill Avenue to 1987 Commonwealth Avenue.					
Smith Field Road, H.P., from Enneking Parkway to Turtle Pond Parkway. Note; this is a park road, under the care,						Odd Even	22 21	9 16	9 9	4 4	02135 02135
control and custody of the D.C.R. Snelling Place, B.P., Private way, from 7 Hull	18 1	2/19	5	8	02136	<b>South Street,</b> W.R., Public way, from opposite 789 Centre Street to 1638 Centre Street.	10	0	6	2	02120
Street to northeasterly.	3	2	1	1	02113	1 - 61, 2 - 30 32 - 58 60 - 90, 67 - 97	19 19 11	9 6 9	6 6 9	2 2 2	02130 02130 02130
<b>Snow Place,</b> B.P., Private way, from 85 Arch Street to 82 Hawley Street.	3	6	1	1	02110	92 - 260, 101 - 249 251 - 399, 264 - 400	11 11 19	9 10 7	9 9 6	2 2	02130 02130 02130
<b>Snow Street,</b> Bri., Public way, from 39 Union Street to 212 Washington Street.	22	3	9	4	02135	401- 503, 402 - 500 502 - 534, 505 - 541 555 - 679, 562 - 680	19 19 19	7 2 11	6 6 5	2 2 2	02131 02131 02131
<b>*Snowden Way,</b> W.R., Private way, from Senator Bolling Circle to Senator Bolling Circle.	14	9	4	7	02124	702 - 760, 703 - 785 805 - 873, 810 - 990 881 - 931	20 20 20	2 4 1	5 5 5	2 6 6	02131 02131 02131
Snow Hill Street, B.P., Public way, from opposite 109 Charter Street to 101 Prince Street.						992 - 1102, 941 - 1101 <b>South Street Footway,</b> W.R., Public way, from	20	7	6	6	02131
1 - 23, 2 - 38 27 - 59, 42 - 60	3 3	3 2	1 1	1 1	02113 02113	1 Conway Street to southeasterly, under the tracks of the M.B.T.A. Railroad to the southeasterly line of the M.B.T.A. Railroad.	20	4	5	6	02131
<b>Sojourner Truth Court,</b> Rox., Public way, from Melnea Cass Boulevard between Shawmut Avenue and 63 Ruggles Street.	9	4	7	10	02120	Southampton Street, Rox., S.B., Public way, from near 573 Dorchester Avenue at Andrew Square to near 875 Massachusetts Avenue.					
<b>Solaris Road,</b> H.P., Public way, from 1903 River Street to the Boston and Dedham Boundary Line.	18	1	4	8	02136	<b>Note;</b> the portion of Southampton Street, from the M.B.T.A. Railroad near Ellery Street to the M.B.T.A. Railroad near Newmarket Square, is under the care, control and custody					
<b>Soldiers Field Place,</b> Bri., Public way, from 1550 Soldiers Field Road to approximately 720 feet southeasterly.	22	1	9	4	02134	of the MassDOT. 1 - 55 2 - 270	8 8	3 2	7 2	1 1	02118 02118
Soldiers Field Road, Bri., from the Boston University Bridge thru the Charles River Reservation to Western Avenue. Note; this is a park road, under the care, control and custody of the D.C.R. From north of Babcock Street to the		1	,	-	02134	63 - 271 289 - 399 290 - 398 400 - 436 401 - 425 438 - 508, 457 - 509	8 7 7 7 7 7	6 8 5 5 8 6	7 2 2 2 2 2 2	1 1 1 1 1 1	02118 02118 02118 02118 02127 02127 02127
Boston University Bridge. From north of Babcock Street to Everett	21	2	9	4	02134	South Bay Avenue, Rox., Public way, from 99 Atkinson Street to near 17 Moore Street.	8	2	2	1	02118
Street. From Everett Street to Western Avenue.	22 22	1 5	9 9	4 4	02163 02134	South Boston Haul Road, S.B., from Frontage Road to Northern Avenue. Note; this haul road, is under the care, control and custody of the MassDOT.					

Street	Wd	Prec	Dist	PWI	D Zip	Street	Wd	Prec	Dist	PWI	D Zip
Southbourne Road, W.R., Public way, from 43 Eastland Road to opposite 335 Hyde Park						South Quincy Place, Chsn., Private way, from 38 St. Martin Street to northwesterly.	2	7	1	1	02129
Avenue. 7 - 85, 6 - 84 95, 98	19 19	12 7	6 6	2 2	02130 02130	South Russell Street, B.P., Public way, from 206 Cambridge Street to 35 Myrtle Street. Odd	3	5	8	1	02114
South Bremen Street, E.B., Public way, from Marginal Street to between 209 and 239 Sumner Street.	1	3	1	9	02128	Even South Sydney Street, Dor., Public way, from	3	6	1	1	02114
*South Campus Drive, Bri., Private way, from North Harvard Street to Western			_			opposite 65 Bay Street to 109 Savin Hill Avenue. Southview Street, Dor., Public way, from 191	13	10	3	3	02125
Avenue. *South Cedar Place, B.P., Private way, from	22	1	9	4	02134	Southview Street, Doil, Fublic way, from 191 Savin Hill Avenue to approximately 380 feet southwesterly and southeasterly.	13	10	3	3	02125
<ul><li>18 Winchester Street to southeasterly.</li><li>South Charlame Court, Rox., Public way, from Charlame Street to approximately 160</li></ul>	5	1	2	1	02116	<b>South Walter Street,</b> W.R., Public way, from 892 South Street to 55 South Fairview Street.	20	4	5	6	02131
feet southwesterly. South Charlame Terrace, Rox., Public way,	12	5	7	10	02119	South Waverly Street, Bri., Public way, from opposite 31 Duval Street and opposite 56 Waverly Street to 94 Lincoln Street.	22	5	9	4	02135
from Charlame Street to approximately 166 feet southwesterly.	12	5	7	10	02119	South Whitney Street, Rox., Public way, from 1568 Tremont Street to approximately 162	10		0	10	
<b>South Conway Street,</b> W.R., Public way, from opposite 814 Robert Street and opposite 15 South Fairview Street to 814 South Street.	20	4	5	6	02131	feet southwesterly. <b>Southwick Street,</b> Dor., Public way, from 571 Freeport Street to 218 Neponset Avenue.	10 16	3	8	10 7	02120 02122
<b>South Crescent Circuit,</b> Bri., Public way, from 66 Breck Avenue to approximately 270 feet southeast of Regal Street.	22	4	9	4	02135	Southwood Street, Rox., Public way, from 203 Blue Hill Avenue to 48 Edgewood Street.	10	4	5 7	10	02122
Southeast Expressway, Dor., Rox. Note; see General Casimir Pulaski Skyway and Sargent William G. Walsh Memorial	22	4	7	4	02133	<b>Spalding Street,</b> W.R., Public way, from 196 South Street to approximately 326 feet southeasterly.	11	10	6	6	02130
Expressway. Souther Road, Dor., from 683 Adams Street to southwesterly.						<b>Sparhawk Street,</b> Bri., Public way, from between 715 and 731 Cambridge Street to 330 Market Street.					
Public way, from 683 Adams Street to approximately 230 feet southwesterly. Private way, from the end of the public way to						1 - 3 2 - 50, 5 - 51	22 22	6 3	9 9	4 4	02135 02135
southwesterly. Southern Avenue, Dor., Public way, from near	16	8	3	7	02122	Sparrow Street, W.R., from 222 St. Theresa Avenue to southeasterly. Public way, from 222 St. Theresa Avenue to 69					
and opposite 161 New England Avenue to 583 Washington Street. 1 - 39	17	3	4	7	02124	Partridge Street. *Private way, from 70 Partridge Street to southeasterly.	20	10	6	6	02132
2 - 138, 55 - 137 South Fairview Street, W.R., Public way,	17	5	4	7	02124	<b>Spaulding Street,</b> Dor., Public way, from opposite 37 Daly Street to 93 Train Street.	11	7	3	7	02122
from 814 South Street to near 30 South Walter Street at Fallon Field.	20	4	5	6	02131	<b>Speare Place,</b> Rox., Private way, from 10 Forsyth Street to 121 St. Stephen Street at Opera Place.	4	8	7	10	02115
South Hobart Street, Bri., Public way, from 188 Faneuil Street to 53 Oakland Street.	22	10	0	4	02135	Spectacle Island, Boston Harbor.	1				
1 - 29, 35 - 79, 50 - 80 2 - 16 20 - 46	22 22 22	10 11 12	9 9 9	4 4 4	02135 02135 02135	<b>*Speedway Avenue,</b> Bri., Private way, from McDonald Avenue to 273 Western Avenue	22	1	9	4	02134
<b>South Huntington Avenue,</b> Rox., W.R., Public way, from 451 Centre Street to 914						<b>Speedwell Street,</b> Dor., Public way, from 205 Hamilton Street to 30 Topliff Street.	15	7	3	3	02122
Huntington Avenue. 1 - 321, 2 - 246 252 - 390, 335 - 389 393 - 433, 394 - 432	10 10 19	8 9 3	8 6 6	10 2 2	02130 02130 02130	Spencer Street, Dor., Public way, from opposite 85 Harvard Street to 270 Talbot Avenue at 55 Aspinwall Road. 1 - 59, 2 - 58	17	1	4	3	02124
Southmere Road, Dor., Public way, from 15 Ledgebrook Road to opposite 295 River Street.	18	1	4	7	02126	77 - 109, 78 - 110 127 - 151, 128 - 156	17 17	3 5	4 4	7 7 7	02124 02124
South Munroe Terrace, Dor., Public way, from 151 Neponset Avenue to 104 Train						<b>Spice Street,</b> Chsn., Public way, from 44 Cambridge Street to approximately 419 feet southeasterly at the M.B.T.A. Railroad.	2	7	1	1	02129
Street. South Point Drive, Dor., Private way, from	16	7	3	7	02122	<b>Spinney Street,</b> W.R., Public way, from 78 Cowing Street to 26 Sparrow Street.	20	10	6	6	02132
opposite 401 Mt. Vernon Street to North Point Drive.	13	3	3	3	02125						

Street	Wd	Prec	Dist	PWI	) Zip	Street	Wd	Prec	Dist	PWI	D Zip
<b>Spofford Road,</b> Bri., Public way, from 1267 Commonwealth Avenue to opposite 39 Glenville Avenue. Odd Even	21 21	5 7	9 9	4 4	02134 02134	<b>St. Alphonsus Street,</b> Rox., Public way, from 122 Calumet Street to between 620 and 640 Huntington Avenue. 1 - 67, 2 - 62 73 - 123, 84 - 124 129 - 181, 130 - 182	10 10 10	1     2     3	8 8 8	10 10 10	02120 02120 02120
<b>*Sprague Place,</b> H.P., Private way, from 45 Sprague Street to northeasterly.	18	20	5	8	02136	St. Andrew Road, E.B., Public way, from	10	5	0	10	02120
<b>Sprague Street,</b> H.P., Public way, from near 113 West Milton Street to the Boston and Dedham Boundary Line.	18	20	5	8	02136	opposite 20 Annavoy Street to 22 Bayswater Street. St. Botolph Street, B.P., Rox., Public way,	1	12	1	9	02128
<b>Spring Lane,</b> B.P., Public way, from near 111 Devonshire Street to 278 Washington Street.	3	6	1	1	02109	from near 7 Harcourt Street to approximately 232 feet southwest of 10 Gainsborough Street.					
<b>Spring Lane,</b> H.P., Private way, from Reservation Avenue to southwesterly.	18	8	5	8	02136	1 - 99, 2 - 84 86 - 214, 101 - 213 229 - 295, 230 - 296	4 4 4	2 5 8	2 7 7	1 1 10	02116 02115 02115
*Spring Road, W.R., Private way, from Overlook Road at the rear of 5227 Washington Street to northwest of 251 Cottage Road.	20	15	6	6	02132	<b>St. Brendan Road,</b> Dor., Public way, from 577 Gallivan Boulevard to opposite 40 Hill Top Street.	16	12	3	7	02124
<b>Spring Street,</b> W.R., Public way, from 2105 Centre Street at Temple Street to the Boston and Dedham Boundary Line. 1 - 355, 2 - 94	20 20	5 16	6	6	02132	<ul> <li>St. Casimir Street, S.B., from 10B Flaherty Way to 201West Broadway.</li> <li>Public way, from 201 West Broadway to 44 Crowley-Rogers Way.</li> <li>*Private way, from 73 Crowley-Rogers Way to</li> </ul>					
<ul><li>102 - 354</li><li>*Springdale Street, Dor., Private way, from opposite 28 Denny Street to the southeasterly</li></ul>			6	0	02132	10B Flaherty Way. St. Cecilia Street, Rox., Public way, from 10	6	1	2	5	02127
side of the State Highway. Springer Street, S.B., Public way, from 514	13	10	3	3	02125	Belvidere Street to Boylston Street between Cambria Street and Dalton Street.	4	6	8	1	02115
East Eighth Street to 489 East Seventh Street. Spring Garden Street, Dor., Public way, from	7	2	2	5	02127	<b>St. Charles Street,</b> B.P., Public way, from 63 Chandler Street to approximately 220 feet northwesterly at the M.B.T.A. Railroad.	5	1	2	1	02116
63 Crescent Avenue to 66 Harbor View Street. <b>Spring Hill Road,</b> H.P., Public way, from 101 Highland Street to 92 Milton Avenue.	13 18	7 16	3 5	3	02125 02136	<b>St. Clare Road,</b> Dor., Public way, from between 27 and 39 Boutwell Street to approximately 197 feet northwesterly.	16	7	3	7	02122
Spring Park Avenue, W.R., Public way, from 512 Centre Street to 183 Chestnut Avenue. 1 - 81, 42 - 80 2 - 38	19 19	4	6 6	2	02130 02130	St. Cyprian's Place, Rox., Public way, from 780 Columbus Avenue to 1065 Tremont Street.	9	4	7	10	02120
<b>Springvale Avenue,</b> W.R., Public way, from 91 Spring Street to approximately 200 feet northwesterly.	20	5	6	6	02130	<b>St. Edward Road,</b> E.B., Public way, from 74 Bayswater Street to approximately 101 feet northeast of 90 Barnes Avenue at the M.B.T.A. Railroad.	1	12	1	9	02128
<b>Spring Valley Road,</b> W.R., Public way, from opposite 188 Spring Street to approximately 375 feet northwesterly.	20	5	6	6	02132	<b>St. George Street,</b> B.P., Public way, from opposite 20 East Brookline Street to 34 East Newton Street.	8	2	2	1	02118
<b>Spruce Court,</b> B.P., Private way, from 3 Spruce Street to northeasterly.	5	3	8	1	02108	St. Germain Street, Rox., Public way, from Dalton Street between Belvidere Street and					
<b>*Spruce Place,</b> B.P., Private way, from 3 Spruce Street to northeasterly.	5	3	8	1	02108	Clearway Street to 168 Massachusetts Avenue.	4	6	8	1	02115
<b>Spruce Street,</b> B.P., Public way, from 49 Beacon Street to opposite 31 Chestnut Street.	5	3	8	1	02108	<b>St. Gregory Street,</b> Dor., Public way, from 2195 Dorchester Avenue to opposite 77 Pleasant Hill Avenue.					
<b>Spurr Street,</b> Bri., Public way, from opposite 210 North Harvard Street to between 216 and 224 Western Avenue.						1 - 59, 2 - 104 61 - 103 <b>St. James Avenue,</b> B.P., Public way, from	17 17	13 4	3 3	7 7	02124 02124
Odd Even <b>St. Albans Road,</b> Rox., Public way, from 22	22 22	2 1	9 9	4 4	02134 02134	opposite 50 Arlington Street to 205 Dartmouth Street at Copley Square. 1 - 59, 2 - 60	5	1	2	1	02116
Francis Street to 779 Huntington Avenue. 1 - 9, 2 - 36 11 - 55	10 10	3 4	8 8	10 10	02115 02115	85 - 107, 116 - 152 <b>St. James Place,</b> Rox., Private way, from 62	4	2	2	1	02116
	10	•	5			St. James Street, Rox., Public way, from	12	1	7	1	02119
						opposite 138 Warren Street to between 2500 and 2570 Washington Street.	12	1	7	1	02119

Street	Wd	Prec	Dist	PWI	) Zip	Street	Wd	Prec	Dist	PWI	) Zip
St. John Street, W.R., Public way, from 612 Centre Street to opposite 96 Rockview Street. Odd	19	6	6	2	02130	St. Thomas More Road, Bri., from Chestnut Hill Driveway to 2150 Commonwealth Avenue.					
Even <b>St. Joseph Street,</b> W.R., Public way, from 206	19	5	6	2	02130	<b>Note;</b> this is a park road, under the care, control and custody of the D.C.R.	21	16	9	4	02167
Arborway to opposite 84 South Street. *St. Jude Terrace, Dor., Private way, from	11	9	6	2	02130	<b>St. William Street,</b> Dor., Public way, from opposite 10 Auckland Street to 1050 Dorchester Avenue.	13	9	3	3	02125
<ul><li>167 King Street to southeasterly.</li><li>St. Lukes Road, Bri., Public way, from 32</li></ul>	16	5	3	7	02122	Stacey Street, Chsn., Public way, from 258 Main Street to approximately 128 feet					
Brighton Avenue to 1139 Commonwealth Avenue.	21	3	9	4	02134	southwesterly. Odd	2	6	1	1	02129
<b>St. Margaret Street,</b> Dor., Public way, from 226 Boston Street to 74 Roseclair Street.	7	9	2	3	02125	Even <b>*Stack Street,</b> Chsn., Private way, from Hood	2	1	1	1	02129
<b>*St. Mark Street,</b> W.R., Private way, from 230 South Street to southeasterly at the						Park Drive to Supertest Street. Stadium Road, Bri., Private way, from North	2	7	1	1	02129
M.B.T.A. Railroad. St. Marks Road, Dor., Public way, from 505	11	10	6	2	02130	Harvard Street to Soldiers Field Road. *Stadium Road, Bri., Private way, from	22	1	9	4	02134
Adams Street to 1722 Dorchester Avenue. St. Martin Street, Chsn., Public way, from	16	4	3	7	02124	Science Drive to Western Avenue.	22	1	9	4	02134
opposite 370 Bunker Hill Street to 460 Medford Street. Note; the portion of St. Martin Street,						Stafford Street, Rox., Public way, from 82 Blue Hill Avenue to opposite 50 Dennis Street.	8	7	7	3	02119
between 24 St. Martin Street and 36 St. Martin Street, is a public stairway. St. Mary's Street, B.P., Brookline, Public way,	2	7	1	1	02129	<b>Stanbro Street,</b> H.P., Public way, from 40 Prescott Street to approximately 254 feet southeast of Meadowview Road at the Neponset River Reservation.	18	20	5	8	02136
from 728 Commonwealth Avenue to the Boston and Brookline Boundary Line.	21	1	8	10	02215	Standard Street, Dor., Public way, from	10	20	5	0	02130
<b>St. Paul's Avenue,</b> Brookline, W.R., Private way, from 35 Hopkins Road to near 464 Pond						opposite 164 River Street to 16 Woodbole Avenue.	18	1	4	7	02126
Street. <b>Note;</b> St. Paul's Avenue runs parallel with the Boston and Brookline Boundary Line. The						Standish Street, Dor., Public way, from 124 Harvard Street to 623 West Park Street.	14	2	4	3	02124
even numbered addresses are on the City of Boston side.	19	2	6	10	02130	Stanhope Street, B.P., Public way, from 144 Berkeley Street to 127 Clarendon Street.	4	2	2	1	02116
<b>St. Peter Street,</b> W.R., Public way, from 42 Boylston Street to 79 Paul Gore Street.	19	1	6	2	02130	Staniford Street, B.P., Public way, from 115 Cambridge Street to 53 Causeway Street. 1 - 137, 72 - 134	3	5	8	1	02114
<b>St. Richard Street,</b> Rox., Public way, from near and opposite 39 Walnut Avenue to approximately 350 feet southeasterly.	12	1	7	10	02119	7 - 52 Stanley Street, Dor., from near 17 Bellevue	3	6	1	1	02114
<b>St. Rose Street,</b> W.R., Public way, from 278 Arborway to 95 Jamaica Street and 159 South						Street to southwesterly. Public way, from near 17 Bellevue Street to approximately 120 feet southwest of Kane					
Street. 1 - 41, 2 - 106 45 - 131	11 11	10 9	6 6	2 2	02130 02130	Street. *Private way, from the end of the public way to southwesterly.	15	1	3	3	02125
<b>St. Stephen Street,</b> Rox., Public way, from 301 Massachusetts Avenue at 2 Westland Avenue to Speare Place at Opera Place.						Stanton Street, Dor., Public way, from opposite 32 Evans Street to 234 Norfolk Street.	17	7	4	7	02124
1 - 29 35 - 121, 2 - 122	4 4	7 8	8 7	10 10	02115 02115	<b>Stanwood Street,</b> Dor., Rox., Public way, from 424 Blue Hill Avenue to 200 Columbia Road.	14	1	4	3	02121
<b>St. Theresa Avenue,</b> W.R., from 2092 Centre Street to 120 Maplewood Street at 1 Sparrow Street.						*Stanwood Terrace, Dor., Rox., Private way, from 20 Stanwood Street to northeasterly.	14	1	4	3	02121
Public way, from 2092 Centre Street to approximately 50 feet southeast of 78 Howitt Road and after an interval, from 31 Crocker's Lane to 120 Maplewood Street at 1 Sparrow						<b>Star Street,</b> W.R., Private way, from Grew Avenue opposite Cliffmont Street to southwesterly.	18	9	5	8	02131
Street. *Private way, from a point approximately 50 feet southeast of 78 Howitt Road to 31 Crocker's Lane. 1 - 195, 150 - 186	20	5	6	6	02132	*Starbird Avenue, W.R., Private way, from a point approximately 275 feet northeast of 28 Byrd Avenue at the Stony Brook to a point approximately 213 feet southwest of 59 Charme Avenue.	18	7	5	2	02131
2 - 146 190 - 222, 205 - 225		14 10	6 6	6 6	02132 02132	Starboard Lane, S.B., from Congress Street to Silver Lane Way.					

Street	Wd	Prec	Dist	PWI	D Zip	Street	Wd	Prec	Dist	PW	D Zip
<b>Note;</b> this lane, is under the care, control and custody of the M.P.A.	6	1	2	5	02210	<b>Stock Street,</b> Dor., Public way, from 86 Minot Street to approximately 502 feet southeasterly.	16	9	3	7	02122
<b>Stark Street,</b> Chsn., Public way, from 116 Cambridge Street to opposite 52 Roland Street.	2	7	1	1	02129	Stockton Street, Dor., Public way, from 96 Milton Avenue to 825 Washington Street.	17	10	4	7	02124
<b>*Starling Street,</b> W.R., Private way, from Toucan Road to Willet Street.	20	10	6	6	02132	Stockwell Street, Rox., Public way, from opposite 15 Frawley Street to 35 Wait Street. From Frawley Street to Mission Street,					
<b>Starr Lane,</b> W.R., Public way, from 652 Centre Street to 38 Seaverns Avenue.	19	6	6	2	02130	Odd. From Mission Street to Wait Street, Odd.	10 10	4 3	8 8	10 10	02120 02120
*Starr King Court, Chsn., Private way, from 74 Medford Street to Moulton Street.	2	2	1	1	02129	Even Stone Terrace, Dor., Public way, from 235	10	4	8	10	02120
<b>State Street,</b> B.P., Public way, from Old Atlantic Avenue at Long Wharf to 208 Workington Street						Gallivan Boulevard to approximately 200 feet southeasterly.	17	4	3	7	02124
Washington Street. <b>Note;</b> State Street goes around the Old Massachusetts State House to Washington Street.	3	6	1	1	02109	*Stonecrest Road, Dor., Private way, from Harvard Street between Cummins Highway and Walk Hill Street to opposite 41 Livermore Street.	18	21	5	7	02126
Station Street, Rox., Public way, from Mindoro Street between Halleck Street and the M.B.T.A. Railroad to opposite 663B						<b>Stonehill Road,</b> H.P., Public way, from 5 Alwin Street to 19 Alwin Street.	18	19	5	8	02136
Parker Street. Stearns Road, W.R., from 5031 Washington Street to approximately 955 feet	9	4	7	10	02120	<b>Stonehill Terrace,</b> H.P., Public way, from 50 Stonehill Road to approximately 139 feet southeasterly.	18	19	5	8	02136
northwesterly. Public way, from 5031 Washington Street to						<b>Stoneholm Street,</b> Rox., Public way, from 15 Edgerly Road to 103 Norway Street.	4	6	8	10	02115
approximately 590 feet northwesterly. *Private way, from the end of the public way to approximately 365 feet northwesterly.	20	3	6	6	02132	Stonehurst Street, Dor., Public way, from 175 Hamilton Street to 24 Topliff Street. Odd	15	7	3	3	02122
<b>Stedman Street,</b> W.R., from 91 Williams Street to approximately 230 feet southwest of						Even Stonley Road, W.R., Public way, from 35	15	2	4	3	02122
35 Brookley Road. Public way, from 91 Williams Street to between 34 and 46 Rossmore Road. *Private way, from 37 Rossmore Road to						Brookley Road to approximately 435 feet southwesterly.	11	8	6	2	02130
approximately 230 feet southwest of 35 Brookley Road.	11	8	6	2	02130	Stony Brook Reservation, H.P., W.R., bounded by Brainard Street, Dedham Street, East Boundary Road, Mt. Ash Road, River Street, Torrike Road, Backward					
Steel Road, Bri. Note; see Harvey Steel Road.						Street, Town Street, Turtle Pond Parkway, Washington Street and West Boundary Road. <b>Note:</b> the Stony Brook Reservation, is under the gene generated and evented with of the DC P	19/20				
<b>*Stella Road,</b> W.R., Private way, from 875 Canterbury Street to 562 Hyde Park Avenue.	18	7	5	2	02131	the care, control and custody of the D.C.R. <b>*Storey Place,</b> W.R., Private way, from 15	18/20				
<b>Stellman Road,</b> W.R., Public way, from 84 Fawndale Road to 4100 Washington Street.	19	13	5	2	02131	Greenough Avenue to southwesterly. Storrow Memorial Drive, B.P.	19	9	6	2	02130
Sterling Square, S.B. Note; see Henry Sterling Square.						Note; see James J. Storrow Memorial Drive. Story Street, S.B., Public way, from 76 G					
*Stillings Street, S.B., Private way, from 368 Congress Street to approximately 100 feet						Street to 125 H Street. Stoughton Street, Dor., Public way, from 589	7	3	2	5	02127
northeast of Calvin Place. *Stillman Place, B.P., Private way, from 54	6	1	2	5	02210	Columbia Road to between 57 and 65 Pleasant Street at Whitby Terrace. 1 - 71	13	5	7	3	02125
Cooper Street to Cross Street between Cooper Street and Stillman Street.	3	4	1	1	02113	2 - 76 75 - 127, 78 - 156	13 7 13	5 10 6	7 7 3	3 3 3	02125 02125 02125
<b>Stillman Street,</b> B.P., Public way, from Cross Street between Endicott Street and Stillman Place to 76 Salem Street.						129 - 157 Stoughton Street Place, Dor., Public way,	13	9	3	3	02125
1 - 59, 38 - 56 2 - 34	3 3	4 3	1 1	1 1	02113 02113	from 57 Stoughton Street to approximately 152 feet southwesterly.	13	5	7	3	02125
*Stimson Road, W.R., Private way, from opposite 227 Cottage Road to 71 Stimson Street.	20	15	6	6	02132	*Stoughton Terrace, Dor., Private way, from 92 Stoughton Street to northeasterly.	13	6	3	3	02125
Stimson Street, W.R., Public way, from Crosstown Avenue to between 285 and 287						<b>Stow Road,</b> Dor., Public way, from 17 Tiverton Road to approximately 322 feet southwest of 17 Doone Avenue.	18	1	4	7	02126
Grove Street.	20	15	6	6	02132						

Street	Wd	Prec	Dist	PWI	D Zip	Street	Wd	Prec	Dist	PW	D Zip
<b>Stratford Street</b> , W.R., Public way, from 25 Bellevue Hill Road to approximately 157 feet						Summer Street, Chsn., Public way, from 16 Elm Street to 37 School Street.	2	5	1	1	02129
northwest of between 109 and 121 Clement Avenue at the M.B.T.A. Railroad. 1 - 201, 2 - 128	20	11	6	6	02132	Summer Street, H.P., Public way, from 21 Gordon Avenue to near 182 West Street.	18	12	5	8	02136
132 - 296, 207 - 293 Strathcona Road, Dor., Public way, from 18	20	10	6	6	02132	Summer Street, W.R., from 56 Spring Street to southeast of 4 Ashland Avenue.					
Brinsley Street to 124 Washington Street. Strathmore Road, Bri., Public way, from 210	14	4	4	3	02121	Public way, from 56 Spring Street to 15 Autumn Street. *Private way, from opposite 15 Autumn Street					
Chestnut Hill Avenue to the Boston and Brookline Boundary Line.						to southeast of 4 Ashland Avenue. *Summer Street Court, Chsn., Private way,	20	5	6	6	02132
39 - 75, 42 - 72 76 - 130, 79 - 129	21 21 21	14 15	9 9 0	4 4	02146 02146 02135	from 7 Summer Street to northeasterly.	2	5	1	1	02129
131 - 199 140 - 200	21 21	15 16	9 9	4 4	02135	*Summer Street Place, H.P., Private way, from 25 Austin Street to 38 Summer Street.	18	12	5	8	02136
Stratton Street, Dor., Public way, from opposite 93 Ames Street to 970 Blue Hill Avenue at Westview Street.	14	10	4	7	00104	Summit Avenue, Bri., Public way, from 1504 Commonwealth Avenue to the Boston and Brookline Boundary Line.					
1 - 53 2 - 180, 57 - 205	14 14	12 10	4 4	7 7	02124 02124	268 - 330 269 - 309	21 21	10 8	9 9	4 4	02146 02146
*Strong Place, B.P., Private way, from 288 Cambridge Street to southerly.	5	4	8	1	02114	311 - 341 <b>*Summit Circle,</b> H.P., Private way, from 64	21	9	9	4	02146
<b>Stuart Street</b> , B.P., Public way, from opposite 47 Huntington Avenue to 707 Washington						Summit Street to approximately 195 feet southeasterly.	18	16	5	8	02136
Street. 1 - 77, 1 - 78 103 - 341, 106 - 340	3 5	8 1	2 2	1 1	02116 02116	Summit Street, H.P., Public way, from 78 Neponset Avenue to the Boston and Milton					
347 - 505, 348 - 506	4	2	$\overline{2}$	1	02116	Boundary Line. 1 - 133, 2 - 132 140 - 160, 141 - 155	18 18	16 17	5 5	8 8	02136 02136
<b>Sturbridge Street,</b> Dor., Public way, from 75 River Street to 64 Sanford Street.	17	14	3	7	02126	*Sumner Avenue, W.R., Private way, from 25					
Sturges Road, W.R., from 87 Bellevue Street to opposite 352 La Grange Street. Public way, from opposite 352 La Grange Street to approximately 586 feet northeasterly.						Cummins Highway to southwesterly. <b>Sumner Park</b> , Dor., Public way, from 83 Sumner Street to approximately 192 feet northwesterly.	19 7	10 10	5 7	6 3	02131 02125
*Private way, from the end of the public way to 87 Bellevue Street.	20	14	6	6	02132	*Sumner Place, E.B., Private way, from 383					
<b>Sturtevant Street,</b> Dor., from near and opposite 77 Park Street to 90 Parkman Street. Public way, from near and opposite 77 Park Street to 110 Gibson Street.						Sumner Street to southwesterly. <b>*Sumner Square,</b> Dor., Private way, from 88 Sumner Street to approximately 170 feet southeasterly.	1	1	1	9	02128
*Private way, from opposite 110 Gibson Street to 90 Parkman Street.	16	2	3	7	02122	Sumner Street, Dor., Public way, from 187 East Cottage Street to 76 Stoughton Street.		-	-	-	
Sudan Street, Dor., Public way, from 988 Dorchester Avenue to 136 Sydney Street.	13	8	3	3	02125	1 - 95 4 - 36	7 7	10 9	7 7	3 3	02125 02125
Sudbury Street, B.P., Public way, from 65 Cambridge Street to the John F. Fitzgerald		-			00111	40 - 96 Sumner Street, E.B., from 1 New Street to	13	6	3	3	02125
Expressway Surface Road. Sullivan Square, Bri. Note; see Joseph F. Sullivan Square.	3	6	1	1	02114	southeast of 40 Jeffries Street. Public way, from 1 New Street to approximately 250 feet southeast of 40					
Sullivan Street, Chsn., Public way, from 256 Bunker Hill Street to 297 Main Street.						Jeffries Street. Private way, from the end of the public way to southeasterly.					
1 - 59, 2 - 76 61 - 83, 80 - 84	2 2	6 5	1 1	1 1	02129 02129	1 - 333, 66 - 336 34 - 42 343 - 561, 344 - 564	1 1 1	3 4 1	1 1 1	9 9 9	02128 02128 02128
Sullivan Way, B.P. Note; see Paul Sullivan Way.						Sumner Terrace, Dor., Public way, from 19 Sumner Street to approximately 162 feet	1	1	1	,	02120
<b>Summer Street,</b> B.P., S.B., Public way, from between 688 and 706 East Second Street to 426 Washington Street.						northwesterly. Sumner Tunnel, B.P., E.B., from Cross Street	7	10	7	3	02125
1 - 249 2 - 250	3 3	8 6	2 1	1/5 1/5	02110 02110	in Boston Proper to Porter Street in East Boston.					
252 - 678, 253 - 501 509 - 655	6 6	1 4	2 2	5 5	02210 02127	<b>Note;</b> this tunnel, is under the care, control and custody of the MassDOT.					
727 - 855 736 - 852	6 6	5 7	2 2	5 5	02127 02127						

Street	Wd	Prec	Dist	PWI	D Zip	Street	Wd	Prec	Dist	PW	D Zip
<b>*Sunapee Lane,</b> W.R., Private way, from opposite 53 Pleasantdale Road to approximately 160 feet southeasterly.	20	15	6	6	02132	Sussex Street, Rox., from 80 Hammond Street to southeasterly. Public way, from 80 Hammond Street to 20 Warwick Street.					
<b>Sun Court Street,</b> B.P., Public way, from 9 Moon Street opposite North Square to opposite 225 North Street.	3	1	1	1	02113	Private way, from 12 Sussex Street to southeasterly.	9	3	7	10	02120
<b>Suncrest Road,</b> H.P., Public way, from 663 River Street to approximately 540 feet northwesterly at Baldwin Street.	18	5	5	8	02126	Sutherland Road, Bri., Public way, from 1958 Beacon Street at Cleveland Circle to 1700 Commonwealth Avenue. 1 - 137	21	14	9	4	02146
<b>Sunderland Street,</b> Rox., Public way, from 429 Blue Hill Avenue to 624 Warren Street.	12	2	7	10	02121	2 - 86 96 - 150 141 - 161	21 21 21 21	15 13 12	9 9 9	4 4 4	02146 02146 02146
Sunnybank Road, W.R., from 111 Maple Street to northeasterly. Public way, from 111 Maple Street to						Sutton Street, Dor., Public way, from 791 Morton Street to 48 Woolson Street.	14	5	4	7	02126
approximately 240 feet northeasterly. *Private way, from the end of the public way to northeasterly.	20	18	6	6	02132	Swallow Street, S.B., Public way, from 138 N Street to 137 O Street.	6	8	2	5	02127
<b>Sunnyside Street,</b> H.P., Public way, from 200 Reservation Road to Town Street.	18	19	5	8	02136	<ul> <li>*Swan Avenue, E.B., Private way, from 15 Leverett Avenue to 10 Palermo Street.</li> <li>*Swan Court, Dor., Private way, from 109</li> </ul>	1	12	1	9	02128
Sunnyside Street, Rox., Public way, from 339 Centre Street to opposite 44 Creighton Street. Odd	10	6	6	10	02130	Richmond Street, W.R., Public way, from 16 La	17	13	3	7	02124
Even <b>*Sunset Avenue,</b> W.R., Private way, from 63	10	9	6	10	02130	Grange Street to 26 Pheasant Street. Swift Street, E.B., Public way, from 597	20	10	6	6	02132
Wenham Street to southeasterly. *Sunset Lane, Dor., Private way, from 883	19	7	6	2	02130	Saratoga Street to 2 Swift Terrace. Easterly side. Westerly side.	1 1	11 10	1 1	9 9	02128 02128
Adams Street to northwesterly. Sunset Street, Rox., Public way, from 188	16	11	3	7	02124	Swift Terrace, E.B., Public way, from Swift	1	10	1	7	02128
Hillside Street to 70 Parker Hill Avenue.	10	4	8	10	02120	Street near Frankfort Street to approximately 250 feet southwesterly at the M.B.T.A. Railroad.	1	10	1	9	02128
Sunset Hill Path, W.R., Public way, from 1585 Centre Street to 18 Sunset Hill Road.	20	6	6	6	02131	Sycamore Street, W.R., from 175 Florence Street to 68 Kittredge Street.	-		-	-	
Sunset Hill Road, W.R., Public way, from 20 Montclair Avenue to 410 West Roxbury Parkway.	20	6	6	6	02131	Public way, from 175 Florence Street to 156 Poplar Street. *Private way, from 157 Poplar Street to 68					
<b>*Supertest Street,</b> Chsn., Private way, from 500 Rutherford Avenue to approximately 829 feet southwesterly.	2	7	1	1	02129	Kittredge Street. 1 - 17, 2 - 18 21 - 171, 22 - 88	18 19	10 10	5 5	6 6	02131 02131
<b>Supple Road,</b> Dor., Public way, from 512 Blue Hill Avenue to 94 Columbia Road.	14	3	4	3	02121	110 - 204, 175 - 203 <b>Sydney Street</b> , Dor., Public way, from	19	13	5	6	02131
Surface Artery, B.P. Note; see John F. Fitzgerald Expressway.						opposite 68 Moseley Street to 110 Savin Hill Avenue. 1 - 107, 2 - 98	13	10	3	3	02125
<b>Surrey Street,</b> Bri., from 413 Market Street to southwest of 1 Foster Street. Public way, from 413 Market Street to 4 Foster						100 - 160, 109 - 215 162 - 216	13 13	8 7	3 3	3 3	02125 02125
Street. *Private way, from 1 Foster Street to						Sylvester Road, Dor., Public way, from 710 Gallivan Boulevard to 54 Minot Street.	16	9	3	7	02122
southwesterly. 1 - 49, 2 - 78 55 - 97, 86 - 90	22 22	3 10	9 9	4 4	02135 02135	<ul> <li>Sylvia Street, W.R., Public way, from 55</li> <li>Forest Hills Street to 3288 Washington Street.</li> <li>Symmes Street, W.R., Public way, from 20</li> </ul>	11	6	6	6	02130
Surreyhill Lane, W.R., Public way, from 135 Moss Hill Road to 25 Slocum Road.	19	2	6	2	02130	Fairview Street to 57 Walter Street.	20	4	5	6	02131
Susanna Court, H.P., Public way, from 19 Dietz Road to approximately 200 feet	10	10	~	0	02125	Symphony Road, Rox., Public way, from 108 Hemenway Street to 27 St. Stephen Street. Odd	4	7	8	10	02115
northwesterly.	18	19	5	8	02136	Even	4	8	7	10	02115



Street	Wd	Prec	Dist	PWI	D Zip	Street	Wd	Prec	Dist	PW	D Zip
Taber Street, Rox., Public way, from 1135Harrison Avenue to 22 Warren Street.	8	4	7	10	02119	*Tearsen Street, H.P., Private way, from 7 A Street to opposite 8 B Street.	18	18	5	8	02136
<b>Tacoma Street,</b> H.P., Public way, from 25 Bradlee Street to 149 Wood Avenue.	18	8	5	8	02136	<b>Tebroc Street,</b> Dor., Public way, from 157 Bowdoin Street to 16 Levant Street.					
<b>Taft Street,</b> Dor., Public way, from 983 Dorchester Avenue to 16 Pleasant Street.	13	8	3	3	02125	Odd Even	15 15	5 2	4 4	3 3	02122 02122
Tafthill Park, W.R., Public way, from 20 Tafthill Terrace to approximately 190 feet						<b>Teddy Corcilius Way,</b> W.R., Public way, from 86 Brown Avenue to 57 Johnswood Road.	19	10	5	2	02131
northwesterly. <b>Tafthill Terrace,</b> W.R., Public way, from 725 South Street to approximately 540 feet	20	2	5	6	02131	<b>Telegraph Street,</b> S.B., Public way, from 220 Dorchester Street to 53 Old Harbor Street. 1 - 45, 2 - 38 46 - 68, 47 - 77	7 7	5 4	2 2	5 5	02127
northeasterly.	20	2	5	6	02131	<b>Telford Street,</b> Bri., from 113 Holton Street to	/	4	Ζ	5	02127
<b>Tai Tung Street,</b> B.P., Public way, from 103 Hudson Street to near 106 Tyler Street.	3	8	2	1	02111	1256 Soldiers Field Road. Public way, from 1256 Soldiers Field Road to					
<b>Talbot Avenue,</b> Dor., Public way, from 870 Blue Hill Avenue at Harvard Street to opposite 6 Norfolk Street and after an interval, from 618 Washington Street to 174 Ashmont Street and opposite 1894 Dorchester						355 Western Avenue. *Private way, from 113 Holton Street to 380 Western Avenue. 100 - 124	22 22	2 5	9 9	4 4	02135 02135
Avenue at Peabody Square. 1 - 141, At Franklin Field. 2 - 100	14 14	10 7	4 4	7 7	02124 02124	<b>Temple Place,</b> B.P., Public way, from 141 Tremont Street to 481 Washington Street.	3	8	2	1	02111
102 - 198, 147 - 195 204 - 292, 215 - 291 297 - 303, 306 - 312	14 17 17	2 5 3	4 4 4	7 7 7	02124 02124 02124	<b>Temple Street,</b> B.P., Public way, from 128 Cambridge Street to 16 Derne Street.	3	6	1	1	02114
315 - 339, 316 - 348 352 - 410, 363 - 451 412 - 560	17 17 16	5 6 3	4 4 3	7 7 7	02124 02124 02124	*Temple Street, Chsn., Private way, from 10 Dorrance Street to northwesterly.	2	7	1	1	02129
465 - 573	17	9	4	7 7	02124	<b>Temple Street,</b> Dor., Public way, from 146 Manchester Street to opposite 46 River Street.	17	14	3	7	02126
<b>*Talbot Place,</b> Dor., Private way, from 504 Talbot Avenue to northeasterly at the M.B.T.A. Railroad.	16	3	3	7	02124	<b>Temple Street,</b> W.R., Public way, from 527 Baker Street to 2105 Centre Street and 7 Spring Street.					
<b>Tampa Street,</b> Dor., H.P., Public way, from opposite 564 Cummins Highway to opposite 54 Seminole Street.	18	6	5	8	02126	1 - 49, 2 - 56 67 - 271, 68 - 248 252 - 350, 279 - 341	20 20 20	5 13 17	6 6 6	6 6 6	02132 02132 02132
Tamworth Street, B.P., Public way, from 52 Boylston Street to La Grange Street near						<b>Temple Terrace,</b> W.R., Public way, from 268 Perham Street to 341 Temple Street.	20	17	6	6	02132
Tremont Street. Tanglewood Road, Dor., Public way, from	3	8	2	1	02116	Templeton Street, Dor. Note; see Monsignor Patrick J. Lydon Way.					
<ul><li>1113 Washington Street to approximately 185 feet southwesterly.</li><li>Tappan Street, W.R., Public way, from 855</li></ul>	17	14	3	7	02124	*Templeton Way, Dor., Private way, from 126 Monsignor Patrick J. Lydon Way to northeasterly.	16	6	3	7	02124
South Street to approximately 454 feet northeasterly.	20	4	5	6	02131	<b>Tenean Street,</b> Dor., Public way, from 818 William T. Morrissey Boulevard to the	10	0	5	/	02124
<b>Tarleton Road,</b> W.R., Public way, from 1 Chesbrough Road to 82 Temple Street.	20	12	6	6	02122	northwesterly side of the State Highway and after an interval, from the southeasterly side					
1 - 13 2 - 36, 17 - 35	20 20	13 5	6 6	6 6	02132 02132	of the State Highway at Conley Street to opposite 13 Lawley Street.	16	10	3	7	02122
<b>Taunton Avenue,</b> H.P., Public way, from opposite 67 Oakcrest Road and 60 Ralston Road to 132 Wood Avenue.	10	6	E	0	02126	<b>Tennis Road,</b> Dor., from 101 Almont Street to 1425 Blue Hill Avenue. Public way, from 1425 Blue Hill Avenue to					
1 - 79, 2 - 94 81 - 109, 98 - 126	18 18	6 5	5 5	8 8	02126 02126	approximately 759 feet northwesterly. *Private way, from the end of the public way					
<b>Taylor Street,</b> B.P., Public way, from 12 Dwight Street to opposite 2 Milford Street.	3	7	2	1	02118	to 101 Almont Street. Tennyson Street, W.R., Public way, from 183	18	3	5	7	02126
<b>Taylor Street,</b> Dor., Public way, from 478 Neponset Avenue to 5 Rice Street and after an						La Grange Street to 76 Woodard Road. <b>Teragram Street,</b> E.B., Public way, from 160	20	10	6	6	02132
interval, from the M.B.T.A. Railroad to near 6 Water Street.	16	10	3	7	02122	Bayswater Street to between 1159 and 1179 Saratoga Street.	1	12	1	9	02128
<b>*Taylor Terrace,</b> Dor., Private way, from 46 River Street to southeasterly.	17	14	3	7	02126	*Teresa Terrace, H.P., Private way, from 985 Metropolitan Avenue to approximately 280 feet southwesterly.	18	16	5	8	02136

Street	Wd	Prec	Dist	PWI	D Zip	Street	Wd	Prec	Dist	PWI	D Zip
<b>Terminal Street,</b> Chsn., Public way, from Chelsea Street at Mystic Terminal to 267 Medford Street. Odd	2 2	2 7	1	1	02129	<b>Third New Way</b> , H.P., Public way, from between 78 and 156 Fairmount Avenue at the Neponset River to approximately 200 feet northeasterly at the M.B.T.A. Railroad.	18	16	5	8	02136
Even Terminal Wharf, Chsn., Private way, at the	2		1	1	02129	*Third Street Court, S.B., Private way, from 292 Athens Street to 257 West Third Street.	6	3	2	5	02127
end of Terminal Street. <b>Termine Avenue,</b> W.R., Public way, from 24	2	2/7	1	1	02129	Thirteenth Street, Chsn., from Chelsea Street to southeasterly.					
Cranston Street to 33 Sheridan Street.	19	1	6	2	02130	Public way, from Chelsea Street to opposite 110 First Avenue.					
*Terrace Place, Rox., Private way, from near 80 Terrace Street to southeasterly at the M.B.T.A. Railroad.	10	5	8	10	02120	Private way, from 110 First Avenue to southeasterly.	2	2	1	1	02129
<b>Terrace Street,</b> Rox., Public way, from opposite 38 New Heath Street to near and opposite 1427 Tremont Street.	10	5	8	10	02120	<b>Thomas Park</b> , S.B., Public way, from 75 G Street, going around Telegraph Hill to 40 Old Harbor Street and from opposite 61 Old Harbor Street, going around Telegraph Hill to					
<b>*Terry Way</b> , H.P., Private way, from Circuit Avenue to Commonwealth Road.	18	8	5	8	02136	opposite 96 G Street. 1-14, 56 - 69	7	3	2	5	02127
<b>Tesla Street,</b> Dor., Public way, from 33 Edgewater Drive to 578 River Street.	18	4	4	8	02126	15-55 <b>Thomas Street,</b> W.R., Public way, from 10 Brewer Street to 753 Centre Street.	7 19	4	2	5 2	02127 02130
<b>Tetlow Street,</b> Rox., Public way, from Evans Way to 115 Palace Road.	4	10	8	10	02115	Thompson Island, Boston Harbor.	1	0	U	2	02150
*Thacher Court, B.P., Private way, from 29 Thacher Street to northwesterly.	3	4	1	1	02113	<b>Thompson Square,</b> Chsn., at the junction of Dexter Row, Main Street and Warren Street.	2	1/3	1	1	02129
<b>Thacher Street,</b> B.P., Public way, from 91 North Washington Street to opposite 97 Prince Street.	3	4	1	1	02113	<b>Thompson Street</b> , H.P., Public way, from 238 Reservation Road to approximately 1,300 feet southwest of 19 Franklin Street.	18	19	5	8	02136
<b>Thane Street,</b> Dor., Public way, from 70 Harvard Street to 551 Park Street.	17	1	4	3	02124	*Thomson Place, S.B., Private way, from near 354 Congress Street to 73 Seaport Boulevard.	6	1	2	5	02210
<b>Thatcher Street</b> , H.P., Public way, from 24 Bradlee Street to 986 Hyde Park Avenue.	10	14	F	0	02126	*Thor Terrace, Bri., Private way, from 410 Cambridge Street to southwesterly.	21	4	9	4	02134
1 - 37, 2 - 38 42 - 80, 45 - 81 <b>*Thatcher Terrace,</b> Dor., Private way, from	18 18	14 8	5 5	8 8	02136 02136	<b>Thoreau Path</b> , B.P., Public way, from Charles Street between Blossom Street and Martha Road to opposite 68 William Cardinal					
12 Windermere Road to southeasterly.	13	6	3	3	02125	O'Connell Way.	3	5	8	1	02114
<b>*Thayer Street,</b> B.P., Private way, from Albany Street between Paul Sullivan Way and Randolph Street to 450 Harrison Avenue.	3	7	2	1	02118	*Thorn Street, B.P., Private way, from southwest of East Brookline Street at the rear of 615 Albany Street to northeast of East Canton Street at the rear of 595 Albany Street.	8	1/2	2	1	02118
<b>Thelma Road,</b> Dor., Public way, from 105 Neponset Avenue to 42 Train Street.	16	5	2	7	02122	Thorn Street, H.P., from 745 River Street to northeast of Johnray Road.					
<b>Theodore Street,</b> Dor., Public way, from opposite 47 Middleton Street to 754 Morton Street.						Public way, from 745 River Street to approximately 250 feet northeasterly. Private way, from the end of the public way to					
Odd Even	14 14	13 5	4 4	7 7	02124 02124	northeast of Johnray Road.	18	5	5	8	02126
<b>Theodore A. Glynn Way</b> , Rox., Public way, from 960 Massachusetts Avenue to 133 Southampton Street.	8	6	7	1	02118	<b>Thorndike Street,</b> B.P., Public way, from Harrison Avenue between Melnea Cass Boulevard and Newcomb Street to 1946 Washington Street.	8	3	7	1	02118
<b>Theodore Parker Road,</b> W.R., Public way, from 14 Ardmore Road to 416 Weld Street.	U	Ū		-	02110	<b>Thorndike Street,</b> Bri., Public way, from 1132 Commonwealth Avenue to the Boston and	0	U	·	-	02110
1 - 67, 2 - 100 71 - 165, 106 - 168	20 20	7 19	6 6	6 6	02132 02132	Brookline Boundary Line. <b>Thornley Street,</b> Dor., Public way, from 1075	21	3	9	4	02146
<b>Thetford Avenue,</b> Dor., Public way, from opposite 14 Evans Street to opposite 191 Norfolk Street.	17	7	4	7	02124	<ul> <li>Thormey Street, Dor., Public Way, from 1075</li> <li>Dorchester Avenue to 62 Pleasant Street.</li> <li>*Thornton Place, Rox., Private way, from</li> </ul>	13	9	3	3	02125
Third Avenue, Chsn., Public way, from opposite 110 Sixth Street to Ninth Street and	1/	1	4	/	02124	Thornton Street between Vale Street and Valentine Street to southeasterly.	11	2	7	10	02119
after an interval, from opposite 149 Thirteenth Street to 75 Sixteenth Street.	2	2	1	1	02129	<b>Thornton Street,</b> Rox., Public way, from between 16 and 32 Guild Street to opposite 14 Marcella Street.					

Street	Wd	Prec	Dist	PWI	D Zip	Street	Wd	Prec	Dist	PWI	) Zip
1 - 59, 2 - 90 61 - 193, 96 - 194	9 11	5 2	7 7	10 10	02119 02119	Tolman Street, Dor., Public way, from 304 Neponset Avenue to opposite 3 Norwood					
*Thornton Terrace, Rox., Private way, from 184 Thornton Street to southeasterly.	11	2	7	10	02119	Street. <b>Note;</b> Tolman Street, is separated by William T. Morrissey Boulevard.	16	10	3	7	02122
<b>*Thrush Street,</b> W.R., Private way, from 66 Heron Street to 15 Willet Street.	20	10	6	6	02132	Tonawanda Street, Dor., Public way, from 72 Claybourne Street to 481 Geneva Avenue at					
<b>Thurlow Street,</b> W.R., Public way, from 135 Dent Street to 568 La Grange Street.	20	12	6	6	02132	Waldeck Street. 1 - 135, 2 - 126 130 - 142	17 17	2 3	4 4	3 3	02124 02124
<b>Thurston Street,</b> E.B., Public way, from opposite 8 Barnes Avenue to 57 Bayswater Street.	1	12	1	9	02128	137 - 143 <b>Topalian Street,</b> Dor., Public way, from	17	1	4	3	02124
<b>Thwing Street,</b> Rox., Public way, from opposite 202 Highland Street to Mulvey	1	12	1	,	02120	between 49 and 69 Edgewater Drive to 596 River Street.	18	5	5	8	02126
Terrace. Tibbett's Town Way, Chsn., Public way, from	11	1	7	10	02119	<b>Topeka Street,</b> Rox., Public way, from 130 Southampton Street to 75 South Bay Avenue.	8	2	2	1	02118
Essex Street at the rear of 358 Main Street to 318 Main Street.	2	6	1	1	02129	<b>Topliff Street,</b> Dor., Public way, from 189 Bowdoin Street to 392 Geneva Avenue. 1 - 31, 2 - 24	15	2	4	3	02122
<b>Ticknor Street,</b> S.B., Public way, from 1640 Columbia Road to opposite 78 Marine Road.	7	1	2	5	02127	28 - 92 37 - 97, 94 - 108	15 15 15	2 7 5	3 4	3 3	02122 02122 02122
<b>Tide Street,</b> S.B., Private way, from Dry Dock Avenue to Fid Kennedy Avenue.	6	1	2	5	02210	<b>Toppan Avenue,</b> W.R., Public way, from 29 Charme Avenue to 26 Sammett Avenue.	18	7	5	6	02131
<b>Tilesboro Street,</b> Dor., Public way, from 128 Neponset Avenue to Worrell Street at McMorrow Playground.	16	5	3	7	02122	<b>Torpie Street,</b> Rox., Public way, from 1580 Tremont Street to approximately 111 feet southwesterly.	10	3	8	10	02120
Tileston Place, B.P., Private way, from between 11 and 15 Tileston Street to						<b>Torrey Street,</b> Dor., Public way, from 683 Washington Street to 42 Wentworth Street.	17	8	4	7	02124
northeasterly. <b>Tileston Street,</b> B.P., Public way, from 352 Hanover Street to 181 Salem Street.	3	1	1	1	02113	<b>*Toucan Road,</b> W.R., Private way, from Starling Street to approximately 294 feet northwesterly and southeasterly.	20	10	6	6	02132
1 - 39 2 - 36 40 - 56, 43 - 53	3 3 3	1 3 2	1 1 1	1 1 1	02113 02113 02113	<b>Tovar Street,</b> Dor., Public way, from opposite 387 Bowdoin Street to 34 Cameron Street.	15	4	3	3	02122
<b>Tileston Street,</b> H.P., Public way, from 105 Radcliffe Road to near 797 River Street.	18	5	5	8	02126	<b>*Tower Street,</b> E.B., Private way, from opposite 136 Gladstone Street to 162 Orient Avenue.	1	13	1	9	02128
<b>Tilman Street,</b> Dor., Public way, from 1849 Dorchester Avenue to approximately 218 feet northwesterly.	16	3	3	7	02124	<b>Tower Street,</b> W.R., Public way, from 2 Hyde Park Avenue at 3724 Washington Street to approximately 1,111 feet southeasterly at the	1	15	1	,	02120
*Tina Avenue, H.P., Private way, from 11 Oakwood Street to 168 Wood Avenue.	18	6	5	8	02136	Forest Hills Cemetery. Town Street, H.P., Public way, from opposite	11	8	6	2	02130
<b>Tip Top Street,</b> Bri., Public way, from opposite 46 Tremont Street to 652						72 Charles Street to 96 Sunnyside Street.	18	19	5	8	02136
Washington Street. <b>Tiverton Road,</b> Dor., Public way, from	22	4	9	4	02135	<b>Townsend Street</b> , H.P., Private way, from 55 Braeburn Road to 31 Hale Street.	18	12	5	8	02136
opposite 29 Lorna Road to approximately 82 feet southeast of 2 Glenhill Road.	18	1	4	7	02126	<b>Townsend Street,</b> Rox., Public way, from 435 Warren Street to 2878 Washington Street. 1 - 75, 2 - 76	11	3	7	10	02119
<b>Tobin Bridge,</b> Chsn., Chelsea. <b>Note;</b> see Maurice J. Tobin Bridge.						79 - 117, 80 - 114 116 - 198, 121 - 259 200 - 260	12 12 12	8 2 6	7 7 7	10 10 10	02121 02121 02121
<b>Tobin Road,</b> W.R., Public way, from opposite 51 Pleasantdale Road to 5295 Washington Street.	20	15	6	6	02132	<b>Tracton Avenue,</b> H.P., from 28 Tileston Street to southwesterly.	12	0	,	10	02121
<b>*Toland Court,</b> Rox., Private way, from 202 Norfolk Avenue to northeasterly at the M.B.T.A. Railroad.	8	6	7	3	02119	Public way, from 28 Tileston Street to approximately 128 feet southwesterly. Private way, from the end of the public way to southwesterly.	18	5	5	8	02126
<b>Toledo Terrace,</b> Dor., Public way, from 24 Arcadia Street to Charles Street Footway.	15	8	3	3	02122	,·					
<b>Toll Gate Way</b> , W.R., Public way, from opposite 168 Hyde Park Avenue to between 3870 and 3880 Washington Street.	19	7	6	2	02131	<b>Train Street,</b> Dor., Public way, from 504 Ashmont Street to opposite 14 Victory Road. 1 - 75, 2 - 104 81 - 183, 106 - 180	16 16	5 7	3 3	7 7	02122 02122
Toll Gate Way, W.R., Public way, from opposite 168 Hyde Park Avenue to between						Ashmont Street to opposite 14 Victory Road. 1 - 75, 2 - 104					

Street	Wd	Prec	Dist	PWI	D Zip	Street	Wd	Prec	Dist	PWI	D Zip
*Transit Street, S.B., Private way, from 573 Dorchester Avenue to approximately 89 feet	7	6	2	5	02127	<b>Trent Street,</b> Dor., Public way, from 8 Clarkson Street to 7 Coleman Street.	15	4	3	3	02125
westerly. Trapelo Street, Bri., Public way, from 21	/	6	2	5	02127	<b>Trenton Street,</b> Chsn., Public way, from 15 Bartlett Street to 170 Bunker Hill Street.	2	4	1	1	02129
Glenmont Road to 201 Lake Street. 1 - 59, 2 - 16 22 - 60	22 22	8 9	9 9	4 4	02135 02135	<b>Trenton Street,</b> E.B., Public way, from 291 East Eagle Street to 325 Meridian Street.	1	7	1	0	02128
<b>Trask Street</b> , B.P., Public way, from 849 Harrison Avenue to 6 Parmelee Street at the rear of 659 Massachusetts Avenue.	8	2	2	1	02118	1 - 157, 2 - 108 110 - 160 159 - 247, 192 - 234	1 1 1	7 8 9	1 1 1	9 9 9	02128 02128 02128
Traveler Street, B.P., Public way, from Albany	0	2	2	1	02118	<b>Trescott Street,</b> Dor., Public way, from 58 Bakersfield Street to 45 Pleasant Street.	13	6	3	3	02125
Street between East Berkeley Street and Herald Street to Washington Street between East Berkeley Street and William E. Mullins	2	0	2		00110	*Trevore Street, W.R., Private way, from 77 De Soto Road to 74 Edgemere Road.	20	3	6	6	02132
Way. Travis Street, Bri., Public way, from opposite	3	8	2	1	02118	<b>Trident Street</b> , E.B., Public way, from 752 Bennington Street to between 911 and 935 Saratoga Street.	1	13	1	9	02128
10 Rena Street to 168 Western Avenue. <b>Treadway Road,</b> Dor., Public way, from 12	22	1	9	4	02134	Trinity Place, B.P., Public way, from St. James	1	15	1	,	02120
Savin Hill Avenue to approximately 68 feet northwest of Doris Street.	13	9	3	3	02125	Avenue between Clarendon Street and Dartmouth Street to approximately 115 feet southeast of 430 Stuart Street.	4	2	2	1	02116
Trelawney Street, H.P., Private way, from 48 Blake Street to 30 Orchard Street. Tremlett Street, Dor., Public way, from	18	6	5	8	02126	<b>Trinity Terrace,</b> Dor., Public way, from 16 Norwell Street to approximately 300 feet southeasterly.					
opposite 17 Waldeck Street to 482 Washington Street.	17	3	4	7	02124	<b>Note;</b> the island, within Trinity Terrace, is not part of the Public way.	14	2	4	3	02121
<b>*Tremont Place,</b> B.P., Private way, from 6 Beacon Street to southeasterly at the Granary Burying Ground.	3	6	1	1	02108	<b>*Trotter Court,</b> B.P., Private way, from Kendall Street near Shawmut Avenue to opposite 59 Lenox Street.	9	3	7	1	02118
<b>Tremont Place,</b> Bri., Private way, from 86 Tremont Street to southwesterly.	22	4	9	4	02135	<b>Trull Street,</b> Dor., Public way, from between 14 and 26 Bellevue Street to 79 Hancock Street.					
<b>Tremont Street,</b> B.P., Rox., Public way, from 722 Huntington Avenue to Scollay Square at Court Street.						Odd Even	15 15	1 4	3 3	3 3	02125 02125
Boston Common. 1 - 129, 2 - 128 130 - 186, 131 - 183 188 - 300 191 - 555, 302 - 498 500 - 544 552 - 590 557 - 647	5 3 3 5 3 3 4	3 6 8 1 7 7 1	8 1 2 2 1 2 2 2 2	1 1 1 1 1 1 1	02111 02108 02111 02116 02116 02116 02118 02118	Truman Parkway, H.P., from 312 Neponset Valley Parkway to the Boston and Milton Boundary Line and after an interval, from the Boston and Milton Boundary Line near Cranmore Road to the Boston and Milton Boundary Line near Metropolitan Avenue. Note; this parkway, is under the care, control and custody of the MassDOT.					
537 - 647 592 - 692 655 - 683 685 - 763 694 - 780, 765 - 781 782 - 920, 783 - 791	9 4 4 9 9	1 3 4 2 3	2 2 7 7 7 7	1 1 1 1 1 10	02118 02118 02118 02118 02118 02118	480 - 722, 561 - 605 691 - 783, 726 - 870 890 - 1084, 1065 1233	18 18 18 18	16 18 17 20	5 5 5 5	8 8 8 8	02136 02136 02136 02136
792 - 920, 783 - 791 793 - 921 922 - 998 923 - 1447, 1002 - 1398	9 9 9	3 4 3 4	7 7 7 7	10 10 10 10	02118 02118 02120 02120	<b>*Trustman Terrace</b> , E.B., Private way, from 86 Brandywyne Drive to approximately 292 feet northwesterly.	1	13	1	9	02128
1404 - 1454 1451 - 1617, 1456 - 1542	10 10	5 2	8 8	10 10	02120 02120	<b>Tucker Street,</b> Dor., Public way, from 2 Callender Street to 39 Woodrow Avenue.	14	10	4	7	02124
1548 - 1634, 1621 - 1637 <b>Tremont Street,</b> Bri., Public way, from between 618 and 640 Washington Street at	10	3	8	10	02120	<b>Tuckerman Street,</b> S.B., Public way, from 327 Dorchester Street to 19 Middle Street.	7	5	2	5	02127
Oak Square to the Boston and Newton Boundary Line.	22	4	9	4	02135	<b>Tudor Street,</b> S.B., Public way, from 157 D Street to 187 Dorchester Street. 95 - 147, 106 - 142 148 - 198, 153 - 197 202 - 230, 203 - 321	6 6 7	2 3 5	2 2 2	5 5 5	02127 02127 02127
<b>Tremont Street,</b> Chsn., Public way, from Lowney Way between Bunker Hill Street and Prospect Street to 14 Monument Square.						<b>Tufts Street</b> , B.P., Public way, from 89 South Street to approximately 55 feet northwest of 109 Lincoln Street.	3	8	2	1	02111
1 - 21 2 - 48, 43 - 51 50 - 94, 53 - 89	2 2 2	3 4 2	1 1 1	1 1 1	02129 02129 02129	<b>Tufts Street,</b> Chsn., Public way, from 55 Bunker Hill Street at 49 Vine Street to 98 Medford Street.	2	2	1	1	02129
						I					

Street	Wd	Prec	Dist	PW	D Zip	Street	Wd	Prec	Dist	PW	D Zip
<b>Tupelo Street,</b> Rox., Public way, from 16 Quincy Street to 27 Savin Street.	12	6	7	3	02119	<b>Twombley Place,</b> Rox., Private way, from 781 Parker Street to northwesterly.	10	5	8	10	02120
<b>Turner Street,</b> Bri., Public way, from opposite 281 Faneuil Street to 517 Washington Street. 1 - 95 2 - 94	22 22	10 7	9 9	4 4	02135 02135	<ul> <li>*Twomey Court, S.B., Private way, from opposite 870 East Fifth Street to between 874 East Sixth Street and Farragut Road.</li> <li>Tyler Street, B.P., Public way, from 55 Beach</li> </ul>	6	9	2	5	02127
<b>Turquoise Way,</b> Rox., Public way, from 22 McGreevey Way to 23A Smith Street.	10	1	8	10	02120	Street to Oak Street at the rear of 200 Harrison Avenue.	3	8	2	1	02111
<b>Turtle Pond Parkway,</b> H.P., from the Dedham Parkway and Enneking Parkway through the Stony Brook Reservation to between 1600 and 1724 River Street at Alvarado Avenue.						<b>Tyler Street,</b> H.P., Public way, from near 870 Truman Parkway to 137 Washington Street. 14 - 38 15 - 71, 60 - 72	18 18	18 17	5 5	8 8	02136 02136
<b>Note;</b> this is a park road, under the care, control and custody of the D.C.R.	18	19	5	8	02136	<b>Tyndale Street,</b> W.R., Public way, from 60 Guernsey Street to 25 Walworth Street.					
<b>Tuttle Street,</b> Dor., Public way, from 1 Hartland Street to 92 Savin Hill Avenue.	13	10	3	3	02125	1 - 57 2 - 60 59 - 133, 62 - 150	20 20 20	4 2 7	5 5 6	6 6 6	02131 02131 02131

## 

Street	Wd	Prec	Dist	PW	D Zip	Street	Wd	Prec	Dist	PWI	D Zip
<b>Ufford Street,</b> Dor., Private way, from 10 Dyer Street to northwesterly.	17	7	4	7	02124	<b>Upham's Court,</b> Dor., Private way, from opposite 632 Columbia Road to southeasterly.	7	10	7	3	02125
<b>Ukraine Way</b> , W.R., Public way, from opposite 76 Hyde Park Avenue to between 3699 and 3841 Washington Street.	19	7	6	2	02131	<b>Upland Avenue,</b> Dor., Public way, from 98 Melville Avenue to opposite 261 Park Street. 1 - 7, 2 - 36 9 - 27	17 16	3	4	7 7	02124 02124
<b>Undine Road,</b> Bri., Public way, from 34 Lake Street to 58 Lake Street.	22	8	9	4	02135	Upton Street, B.P., Public way, from 331	10	1	2	1	02124
<b>Union Avenue,</b> W.R., from 183 Green Street to Washington Street between and opposite Kenton Road and Rockvale Circle.						Shawmut Avenue to 590 Tremont Street. Odd Even	3 9	7 1	2 2	1 1	02118 02118
Public way, from 183 Green Street to approximately 794 feet southwesterly (near # .58 Union Avenue).						*Upton Street, H.P., Private way, from 42 Vernon Street to southeasterly.	18	19	5	8	02136
<ul><li>58 Union Avenue).</li><li>*Private way, from the end of the public way to Washington Street between and opposite Kenton Road and Rockvale Circle.</li></ul>	11	7	6	2	02130	*Utica Place, B.P., Private way, from Utica Street between Beach Street and Kneeland Street to southeasterly.	3	8	2	1	02111
*Union Court, Chsn., Private way, from 108 Main Street to southwesterly.	2	1	1	1	02129	Utica Street, B.P., from Tufts Street between Lincoln Street and South Street to approximately 450 feet southwest of 165					
Union Park, B.P., Public way, from 22 Montgomery Street to 315 Shawmut Avenue. 1 - 53, 2 - 52	3	7	2	1	02118	Kneeland Street. Public way, from 105 Beach Street to approximately 450 feet southwest of 165					
54 <b>Union Square,</b> Bri., at the junction of Brighton Avenue, Cambridge Street and North Beacon	4	1	2	1	02118	Kneeland Street. *Private way, from 100 Beach Street to Tufts Street between Lincoln Street and South	2	0	2	1	02111
Street.	21/22	2/6	9	4	02134	Street. <b>*Vale Court,</b> Rox., Private way, from 38 Vale	3	8	2	1	02111
<b>Union Street,</b> B.P., Public way, from 143 Hanover Street to 6 North Street at Dock Square.	3	6	1	1	02108	Street to southwesterly. Vale Street, Rox., Public way, from 47 Marcella Street to emogice 184 Thermon	11	2	7	10	02119
Union Street, Bri., Public way, from 56 Chestnut Hill Avenue to 55 Monastery Road. 1 - 31, 2 - 70	21	11	9	4	02135	Marcella Street to opposite 184 Thornton Street. Valencia Road, H.P., Public way, from 36	11	2	7	10	02119
37 - 115 72 - 116	22 21	3 13	9 9	4 4	02135 02135	Linwood Street to approximately 59 feet southwest of 28 Avila Road.	18	12	5	8	02136
<b>Union Street,</b> Chsn., Public way, from 43 Lynde Street to 116 Main Street.	2	1	1	1	02129	Valenti Way, B.P. Note; see Anthony "Rip" Valenti Way.					
<b>Union Wharf</b> , B.P., Private way, from 343 Commercial Street to southeasterly.	3	1	1	1	02109	Valentine Street, Rox., Public way, from opposite 39 Fulda Street to 2789 Washington Street.	11	2	7	10	02119
Union Park Street, B.P., Public way, from 473 Albany Street to 314 Shawmut Avenue. 1 - 27, 2 - 134 33 - 121	3 8	7 1	2 2	1 1	02118 02118	<b>Vallar Road,</b> E.B., Public way, from opposite 154 Faywood Avenue to approximately 1,200 feet northwesterly.	1	14	1	9	02128
<b>Unity Court, B.P.</b> , Private way, from 7 Unity Street to northwesterly and northeasterly.	3	2	1	1	02113	Vallaro Road, H.P., Public way, from 1838 River Street to 32 West Milton Street. 1 - 71, 2 - 64	18	20	5	8	02136
Unity Street, B.P., Public way, from 24 Charter Street to 39 Tileston Street. Odd	3	2	1	1	02113	90, 91 - 99 Valley Road, Dor., Public way, from 2123	18	19	5	8	02136
Even Unity Way, W.R., Public way from Beechland Circle to Beechland Circle.	3 18	1	1	1	02113 02131	Dorchester Avenue to 1008 Washington Street. 1 - 61, 20 - 62	17	4	3	7	02124
University Bridge, B.P., Cambridge. Note; see Boston University Bridge.	10	11	5	6	02131	2 - 16 <b>Van Brunt Street,</b> H.P., Public way, from 62 Cranmore Road to Wakefield Avenue between	17	13	3	7	02124
<b>University Road,</b> B.P., Public way, from between 685 and 785 Commonwealth Avenue for the second sec	21	2	0	1	02215	Badger Road and Needham Road. Vancouver Street, Rox., from 60 Louis Prang	18	17	5	8	02136
to James J. Storrow Memorial Drive. <b>Upcrest Road,</b> Bri., Public way, from 139 Brooks Street to between 15 and 47 Dunboy	21	2	8	1	02215	Street to Ward Street between Ponce Way and St. Alphonsus Street. Public way, from 60 Louis Prang Street to					
Street. Upham Avenue, Dor., Public way, from 12	22	7	9	4	02135	*Private way, from between 574 and 610 Huntington Avenue to Ward Street between					
Hancock Street to near and opposite 14 Mt. Cushing Terrace.	13	5	7	3	02125	Ponce Way and St. Alphonsus Street. 1 - 57, 32 - 58 2 - 30	4 4	10 9	8 7	10 10	02120 02120

Street	Wd	Prec	Dist	PWI	D Zip	Street	Wd	Prec	Dist	PW	D Zip
*Vanderbilt Avenue, H.P., Private way, from 62 Blake Street to 12 Orchard Street.	18	6	5	8	02126	Vershire Street, W.R., from 10 Cowing Street to approximately 8 feet southwesterly.					
Van Ness Street, B.P., Public way, from near 176 Ipswich Street to 16 Kilmarnock Street.	5	2	8	10	02215	Public way, from 10 Cowing Street to approximately 40 feet southwest of 57 Alleyne Street.					
<b>Van Winkle Street,</b> Dor., from 41 Carruth Street to 2012 Dorchester Avenue. Public way, from 41 Carruth Street to opposite						*Private way, from the end of the public way to approximately 8 feet southwesterly.	20	10	6	6	02132
81 Bushnell Street and after an interval, from a point approximately 774 feet northeast of 2012 Dorchester Avenue at the M.B.T.A. Railroad to 2012 Dorchester Avenue.						<ul> <li>*Vesper Street, W.R., Private way, from between 3 and 9 Vermont Street to northwesterly.</li> <li>Vesta Road, Dor., Public way, from 820 Blue</li> </ul>	20	17	6	6	02132
*Private way, from 81 Bushnell Street to southwesterly at the M.B.T.A. Railroad. Odd	16	11	3	7	02124	Hill Avenue to between 219 and 239 Harvard Street. Veterans Drive, W.R.	14	9	4	3	02124
Even Varick Road, W.R., Public way, from opposite	16	8	3	7	02124	Note; see Jewish War Veterans Drive.					
112 Chesbrough Road to 246 Temple Street. Odd Even	20 20	17 13	6 6	6 6	02132 02132	Veterans of Foreign Wars Parkway, W.R., from opposite 1200 Centre Street to the Boston and Dedham Boundary Line.					
Varney Street, W.R., Public way, from 89 Wachusett Street to 15 Wenham Street.	-0 19	7	6	2	02130	<b>Note;</b> the portion of the Veterans of Foreign Wars Parkway, from opposite 1200 Centre Street to 255 Spring Street, is under the care,					
Vassar Street, Dor., Public way, from opposite 75 Norwell Street to 275 Washington Street.	14	2	4	2	02120	control and custody of the D.C.R. <b>Note;</b> the portion of the Veterans of Foreign					
Vaughan Avenue, Dor., from 148 Geneva Avenue to opposite 20 Wyola Place. Public way, from 148 Geneva Avenue to 163		-	-	-		Wars Parkway, from 320 Spring Street to the Boston and Dedham Boundary Line, is under the care, control and custody of the MassDOT.					
Devon Street. *Private way, from opposite 163 Devon Street to opposite 20 Wyola Place.	14	1	4	3	02121	<b>Note;</b> the portion of the Veterans of Foreign Wars Parkway, from 320 Spring Street to the Boston and Dedham Boundary Line, is also part of the Blue Star Memorial Highway.					
<b>*Venden Place,</b> Chsn., Private way, from 74 Rutherford Avenue to northwesterly.	2	1	1	1	02129	1 - 299, 2 - 300 301 - 347, 302 - 400 353 - 523, 402 - 470, within the Town of	20 20	6 19	6 6	6 6	02131 02167
<b>*Venice Street,</b> E.B., Private way, from 268 Maverick Street to northeasterly.	1	2	1	9	02128	Brookline. 472 - 500, 525 - 681	20	20	6	6	02167
<b>Ventura Street,</b> Dor., Public way, from opposite 90 Butler Street to Medway Street at the Neponset River Reservation.	17	13	3	7	02124	502 - 672 676 - 1172, 685 - 1181 1176 - 1400, 1185 - 1303 1309 - 1515, 1430 - 1520	20 20 20 20	20 17 5 16	6 6 6	6 6 6	02132 02132 02132 02132
<b>Vera Street,</b> Dor., Public way, from 64 Gallivan Boulevard to approximately 309 feet northwesterly.	17	12	3	7	02124	<b>Veterans Memorial Circle,</b> Rox., at the junction of Dudley Street and Roxbury Street at John Eliot Square.					
<b>Verdun Street,</b> Dor., Public way, from 62 Carruth Street to 424 Gallivan Boulevard.	16	11	3	7	02124	Note; it's a safety island. Viaduct, S.B.					
<b>Vermont Street,</b> W.R., Public way, from 421 Baker Street to 236 Corey Street.	20	15			02122	<b>Note;</b> this viaduct, is now called, World Trade Center Avenue.					
1 - 375, 246 - 290 2 - 238 296 - 336	20 20 20	17 12 13	6 6 6	6 6 6	02132 02132 02132	Vicksburg Street, S.B., Public way, from 485 East First Street to near 576 East Second					
340 - 370	20	17	6	6	02132	Street. Victor Street, Dor., Public way, from 89 Brook	6	5	2	5	02127
*Verndale Street, Dor., Private way, from 15 Maryknoll Street to approximately 183 feet northwesterly.	18	1	4	7	02126	Avenue to 21 Dean Street. Odd Even	13 12	1 2	7 7	3 3	02125 02125
<b>*Vernon Street,</b> H.P., Private way, from 200 Turtle Pond Parkway to southwest of Upton Street.	18	19	7	8	02136	Victoria Street, Dor., Public way, from 1029 Dorchester Avenue to 38 Pleasant Street.	13	8	3	3	02125
Vernon Street, Rox., Public way, from opposite 799 Shawmut Avenue to 2275 Washington Street.	9	5	7	10	02119	Victoria Heights Road, H.P., Private way, from American Legion Highway to Farrar Avenue.	18	18	5	8	02136
<b>Verona Street,</b> W.R., Public way, from 75 Carolina Avenue to 72 Child Street.	11	9	6	2	02130						
Verrill Street, Dor., Public way, from 805 Morton Street to 64 Woolson Street.	14	5	4	7	02126						

Street	Wd	Prec	Dist	PWI	O Zip	Street	Wd	Prec	Dist	PW	D Zip
Victory Road, Dor., from 396 Adams Street to the Neponset River. Public way, from 396 Adams Street to 711 William T. Morrissey Boulevard and after an						<b>Vineland Street,</b> Bri., Public way, from Market Street between Guest Street and North Beacon Street to opposite 286 North Beacon Street.	22	12	9	4	02135
interval, from William T. Morrissey Boulevard to the Sargent William G. Walsh Expressway. Private way, from the Sargent William G. Walsh Expressway to the Neponset River. 1 - 89	16	5	3	7	02122	Vining Street, Rox., Public way, from 52 Francis Street to approximately 180 feet southwest of 58 Fenwood Road. 1 - 35, 16 - 36 2 - 12	10 10	4 3	8 8	10 10	02115 02115
2 - 200, 91 - 229 <b>Vienna Street,</b> E.B., Public way, from	16	2	3	7	02122	<b>Vinson Street,</b> Dor., Public way, from 495 Geneva Avenue to 263 Park Street.	16	1	3	7	02124
opposite 398 Bennington Street to Neptune Road between Bennington Street and Frankfort Street.	1	10	1	9	02128	Vinton Street, S.B., Public way, from 340 Dorchester Street to 96 Preble Street near 313 Old Colony Avenue.	7	6	2	5	02127
<b>View South Avenue,</b> W.R., Public way, from 26 St. Rose Street to approximately 178 feet southwesterly.	11	10	6	2	02130	Violante Street, Dor., from 577A River Street to 36 Rockdale Street. Public way, from 577A River Street to 36					
<b>Viking Street,</b> S.B., Public way, from 649 East Seventh Street to approximately 125 feet southerly.	7	1	2	5	02127	Rockdale Street. *Private way, from 19 Violante Street to northeasterly.	18	4	4	8	02126
Viking Terrace, Dor., Public way, from 15 Dania Street to 6 Linvale Terrace.						Violet Street, Dor., Public way, from 18 Crossman Street to opposite 195 Delhi Street.	18	2	4	7	02126
Odd Even Village Court, B.P., Public way, from East	18 18	4 1	4 4	3 7	02126 02126	Virgil Road, W.R., Public way, from 520 La Grange Street to approximately 332 feet southwesterly.	20	13	6	6	02132
Berkeley Street between Shawmut Avenue and Tremont Street to approximately 388 feet northeasterly.	5	1	2	1	02118	Virginia Street, Dor., Public way, from opposite 52 Bird Street to 747 Dudley Street.	13	5	7	3	02125
<b>Vinal Street,</b> Bri., Public way, from 212 Allston Street between Bellvista Road and						Visconti Road, EB. Note; see George R. Visconti Road.					
Summit Avenue to opposite 33 Woodstock Avenue.	21	8	9	4	02146	Vista Street, W.R., Public way, from opposite 107 Augustus Avenue to opposite 12 Malverna Road.	18	10	5	6	02131
Vincent Road, W.R., Public way, from 22 Gretter Road to 40 Veterans of Foreign Wars Parkway.	20	6	6	6	02131	<b>Vogel Street,</b> W.R., Public way, from 29 Crosstown Avenue to 36 Fairlane Road.	20	15	6	6	02132
<b>*Vine Avenue,</b> Rox., Private way, from 46 Vine Street to southeasterly.	8	7	7	10	02119	Von Hillern Street, Dor., Public way, from between 690 and 749 Dorchester Avenue to					
Vine Street, Chsn., Public way, from near 55 Bunker Hill Street to Chelsea Street between Eifth Street and Medfard Street	2	2	1	1	02129	approximately 619 feet southwest of Locust Street.	7	8	2	3	02125
Fifth Street and Medford Street. <b>Vine Street,</b> Rox., Public way, from 339 Dudlev Street to 76 Mt. Pleasant Avenue.	Z	Z	1	1	02129	<b>Vose Avenue,</b> H.P., Public way, from 98 Beacon Street to between 490 and 570 Truman Parkway and after an interval, from					
1 - 21, 2 - 54 23 - 49	8 8	7 3	7 7	10 10	02119 02119	between and opposite 490 and 570 Truman Parkway to Erie Street.	18	16	5	8	02136
						Ι					



Street	Wd	Prec	Dist	PWI	D Zip	Street	Wd	Prec	Dist	PWI	D Zip
Wabash Street, Dor., Public way, from opposite 8 Elene Street to 23 Prairie Street.	18	3	5	7	02126	Waldo Terrace, Bri., Public way, from 56 Henshaw Street to 321 Washington Street.	22	3	9	4	02135
Wabeno Street, Rox., Public way, from 35 Waumbeck Street to 30 Wyoming Street.	12	2	7	10	02121	Waldorf Street, Dor., Public way, from 86 Ashmont Street to 30 Mellen Street.	17	9	3	7	02124
Wabon Street, Rox., Public way, from opposite 19 Wabeno Street to 501 Warren						Waldren Road, Rox., Public way, from 50 Walnut Park to 65 Westminster Avenue.	11	3	7	10	02119
Street. Wachusett Street, H.P., Public way, from 720	12	2	7	10	02121	Wales Street, Dor., Public way, from 760 Blue Hill Avenue to 98 Talbot Avenue.		_			
River Street to approximately 908 feet southeasterly at the Neponset River Reservation.	18	5	5	8	02126	1 - 121, 2 - 48, 82 - 114 52 - 78	14 14	7 2	4 4	3 3	02124 02124
Wachusett Street, W.R., Public way, from 90 Florian Street to 63 Weld Hill Street.						Walford Way, Chsn., Public way, from 74 Decatur Street to 33 Polk Street.	2	4	1	1	02129
1 - 243, 2 - 210 214 - 302, 251 - 309	19 19	7 12	6 6	2 2	02130 02130	Walker Street, Chsn., Public way, from 315 Main Street to 19 Wall Street. 1 - 57, 2 - 52	2	6	1	1	02129
<b>Wade Street,</b> Bri., Public way, from 2018 Commonwealth Avenue to approximately 661 feet southwesterly at Chestnut Hill Park.	21	16	9	4	02135	56 - 64 Walk Hill Street, Dor., W.R., Public way, from	2	5	1	1	02129
*Wadleigh Place, S.B., Private way, from near 5 Ellery Street to westerly.	7	6	2	5	02127	138 Hyde Park Avenue to 1351 Blue Hill Avenue. 1 - 249, 2 - 250	19	7	6	2	02130
Wadsworth Street, Bri., Public way, from 52 Pratt Street to approximately 73 feet southeast						251 - 549 252 - 730 559 - 731	18 14 18	7 8 3	5 4 5	2/7 2/7 7	02131 02126 02126
of 9 Hartley Terrace. Wainwright Street, Dor., Public way, from 91 Centre Street to 90 Welles Avenue.	21	4	9	4	02134	Wall Street, Chsn., Public way, from Sullivan Street between Bunker Hill Street and Russell Street to opposite 64 Walker Street.					
1 - 15 2 - 54, 17 - 51	17 16	6 3	4 3	7 7	02124 02124	1 - 19, 2 - 18 20 - 32, 21 - 31	2 2	6 5	1 1	1 1	02129 02129
Wait Street, Rox., Public way, from 764 Huntington Avenue to between 28 and 73 Sachem Street. 1 - 35, 2 - 50	10	3	8	10	02120	Wallace Court, Chsn., Private way, from 1 Monument Square and 67 Winthrop Street to southeasterly.	2	3	1	1	02129
37 - 63, 56 - 68	10	4	8	10	02120	<b>*Wallace Park</b> , W.R., Private way, from opposite 102 Bourne Street to southwesterly.	19	12	6	2	02130
Wakefield Avenue, H.P., Public way, from near 1024 Truman Parkway to 168 Washington Street at Needham Road.	18	17	5	8	02136	Walley Street, E.B., from 1150 Bennington Street to the Boston and Revere Boundary					
Wakullah Street, Rox., Public way, from 79 Dale Street to opposite 49 Rockland Street.	12	3	7	10	02119	Line. Public way, from 1150 Bennington Street to 5 Waldemar Avenue.					
<b>Walbridge Street,</b> Bri., Public way, from 1340 Commonwealth Avenue to the Boston and Brookline Boundary Line.	21	8	9	4	02134	*Private way, from 5 Waldemar Avenue to the Boston and Revere Boundary Line. Odd	1	14	1	9	02128
Waldeck Street, Dor., Public way, from 481 Geneva Avenue at Tonawanda Street to 40						Even Wallingford Road, Bri., Public way, from 80 Chestnut Hill Avenue to 1767 Commonwealth	1	13	1	9	02128
Melville Avenue. 1 - 55, 2 - 62 59 - 101, 64 - 92	17 17	3 2	4 4	7 7	02124 02124	Avenue.	21	13	9	4	02135
Waldemar Avenue, E.B., from 1 Orient Avenue opposite 7 Walley Street to opposite						Walnut Avenue, Rox., W.R., Public way, from 64 Sigourney Street at Peter Parley Road to opposite 196 Warren Street.			_	10	0.011.0
440 William F. McClellan Highway. Public way, from 1 Orient Avenue opposite 7 Walley Street to opposite 440 William F.						1 - 25, 2 - 78 27 - 215, 80 - 148 150 - 158, 212 - 264 164 - 208	12 12 12 12	1 3 5 3	7 7 7 7	10 10 10 10	02119 02119 02119 02119 02119
McClellan Highway. *Private way, from 17 Waldemar Avenue to approximately 283 feet southeasterly at						221 - 359 270 - 390	11 12	3 8	, 7 7	10 2/10	02119
Walley Street.	1	14	1	9	02128	361 - 451 453 - 495	11 11	5 5			02119 02130
Walden Street, Rox., Public way, from 315 Centre Street to 178 Heath Street.	10	6	6	10	02130	From Seaver Street to Sigourney Street, south side only.	12	7	7	2	02130
Waldo Street, Chsn., Public way, from opposite 44 Charles River Avenue to						<b>*Walnut Court,</b> Dor., Private way, from 123 Walnut Street to southeasterly.	16	10	3	7	02122
approximately 105 feet westerly (underneath, the North Washington Street Bridge) to Paul Revere Park.	2	1	1	1	02129	<b>*Walnut Court,</b> Rox., Private way, from 94 Walnut Avenue to southeasterly.	12	3	7	10	02119

Street	Wd	Prec	Dist	PW	D Zip	Street	Wd	Prec	Dist	PW	D Zip
Walnut Entrance, W.R., from opposite 427 Walnut Avenue and School Street to Pierpont						Wardman Road, Rox., Public way, from 60 Walnut Park to 71 Westminster Avenue.	11	3	7	10	02119
Road and Playstead Road, within Franklin Park. <b>Note;</b> this entrance, into Franklin Park, is						Ware Street, Dor., Public way, from opposite 42 Rill Street to 26 Trull Street.	15	4	3	3	02125
under the care, control and custody of the Boston Parks and Recreation Department.	12	7	7	2	02130	Wareham Street, B.P., Public way, from 519 Albany Street to 618 Harrison Avenue at Malden Street.	8	1	2	1	02118
Walnut Park, Rox., Public way, from 361 Walnut Avenue to 3050 Washington Street. Odd Even	11 11	5 3	7 7	10 10	02119 02119	Warner Street, Dor., Public way, from 140 Harvard Street to opposite 636 West Park Street.	14	2	4	3	02118
*Walnut Road, W.R., Private way, from 27 Chestnut Road to near and opposite 115 Dana Road.	20	15	6	6	02132	Warren Avenue, B.P., Public way, from Berkeley Street between Gray Street and Tremont Street to 430 Columbus Avenue at		2	•	5	02121
Walnut Street, B.P., Public way, from 37 Beacon Street to opposite 63 Mt. Vernon Street.	5	3	8	1	02108	Columbus Square. 1 - 63, 2 - 58 65 - 163, 68 - 168 165 - 207, 172 - 210	5 4 4	1 1 3	2 2 2	1 1 1	02116 02116 02116
Walnut Street, Dor., Public way, from opposite 26 Ericsson Street to Franklin Street and after an interval, from Rice Street and Woodworth Street to 1154 William T. Morrissey Boulevard at Neponset Circle.	16	10	3	7	02122	Warren Avenue, Chsn., Public way, from Constitution Road to Paul Revere Park. Note; this street, is under the North Washington Street Bridge.	2	1	1	1	02129
Walnut Street, H.P., Public way, from 52 Dana Avenue to Second New Way.	18	18	5	8	02136	Warren Avenue, H.P., Public way, from 45 Prospect Street to approximately 250 feet northwest of Truman Parkway at the					
Walnut Street, W.R., Private way, from 35 Belle Avenue to 68 Ledge Hill Road.	20	16	6	6	02132	Neponset River. *Warren Park, H.P., Private way, from 144	18	16	5	8	02136
Walsh Memorial Expressway, Dor. Note; see Sargent William G. Walsh Expressway.						Warren Avenue to approximately 227 feet northeasterly.	18	16	5	8	02136
Walter Street, H.P., Public way, from 1114 River Street to approximately 100 feet						<ul><li>Warren Place, Rox., Public way, from Pevear Place to 88 Warren Street.</li><li>Warren Square, B.P., at the junction of Friend</li></ul>	12	1	7	10	02119
southeast of 49 Pierce Street. 1 - 45, 2 - 30 54	18 18	13 15	5 5	8 8	02136 02136	Street, Market Street and Merrimac Street. Warren Square, Rox.	3	6	1	1	02114
Walter Street, W.R., Public way, from 1200 Centre Street to 873 South Street. 1 - 139, 66 - 182	20	4	5	6	02131	Note; see Joseph Warren Square. *Warren Square, W.R., Private way, from 24		_		_	
2 - 60 163 - 182	20 19	1 2	5 6	6 2/6	02131 02131	Green Street to 36 Green Street. Warren Street, Bri., Public way, from	19	6	6	2	02130
200 - 280 Waltham Street, B.P., Public way, from 550	20	1	5	2/6	02131	opposite 715 Cambridge Street to 1443 Commonwealth Avenue.	21	9	9	4	02135
Tremont Street to 100 Union Park Street. Walton Street, Dor., Public way, from 17	3	7	2	1	02118	Warren Street, Chsn., Public way, from Constitution Road to Church Court and 10 Thompson Square.					
<ul><li>Harley Street to 690 Washington Street.</li><li>Walworth Street, W.R., Public way, from 942 South Street to 4525 Washington Street at</li></ul>	17	9	4	7	02124	1 - 45, 2 - 110 53 - 109	2 2	1 3	1 1	1 1	02129 02129
Beech Street. 1 - 11, 2 - 18	20	4	5	6	02131	Warren Street, Rox., Public way, from 451 Blue Hill Avenue to opposite 2235 Washington Street.					
15 - 105, 24 - 106 111 - 231, 112 - 232	20 20	2 9	5 5	6 6	02131 02131	1 - 61 2 - 60 63 - 299, 64 - 264	9 8 12	5 4 1	7 7 7	10 10 10	02119 02119 02119
*Ward Court, S.B., Private way, from 28 Ward Street to northeasterly.	7	6	2	5	02127	268 - 370 303 - 417	12 12	4 5	7 7	10 10	02119 02119
Ward Street, Rox., Public way, from 607A Parker Street to St. Alphonsus Street at Huntington Avenue. 55 - 139	4	9	7	10	02120	372 - 432, 421 - 433 434 - 524 435 - 443 445 - 663, 528 - 648	12 12 12 12	6 6 2 2	7 7 7 7	10 10 10 10	02119 02121 02119 02121
70 - 176 141 - 175 <b>Ward Street,</b> S.B., from 362 Dorchester Street	10 4	1 10	8 7	10 10	02120 02120	Warrenton Place, B.P., Public way, from 78 Charles Street South to near 78 Warrenton Street.	5	1	2	1	02116
to southerly. Public way, from 362 Dorchester Street to opposite 59 Preble Street.						Warrenton Street, B.P., Public way, from 100 Stuart Street to Warrenton Place.					
*Private way, from 59 Preble Street to southerly.	7	6	2	5	02127	1 - 43, 2 - 48 50 - 112, 51 - 113	3 5	8 1	2 2	1 1	02116 02116

Street	Wd	Prec	Dist	PWI	) Zip	Street	Wd	Prec	Dist	PWI	D Zip
<b>Warwick Street,</b> Rox., Public way, from 96 Hammond Street to 85 Windsor Street. 1 - 59, 2 - 48 50 - 140, 61 - 139	9 9	3 4	7 7	10 10	02120 02120	Washington Street, Bri., Public way, from the Boston and Brookline Boundary Line to the Boston and Newton Boundary Line. 1 - 65	21	10	9	4	02146
Washburn Street, S.B., Public way, from 106 Boston Street to opposite 6 Howell Street.	7	8	2	5	02125	2 - 48 67 - 123, 84 - 108 116 - 198	21 21 21	12 10 11	9 9 9	4 4 4	02146 02135 02135
*Washington Place, Chsn., Private way, from 39 Washington Street to northeasterly.	2	1	1	1	02129	125 - 287 200 - 394, 301 - 431	21 22 22	9 3 9	9 9 9	4 4 4	02135 02135 02135
Washington Street, B.P., Rox., W.R., Public way, from 1 Court Street and 1 State Street to the Boston and Dedham Boundary Line. Note; there is a portion of Washington Street, from Arborway at Morton Street to 1 Hyde						398 - 434 437 - 517, 438 - 524 521 - 605, 526 - 606A 608 - 724 637 - 733	22 22 22 22 22 22	9 10 7 4 13	9 9 9 9 9	4 4 4 4	02135 02135 02135 02135 02135
Park Avenue at Tower Street. This portion was part of the original location of Washington Street, prior to its relocation in						Washington Street, Chsn., Public way, from Austin Street at New Rutherford Avenue to 34 Harvard Street.	2	1	1	1	02129
the "1980's", due to the construction of the new Forest Hills M.B.T.A. Railroad Station. This portion of Washington Street, is still a public way.						Washington Street, Dor., Rox., Public way, from near 1239 Adams Street and 2297 Dorchester Avenue at Pierce Square to 480 Blue Hill Avenue.					
public way. 1 - 125, 2 - 192, 210 - 426 194 - 208 432 - 950, 443 - 949 951 - 1129, 952 - 1130 1134 - 1370, 1135 - 1429 1384 - 1526 1433 - 1585 1528 - 1788 1595 - 1747 1759 - 2031 1800 - 1998 2000 - 2030 2037 - 2193 2038 - 2224 2201 - 2387, 2260 - 2380, 2397 - 2695, 2600 - 2698 2400 - 2584 2700 - 2816, 2709 - 2923 2818 - 3044 2935 - 3123 3050 - 3122 3124 - 3248 3125 - 3159 3163 - 3349, 3252 - 3314 3316 - 3490, 3355 - 3489 3492 - 3724, 3493 - 3651 3731 - 3799, 3742 - 3798 3801 - 3931, 3802 - 3936	3 3 3 3 8 9 8 9 8 8 9 8 8 9 8 8 9 8 8 9 8 8 9 8 8 9 8 8 9 8 8 9 8 8 9 8 8 9 8 8 9 8 8 9 8 9 8 8 9 9 8 8 9 9 8 8 9 9 8 8 9 9 8 8 9 8 9 9 8 8 9 8 8 9 8 8 9 8 8 9 8 8 9 9 8 8 8 9 8 9 8 8 8 9 8 8 9 8 8 8 9 8 8 9 8 8 9 8 8 8 8 8 9 8	6       8       8       7       1       1       2       2       3       3       4       4       5       1       2       3       3       4       4       5       1       2       3       4       4       5       1       2       3       4       4       5       1       2       3       4       4       5       1       2       3       4       4       5       1       2       3       4       4       5       1       2       3       4       4       5       1       2       3       4       4       5       1       2       3       4       4       5       1       2       3       4       4       5       1       2       3       4       4       5       1       3       4       5       5       4       6       7       8       7	7 6 7 6 6 6	2 2 2 2 2 2	02108 02109 02111 02118 02118 02118 02118 02118 02118 02118 02118 02119 02119 02119 02119 02119 02119 02119 02119 02119 02119 02130 02130 02130 02130	Blue Hill Avenue.         1 - 115, 2 - 98         119 - 139         120 - 340, 143 - 183         185 - 345         346 - 450, 347 - 457         461 - 585, 462 - 518         524 - 672         587 - 607         609 - 801         680 - 798         800 - 848         803 - 849         850 - 1022, 851 - 1041         1028 - 1172, 1043 - 1089         1103 - 1181         Washington Street, H.P., Public way, from 75         Neponset Avenue to Wakefield Avenue at         Needham Road.         Washington Street Place, H.P., Public way, from 148 Washington Street to approximately 483 feet southeasterly.         Water Street, B.P., Public way, from 33 Broad Street to 268 Washington Street.         Water Street, Dor., Public way, from 13 Lawley Street to Taylor Street opposite Pope	18 3	3 6 4 2 1 3 6 5 8 9 11 10 4 13 14 17 6	4 4 4 4 4 4 4 4 3 3 3 3 3 3 5 5 1	3 3 3 3 7 7 7 7 7 7 7 7 7 7 7 7 7 7 7 7	02121 02121 02121 02124 02124 02124 02124 02124 02124 02124 02124 02124 02124 02124 02124 02124 02126 02136 02136
3935 - 4143, 3940 - 4062 4070 - 4210 4151 - 4379 4228 - 4250 4256 - 4550	19 19 20 19 18	11 13 2 10 10	5 5 5 5 5	2 2/6 6 6	02131 02131 02131 02131 02131	John Paul II Park. <b>Waterloo Street,</b> H.P., Public way, from near 131 Neponset Valley Parkway to 70 Readville Street.	16 18	10 20	3 5	7 8	02122 02136
4387 - 4635 4552 - 4700 4645 - 4699	20 18 20	9 11 3	5 5 6	6 6 6	02131 02131 02131 02131	Waterlow Street, Dor., Public way, from 55 Harvard Street to 85 Harvard Street.	14	2	4	3	02121
4701 - 4995 4702 - 4772 4786 - 5200, 5001 - 5169, 5201 - 5341,	20 20 18	3 11	6 5	6 6	02131 02132 02132	Waterman Road, W.R., Public way, from near 167 Bourne Street to 108 Neponset Avenue.	19	12	6	2	02131
5206 - 5342	20	15	6	6	02132	*Waterside Avenue, S.B., Private way, from Fan Pier Boulevard to Marina Park Drive.	6	1	2	5	02210
						Waumbeck Street, Rox., Public way, from 131 Crawford Street to 517 Warren Street. 1 - 93 2 - 50 56 - 116, 97 - 115	12 12 12	2 9 8	7 7 7	10 10 10	02121 02121 02121

Wave Avenue, Dor., Public way, from 361 Savin Hill Avenue to approximately 146 feet northeasterly.

13 10 3 3 02125

Street	Wd	Prec	Dist	PWI	D Zip	Street	Wd	Prec	Dist	PWI	D Zip
Waverly Road, W.R., Private way, from 9 Centre Lane to opposite 2383 Centre Street.	20	5	6	6	02132	Webster Street, H.P., Public way, from 1172 Hyde Park Avenue to 1117 River Street.	18	13	5	8	02136
Waverly Street, Bri., Public way, from 12 Leo M. Birmingham Parkway to 420 Western Avenue.	22	5	9	4	02135	Webster Street, W.R., Private way, from 50 Moville Street to 223 Spring Street.	20	5	6	6	02132
Waverly Street, Rox., Public way, from 139 Blue Hill Avenue to 270 Warren Street at						*Wedgemere Road, W.R., Private way, from 2300 Centre Street to approximately 564 feet southeasterly.	20	5	6	6	02132
Copeland Street. *Way Street, H.P., Private way, from 14 Davison Street to 1172 River Street.	12 18	4 13	7 5	10 8	02119 02136	Wedgewood Road, W.R., Public way, from opposite 55 Buchanan Road to 123 Weld Street.	20	6	6	6	02131
Wayburn Road, W.R., Public way, from 32 Eastland Road to 68 Eastland Road.	10	7	6	2	02130	*Wedmore Street, Dor., Private way, from 265 Savin Hill Avenue to northeasterly.	13	10	3	3	02131
Wayland Street, Dor., Rox., Public way, from 13 Dacia Street to between 151 and 167						Weeks Avenue, W.R., Public way, from 33 Alpheus Road to opposite 15 Grew Hill Road.	18	22	5	8	02131
Magnolia Street. 1 - 77, 2 - 72 74 - 120, 81 - 121	13 13	4 1	7 7	3 3	02125 02125	Weitz Street, Bri., Public way, from 15 Bayard Street to 149 Franklin Street.	22	1	9	4	02134
<b>*Waymount Street,</b> Rox., Private way, from opposite 125 Parker Hill Avenue to Sachem Street at Iroquois Street.	10	4	7	10	02120	Weld Avenue, W.R., Public way, from 1979 Columbus Avenue to between 73 and 85 School Street.	11	5	7	2/10	02119
<ul><li>Wayne Street, Rox., Public way, from 545 Blue Hill Avenue to 92 Maple Street.</li></ul>	10	7	, 7	10	02120	Weld Street, W.R., Public way, from 265 Corey Street to near 184 Walter Street.	•		_		
Weaver Court, Rox., Public way, from Weaver Way to approximately 108 feet northerly.	11	2	7	10	02119	1 - 89, 18 - 90 2 - 16 99 - 327, 100 - 328 337 - 505, 338 - 534	20 20 20 20	1 4 6 19	5 5 6 6	6 6 6	02131 02131 02131 02132
Weaver Way, Rox., from Academy Road to Ritchie Street between Marcella Street and Slayton Way.						511 - 651, 538 - 566, 604 - 650 570 - 598 Weld Hill Street, W.R., Public way, from 36	20 20	20 18	6 6	6 6	02132 02132
Public way, from Academy Road to approximately 143 feet east of Weaver Court. *Private way, from the end of the public way to Ritchie Street between Marcella Street and Slayton Way.	11	2	7	10	02119	Hyde Park Avenue to approximately 200 feet southeast of Wachusett Street at Forest Hills Cemetery. Odd Even	19 11	7 8	6 6	2 2	02130 02130
Webb Park, S.B., Public way, from 531 East Sixth Street to approximately 123 feet	7	2	2	5	02127	Weldon Street, Rox., Public way, from 16 Holborn Street to opposite 26 Quincy Street.	12	6	7	10	02121
southerly. Webber Street, Rox., Public way, from 909 Albany Street to approximately 355 feet						Well Street, B.P., Public way, from Franklin Street between Broad Street and India Street to Wharf Street.	3	6	1	1	02110
northwesterly. <b>Webley Street,</b> Bri., Public way, from 26 Armington Street to approximately 256 feet	8	4	7	1	02119	Welland Road, W.R., Public way, from 75 Sanborn Avenue to 146 Temple Street.	20	13	6	6	02132
southeasterly at the Stanley A. Ringer Playground. Odd	21	7	0	4	02134	Welles Avenue, Dor., Public way, from 1759 Dorchester Avenue to 670 Washington Street. 1 - 81	17	9	4	7	02124
Even *Webster Avenue, E.B., Private way, from	21	6	9 9	4	02134	2 - 74 82 - 168, 85 - 167	17 16	6 3	4 3	7 7	02124 02124
349 Sumner Street to 138 Webster Street. Webster Place, B.P., Private way, from 16	1	1	1	9	02128	Wellesley Park, Dor., Public way, from 56 Melville Avenue to 280 Park Street.	17	3	4	7	02124
Fleet Street to northeasterly. Webster Place, E.B., Private way, from 255	3	1	1	1	02113	*Wellington Place, Chsn., Private way, from 36 St. Martin Street to northwesterly.	2	7	1	1	02129
Webster Street to southeasterly. Webster Square, B.P.	1	1	1	9	02128	Wellington Street, B.P., Public way, from Claremont Street to 559 Columbus Avenue. Odd	4	4	7	1	02118
Note; see Daniel Webster Square. Webster Square, H.P., at the junction of						Even Wellington Hill Footway, Dor., Public way,	9	2	7	1	02118
Central Street and Webster Street. Webster Street, E.B., Public way, from 487	18	13	5	8	02136	from 626 Walk Hill Street to 62 Wellington Hill Street.	14	8	4	7	02126
Sumner Street to approximately 90 feet northwest of 24 Orleans Street. 1 - 119, 2 - 124	1	3	1	9	02128	Wellington Hill Street, Dor., Public way, from opposite 1292 Blue Hill Avenue to 663 Morton Street.				_	
123 - 295, 126 - 280	1	1	1	9	02128	1 - 19, 71 - 159, 118 - 160 2 - 116, 25 - 61	14 14	14 8	4 4	7 7	02126 02126

Street	Wd	Prec	Dist	PWI	D Zip	Street	Wd	Prec	Dist	PWI	) Zip
*Wellsmere Park, W.R., Private way, from 88 Wellsmere Road to northeasterly.	18	10	5	6	02131	West Street, H.P., Public way, from the Neponset River to 624 Poplar Street.	10	15	F	0	02126
Wellsmere Road, W.R., Public way, from 239 Kittredge Street to 188 Roslindale Avenue and 140 Walworth Street. 1 - 49, 2 - 50 53 - 115, 54 - 110	20 18	9 10	5 5	6 6	02131 02131	1 - 67, 2 - 14 18 - 158 75 - 151 161 - 411 162 - 420	18 18 18 18 18	15 13 14 22 12	5 5 5 5 5	8 8 8 8	02136 02136 02136 02136 02136
Wellsmere Terrace, W.R., Public way, from 66 Wellsmere Road to approximately 222 feet northeasterly.	18	10	5	6	02131	<ul> <li>*West Bellflower Street, Dor., Private way, from 143 Boston Street to northwesterly.</li> <li>West Boundary Road, H.P., W.R., from 322</li> </ul>	7	8	2	3	02125
Welton Road, W.R., Public way, from 500 La Grange Street to approximately 250 feet southwesterly.	20	13	6	6	02132	Turtle Pond Parkway to 4988 Washington Street. Note; this is a park road, under the care,	20	3	C	6	02132
*Wendell Place, S.B., Private way, from 69 Preble Street to southeasterly.	7	6	2	5	02127	control and custody of the D.C.R. <b>West Boundary Road,</b> W.R., Public way, from opposite 4975 Washington Street to	20	3	6	0	02132
Wendell Street, B.P., Public way, from 76 Batterymarch Street to 107 Broad Street.	3	6	1	1	02110	approximately 3,500 feet southeasterly. Westbourne Street, W.R., Public way, from	20	3	6	6	02132
Wendeller Street, S.B., Public way, from 44 General William H. Devine Way to between 43 and 65 Preble Street.	7	6	2	5	02127	opposite 353 Cornell Street to 732 West Roxbury Parkway. Odd Even	20 20	9 8	5 5	6 6	02131 02131
Wendover Street, Dor., Public way, from 742 Dudley Street to 32 Humphreys Street.	7	10	7	3	02125	Westbourne Terrace, Bri., Public way, from 185 Corey Road to the Boston and Brookline				0	
Wenham Street, W.R., Public way, from 12 Walk Hill Street to 31 Weld Hill Street.	19	7	6	2	02130	Boundary Line. West Broadway, S.B., Public way, from	21	10	9	4	02146
<ul><li>Wenlock Road, Dor., Public way, from 710 Gallivan Boulevard to 72 Minot Street.</li><li>Wenonah Street, Rox., Public way, from 21</li></ul>	16	9	3	7	02122	between 100 and 150 Dorchester Avenue to between 81 and 100 Dorchester Street. 1 - 223, 2 - 296	6	1	2	5	02127
Elm Hill Avenue to opposite 21 Waumbeck Street.	12	9	7	10	02121	227 - 299 300 - 414, 301 - 415 416 - 486, 417 - 479	6 6 6	2 3 4	2 2 2	5 5 5	02127 02127 02127
Wensley Street, Rox., Public way, from 19 Bucknam Street to 69 Heath Street at General Heath Square.						Westbrook Street, E.B., from 863 Saratoga Street to southeasterly. Public way, from 863 Saratoga Street to 700					
1 - 85, 2 - 50 54 - 80	10 10	5 6	8 6	10 10	02120 02120	Bennington Street. *Private way, from 709 Bennington Street to southeasterly.	1 1	1/12/1	3 1	9	02128
<ul><li>Wentworth Street, Dor., Public way, from 100 Norfolk Street to 2 Wentworth Terrace.</li><li>Wentworth Terrace, Dor., Public way, from</li></ul>	17	8	4	7	02124	West Brookline Street, B.P., Public way, from opposite 189 Warren Avenue to 11 Aguadilla	11	1/12/1	51	,	02120
25 Dunbar Avenue to opposite 65 Wentworth Street.	17	8	4	7	02124	Street and after an interval, from San Juan Street to 1525 Washington Street. 49 - 147, 50 - 146	9	1	2	1	02118
Wesley Place, B.P., Public way, from 288 Hanover Street to approximately 122 feet northwesterly.	3	3	1	1	02113	151 - 191 152 - 206, 193 - 205 West Canton Street, B.P., Public way, from	4 4	1 3	2 2	1 1	02118 02118
Wesley Street, Chsn., Public way, from 2 Pearl Street to 41 Sullivan Street.	2	6	1	1	02129	Carleton Street to 627 Tremont Street. 136 - 170, 137 - 205 172 - 206	4 4	1 3	2 2	1 1	02118 02118
Wesleyan Place, B.P., Private way, from 38 Bromfield Street to southwesterly.	3	6	1	1	02108	207 - 245, 208 - 240 West Cedar Street, B.P., Public way, from	4	2	2	1	02118
Wessex Street, Dor., Public way, from 400 Gallivan Boulevard to 28 Weyanoke Street.	16	11	3	7	02124	opposite 326 Cambridge Street at Charles Circle to 57 Chestnut Street. 1 - 3, 2 - 114	5	5	8	1	02108
<ul><li>West Street, B.P., Public way, from 147 Tremont Street to 509 Washington Street.</li><li>West Street, Chsn., Public way, from Alford</li></ul>	3	8	2	1	02111	5 - 31 33 - 115	5 5 5	3 4	8 8	1 1	02108 02114
Street between Arlington Avenue and Main Street at Sullivan Square to Beacham Street near Main Street.	2	7	1	1	02129	Westchester Road, W.R., Public way, from 1091 Centre Street to approximately 348 feet northwest of Calvin Road.	19	2	2	2	02130
						West Concord Street, B.P., Public way, from 708 Tremont Street to 1631 Washington Street.	9	2	7	1	02118
						Westcott Street, Dor., Public way, from 192 Talbot Avenue to 622 West Park Street.	14	2	4	3	02124

Street	Wd	Prec	Dist	PW	D Zip	Street	Wd	Prec	Dist	PWI	D Zip
<ul> <li>*Westcott Street South, Dor., Private way from 148 Bernard Street to opposite 202 Talbot Avenue.</li> <li>*Westcott Terrace, Dor., Private way from</li> </ul>	14	2	4	3	02124	West Fourth Street, B.P., S.B., Public way, from Albany Street between Frontage Road and the Broadway Bridge to B Street between Gold Street and Silver Street and after an					
112 Bernard Street to 120 Westcott Street South.	14	2	4	3	02124	interval, from 221 D Street to 119 Dorchester Street. 1 - 177, 2 - 178	6	1	2	5	02127
West Cottage Street, Dor., Rox., Public way, from opposite 133 Blue Hill Avenue to 553 Dudley Street.						308 - 402, 309 - 403 409 - 461 410 - 462 From Albony Street to Derebector	6 7 6	3 4 4	2 2 2	5 5 5	02127 02127 02127
1 - 57 2 - 30 32 - 112 69 - 111	8 13 13 8	5 2 1 7	7 7 7 7	3 3 3 3	02125 02125 02125 02125	From Albany Street to Dorchester Avenue. <b>*Westgate Road,</b> W.R., Private way, from opposite 42 Bryon Road within the Town of	8	1	2	5	02118
West Dedham Street, B.P., Public way, from 608 Tremont Street to near 1421 Washington Street at Pelham Street.	9	1	2	1	02118	Newton to approximately 1,400 feet southeasterly. Westglow Street, Dor., Public way, from 612	20	20	6	6	02132
West Eagle Street, E.B., Public way, from 401 Border Street to 220 Brooks Street.	1	8	1	9	02128	Adams Street to approximately 98 feet northeast of 30 Frost Avenue.	16	7	3	7	02122
West Eighth Street, S.B., Public way, from 239 Dorchester Street to approximately 252 feet northwest of 120 D Street. 77 - 99, 78 - 198	6	2	2	5	02127	West Haven Street, B.P., Private way, from Newland Street between Rutland Street and West Newton Street to the rear of 684 Tremont Street.	9	1	2	1	02118
103 - 223, 200 - 222 Westerly Street, Rox., Public way, from 347 Centre Street to opposite 23 Sunnyside Street.	7 10	2 5 9	2 2 6	5 2	02127	<b>*West Hill Place,</b> B.P., Private way, from 160 Charles Street to between 22 and 30 Embankment Road.	5	5	8	1	02114
Western Avenue, Bri., Public way, from the Boston and Cambridge Boundary Line to Arsenal Street at the Boston and Watertown	10	,	0	2	02130	West Howell Street, Dor., Public way, from 123 Boston Street to approximately 351 feet northwesterly.	7	8	2	3	02125
Boundary Line. Note; the portion of Western Avenue and Arsenal Street Bridge, between the Boston and Watertown Boundary Line, is under the						Westinghouse Plaza, H.P., Private way, from 58 Neponset Valley Parkway to Readville Street.	18	20	5	8	02136
care, control and custody of the D.C.R. 1 - 305, 2 - 222 224 - 372	22 22	1 2	9 9	4	02134 02134	Westland Avenue, Rox., Public way, from 86 Hemenway Street to near 301 Massachusetts Avenue at St. Stephen Street.	4	7	8	10	02115
307 - 561, 380 - 538 544 - 562 West Fifth Street, S.B., Public way, from 220	22 22	5 12	9 9	4 4	02135 02135	Westland Entrance, Rox., from opposite 59 Fenway to opposite 86 Hemenway Street at Westland Avenue.					
Dorchester Avenue to 50 B Street and after an interval, from 201 D Street to 147 Dorchester Street.	ſ	1	2	F	02127	<b>Note;</b> this is a park road, under the care, control and custody of the Boston Parks and Recreation Department.	4	7	8	10	02115
1 - 49, 2 - 50, 165 - 205 160 - 254, 209 - 253 256 - 298, 257 - 295	6 6 7	1 3 4	2 2 2	5 5 5	02127 02127 02127	West Main Street, W.R., Public way, from opposite 520 Harvard Street and 1 Morton Street to approximately 1,260 feet	14	0	4	7	02124
West Fifth Street Place, S.B., Private way, from 25 West Fifth Street to southwesterly.	6	1	2	5	02127	southwesterly. West Milton Place, H.P., Private way, from 52	14	9	4	7	02124
West First Street, S.B., Public way, from A Street between Richards Street and West Second Street to the South Boston Haul Road and after an interval, from B Street to 7 Dorchester Street.						West Milton Street to northeasterly. West Milton Street, H.P., Public way, from Sprague Street near 59 Milton Street and 174 Readville street to the Boston and Dedham	18	20	5	8	02136
1 - 299, 2 - 296 304 - 424, 305 - 423	6 6	1 4	2 2	5 5	02127 02127	Boundary Line. Westminster Avenue, Rox., Public way, from	18	20	5	8	02136
Westford Place, Bri., Private way, from 23 Westford Street to southwesterly.	22	2	9	4	02134	between and opposite 310 and 340 Walnut Avenue to 3012 Washington Street.	11	3	7	10	02119
Westford Street, Bri., Public way, from opposite 9 Raymond Street to 32 Raymond Street.	22	2	9	4	02134	Westminster Street, H.P., Public way, from between 85 and 91 Providence Street to 219 Wood Avenue.	10	14	F	0	02126
						1 - 73, 2 - 78 77 - 181 82 - 172	18 18 18	14 15 8	5 5 5	8 8 8	02136 02136 02136
						Westminster Street, Rox., Public way, from 2 Greenwich Street to 60 Hammond Street.	9	3	7	10	02120
						Westminster Terrace, Bri., Private way, from 50 Chestnut Hill Avenue to northeasterly.	22	3	9	4	02135

Street	Wd	Prec	Dist	PW	D Zip	Street	Wd	Prec	Dist	PW	D Zip
*Westminster Terrace, Rox., Private way, from 19 Westminster Avenue to southwesterly.	11	3	7	10	02119	West Selden Street, Dor., Public way, from opposite 31 Crossman Street to 915 Morton Street.					
<b>*Westmoor Circle,</b> W.R., Private way, from 105 Westmoor Road to approximately 100 feet northwesterly.	20	3	6	6	02132	Odd Even West Service Road, S.B., Public way, from	18 18	2 1	4 4	7 7	02126 02126
*Westmoor Road, W.R., Private way, from 60 Running Brook Road to 22 Willers Street.	20	3	6	6	02132	Boston Wharf Road to the South Boston Haul Road.	6	6	1	5	02210
*Westmoor Terrace, W.R., Private way, from 95 Westmoor Road to approximately 340 feet northwesterly.	20	3	6	6	02132	West Seventh Street, S.B., Public way, from 284 Dorchester Avenue at B Street to 197 Dorchester Street.					
Westmore Road, Dor., Public way, from 92 Deering Road to opposite 132 Hazleton	20	5	0	0	02132	1 - 47, 2 - 48 51 - 191, 52 - 146 150 - 192 195 - 229, 196 - 230	6 6 7	1 2 3 5	2 2 2 2	5 5 5 5	02127 02127 02127 02127 02127
Street. 1 - 89, 40 - 90 2 - 38	14 14	8 14	4 4	6 7	02126 02126	West Sixth Street, S.B., Public way, from 250 Dorchester Avenue to 30 B Street and after an	,	5	2	5	02127
Westmoreland Street, Dor., Public way, from 707 Adams Street to 9 Fairfax Street.	16	8	3	7	02124	<ul><li>interval, from 167 D Street to 169 Dorchester Street.</li><li>Note; a portion of West Sixth Street, between</li></ul>					
Westmount Avenue, W.R., Public way, from 31 Dent Street to 42 Mt. Vernon Street. 1 - 51	20	12	6	6	02132	30 B Street and 250 Dorchester Avenue, is inaccessible as a public way. 1 - 27, 2 - 26	6	1	2	5	02127
2 - 40, 53	20	13	6	6	02132	132 - 180, 133 - 179	6 6	2	2	5	02127
West Newton Street, B.P., Public way, from 120 Huntington Avenue to Washington Street between Rutland Street and West Brookline						183 - 225, 184 - 226 229 - 263 230 - 264	6 7 7	3 5 4	2 2 2	5 5 5	02127 02127 02127
Street. 35 - 111, 36 - 110 113 - 223, 116 - 168	9 4	1 3	2 2	1 1	02118 02118	West Sorrento Street, Bri., from 31 Hopedale Street to southeasterly and from 30 Hopedale Street to northwest of 40 Eatonia Street.					
114, 170 - 226 230 - 284, 231 - 251	4 4	4 5	7 7	1 1	02118 02118	Public way, from 30 Hopedale Street to 40 Eatonia Street.					
255 - 281	4	2	2	1	02118	*Private way, from 31 Hopedale Street to					
West Ninth Street, S.B., Public way, from 101 D Street to 261 Dorchester Street.	7	5	2	5	02127	southeasterly and from 40 Eatonia Street to northwesterly. West Springfield Street, B.P., Public way,	22	1	9	4	02134
<b>*Weston Street,</b> H.P., Private way, from Acton Street to opposite 15 Upton Street.	18	19	5	8	02136	from 560 Columbus Avenue to 1721 Washington Street.	0	2	7	1	02110
Westover Street, W.R., Public way, from 50 Farmington Road to 583 Weld Street.	20	20	6	6	02132	67 - 175, 68 - 224 185 - 225	9 4	2 4	7 7	1 1	02118 02118
West Park Street, Dor., Public way, from 66 Bernard Street to Standish Street at the M.B.T.A. Railroad.	14	2	4	3	02124	West Third Street, S.B., Public way, from 51 and 66 Dorchester Street to 49 West Second Street.	_		_	_	
West Roxbury Parkway, W.R., from 4635 Washington Street to the Boston and						1 - 191, 2 - 174A 176 - 276, 193 - 301 280 - 352, 303 - 367	6 6 6	1 3 4	2 2 2	5 5 5	02127 02127 02127
Brookline Boundary Line. <b>Note;</b> this is a park road, under the care, control and custody of the D.C.R.						West Tremlett Street, Dor., Public way, from 487 Washington Street to 125 Whitfield	17	3	4	7	02124
240 - 434 243 - 475	20 20	6 19	6 6	6 6	02132 02132	Street.	17	3	4	1	02124
436 - 566, 477 - 615	20	7	6	6	02132	Westview Street, Dor., Public way, from Stratton Street at Blue Hill Avenue to					
568 - 730 617 - 651	20 20	8 11	5 6	6 6	02131 02131	approximately 1,924 feet easterly.	1.4	10	4	7	00104
655 - 771	20	10	6	6	02131	1 - 25, 60 - 240 2 - 26	14 14	10 2	4 4	7 7	02124 02124
732 - 884	20	9	5	6	02131	Westville Street, Dor., Public way, from 29					
West Rutland Square, B.P., Public way, from Claremont Street to 495 Columbus Avenue.	4	4	7	1	02118	Bowdoin Street to 12 Corwin Street. 1 - 129, 2 - 128	15	5	4 3	3	02124
West School Street, Chsn., Public way, from 232 Main Street to New Rutherford Avenue between Austin Street and Essex Street.	2	1	1	1	02129	131 - 263 132 - 230 242 - 264	15 15 15	8 5 9	3 4 3	3 3 3	02122 02122 02122
West Second Street, S.B., Public way, from Dorchester Avenue between Gillette Park and West Broadway to 25 Dorchester Street.						Westville Terrace, Dor., Public way, from 74 Westville Street to approximately 197 feet northwesterly.	15	5	4	3	02124
1 - 249, 2 - 304	6	1	2 2	5	02127	West Walnut Park, Rox., Public way, from					
257 - 305 310 - 450, 311 - 463	6 6	3 4	2	5 5	02127 02127	between 120 and 153 Amory Street to 3037 Washington Street.	11	4	6	10	02119

Street	Wd	Prec	Dist	PWI	D Zip	Street	Wd	Prec	Dist	PWI	D Zip
Westwind Road, Dor., Private way, from North Point Drive to South Point Drive.	13	3	3	3	02125	Whitfield Street, Dor., Public way, from 29 Norfolk Street to 552 Park Street.					
<b>*Westwood Street,</b> Dor., Private way, from Wilrose Street to southwesterly.	14	1	4	3	02121	1 - 25, 2 - 98 29 - 147, 112 - 158	17 17	5 3	4 4	7 7	02124 02124
Weyanoke Street, Dor., Public way, from opposite 62 Carruth Street to Wessex Street.	16	11	3	7	02124	Whitford Street, W.R., Public way, from 106 Kittredge Street to 385 Poplar Street. 1 - 21, 2 - 22	18	10	5	6	02131
Weybosset Street, Dor., H.P., Public way, from 621 Cummins Highway and near 204						25 - 139, 26 - 136 Whiting Street, Rox., Public way, from 202A	18	9	5	6	02131
Greenfield Road to opposite 50 Mariposa Street.	18	6	5	8	02126	Warren Street to 59 Winthrop Street. Whitman Street, Dor., Public way, from 138	12	1	7	10	02119
Weymouth Avenue, W.R., from 5011 Washington Street to Cowan Avenue. Public way, from 5011 Washington Street to						Norfolk Street to approximately 792 feet southeasterly.	17	8	4	7	02124
approximately 410 feet northwesterly. *Private way, from the end of the public way to Cowan Avenue.	20	3	6	6	02132	Whitridge Street, Dor., Public way, from 33 Hill Top Street to 175 Milton Street.	16	12	3	7	02124
Wharf Street, B.P., Public way, from 102 Broad Street to Well Street.	3	6	1	1	02110	Whittemore Street, W.R., Public way, from opposite 12 Crest Street to 71 Montview Street.	20	12	6	6	02132
Wharton Court, H.P., Public way, from 40 Dietz Road to approximately 180 feet easterly.	18	19	5	8	02136	Whittemore Terrace, Dor., Public way, from 43 Hancock Street to approximately 211 feet southwesterly.	15	1	3	3	02125
Wheatland Avenue, Dor., from 505 Washington Street to southwesterly at the M.B.T.A. Railroad.						Whitten Street, Dor., Public way, from 447 Adams Street to 1686 Dorchester Avenue. 3 - 71, 6 - 50	16	4	3	7	02122
Public way, from 505 Washington Street to opposite 289 Norwell Street. *Private way, from 289 Norwell Street to						58 - 74 Whittier Place, B.P., Private way, from Martha	16	5	3	7	02122
southwesterly at the M.B.T.A. Railroad. 1 - 117, 2 - 62 66 - 116	17 17	3 5	4 4	7 7	02124 02124	Road between Amy Court and Charles Street to southwesterly.	3	5	8	1	02114
Wheatley Way, Rox., Public way, from 99 Eustis Street to 130 Zeigler Street.	8	4	7	10	02119	Whittier Street, Rox., Public way, from Cabot Street to 1176 Tremont Street.	9	4	7	10	02120
*Wheelock Avenue, Dor., Private way, from 13 Hancock Street to southwesterly.	13	5	, 7	3	02115	Whittlers Alley, B.P., Private way, from 266 Commercial Street to northwesterly.	3	1	1	1	02113
*Whipple Avenue, W.R., Private way, from Brookway Road to 4024 Washington Street.		11	5	6	02125	Wichita Terrace, Dor., Public way, from 19A River Street to approximately 257 feet northwesterly.	17	14	3	7	02126
*Whipple Street, Rox., Private way, from 120 Norway Street to southwesterly.	4	6	8	10	02101	Widett Circle, Rox., Public way, from Frontage Road at the Southeast Expressway					
Whitby Street, E.B., from 70 Ashley Street to 8 Ford Street.						opposite South Bay Avenue to Frontage Road at the Southeast Expressway opposite South Bay Avenue.	8	1/2	2	5	02118
Public way, from 8 Ford Street to approximately 440 feet northwesterly. *Private way, from the end of the public way						Wiget Street, B.P., Public way, from near 7 North Margin Street to 90 Salem Street.	3	4	1	1	02113
to 70 Ashley Street. Whitby Terrace, Dor., Public way, from 65	1	13	1	9	02128	Wiggin Street, B.P., Public way, from 31 North Bennet Street to 40 Tileston Street.	3	2	1	1	02113
Pleasant Street to approximately 286 feet southwesterly.	13	9	3	3	02125	Wigglesworth Street, Rox., Public way, from 660 Huntington Avenue to 1605 Tremont Street.					
Whitcomb Avenue, W.R., Public way, from near 1125 Centre Street between Allandale Street and Westchester Road to 66 Malcolm Road.	19	2	6	6	02130	1 - 49 2 - 24 26 - 34	10 10 4	2 3 10	8 8 8	10 10 10	02120 02120 02120
White Street, E.B., Public way, from 401 Border Street to near 196 Trenton Street.	19	2	0	0	02150	*Wilbert Circle, W.R., Private way, from 37 Lorne Street to 29 Wilbert Road.	14	9	4	7	02124
1 - 95, 2 - 92 94 - 118	1 1	8 9	1 1	9 9	02128 02128	*Wilbert Road, W.R., Private way, from 156 American Legion Highway to approximately		C		_	0010
*White Street Place, E.B., Private way, from 38 White Street to northerly.	1	8	1	9	02128	720 feet southeasterly. *Wilbert Road, W.R., Private way, from 301	14	9	4	7	02124
White Oak Road, W.R., Public way, from 126 Wren Street to 142 Wren Street.	20	4	6	6	02132	Harvard Street to approximately 580 feet northwesterly.	14	9	4	7	02124
						*Wilbur Court, E.B., Private way, from 319 Sumner Street to southwesterly.	1	3	1	9	02128

Street	Wd 1	Prec	Dist	PWI	D Zip	Street	Wd	Prec	Dist	PW	D Zip
<b>Wilbur Street,</b> Dor., Public way, from 7 Cushing Avenue to 4 Upham Avenue.	13	5	7	3	02125	William Jackson Avenue, Bri., Public way, from 112 Academy Hill Road to 81 Chestnut					
Wilcock Street, Dor., Public way, from 1107 Blue Hill Avenue to near 636 Morton Street.	14	11	4	7	02124	Hill Avenue. Odd Even	21 22	13 9	9 9	4 4	02135 02135
Wilcox Road, Dor., Public way, from 54 Beaumont Street to opposite 56 Elmer Road.	16	8	3	7	02124	Williams Avenue, H.P., Public way, from 722 Truman Parkway to the Boston and Milton					
<b>*Wilcutt Road,</b> Dor., Private way, from 63 Rosseter Street to southwesterly.	14	4	4	3	02121	Boundary Line. 2 - 38 9 - 55	18 18	16 18	5 5	8 8	02136 02136
Wilder Street, Dor., Private way from between 74 and 94 Geneva Avenue to 34 Oldfields Road.	14	3	4	3	02121	48 - 66, 65 - 169 80 - 170	18 18 18	17 16	5 5 5	8 8	02130 02136 02136
Wildwood Street, Dor., from 40 Woolson	14	3	4	3	02121	Williams Street, Rox., Public way, from 720 Shawmut Avenue to 2115 Washington Street.	9	4	7	10	02119
Street to northeast of 31 Middleton Street. Public way, from 40 Woolson Street to opposite 31 Middleton Street. *Private way, from 31 Middleton Street to northeasterly.						Williams Street, W.R., Public way, from Call Street, opposite 142 Carolina Street and Everett Street to 265 Forest Hills Street. 1 - 9	11	10	6	2	02130
1 - 3, 2 - 4		13	4	7	02124	2 - 8 12 - 202	19 11	6 7	6 6	2 2	02130 02130
6 - 64, 7 - 53 55 - 93, 66 - 94	14 14	5 5	4 4	7 7	02124 02126	12 - 202 13 - 167	11	8	6	$\frac{2}{2}$	02130
<ul><li>Wilkes Passage, B.P., Public way, from opposite 32 Bradford Street to opposite 1264 Washington Street.</li><li>Note; this passage, runs parallel with Peters Park.</li></ul>	3	7	2	1	02118	William T. Morrissey Boulevard, Dor., from Columbia Road at Kosciuszko Circle to the Neponset River Bridge. Note; this boulevard, is under the care, control and custody of the D.C.R.	12	2	2	2	00105
<b>*Wilkins Place,</b> W.R., Private way, from 32 Sycamore Street to northerly.	19	10	5	3	02131	1 - 201, 2 - 200 204 - 552, 205 - 553 620 - 780, 621 - 781	13 13 16	3 10 2	3 3 3	3 3 7	02125 02125 02122
Wilkinson Park, Dor., Public way, from 56 East Street to approximately 245 feet southeasterly.	15	4	3	3	02122	784 - 848, 785 - 849 856 - 1176, 857 - 1177 <b>Willis Street,</b> Dor., Public way, from 11	16 16	5 10	3 3	7 7	02122 02122
Willers Street, W.R., Public way, from near 102 Edgemere Road to approximately 20 feet southeast of Fensmere Road.	20	3	6	6	02122	Pleasant Street, Doil, Fublic Way, Hom TT Pleasant Street to 36 Sumner Street. 1 - 15, 2 - 50 19 - 49	13 7	6 9	3 2	3 3	02125 02125
*Willet Street, W.R., Private way, from Eagle Street to 4935 Washington Street.		10	6	6	02132	Williston Road, Bri., Public way, from opposite 94 Corey Road to the Boston and Brookline Boundary Line.	21	12	9	4	02146
William C. Kelly Square, E.B., at the junction of Bennington Street, Border Street,						*Willoughby Place, Rox., Private way, from opposite 14 Blanchard Street to northwesterly.	9	5	7	10	02110
Liverpool Street, Meridian Street and Saratoga Street. 1 - 9, 14 - 16, 66 - 68	1	6	1	9	02128	Willoughby Street, Bri., Public way, from 51 Glenmont Road to 21 Rogers Park Avenue.					
20 - 34, 21 - 35 William Cardinal O'Connell Way, B.P.,	1	4	1	9	02128	1 - 47, 24 - 46 2 - 16	22 22	8 9	9 9	4 4	02135 02135
Public way, from 51 Blossom Street to 20 Staniford Street.	3	5	8	1	02114	Willow Avenue, H.P., Public way, from 923 Hyde Park Avenue to 151 Providence Street.	18	14	5	8	02136
William E. Mullins Way, B.P., Public way, from 321 Harrison Avenue to Washington Street between Herald Street and Traveler						Willow Court, Dor., Public way, from Allstate Road near Massachusetts Avenue to near 59 Enterprise Street.	7	8	2	3	02125
Street.	3	8	2	1	02118	Willow Street, B.P., Public way, from 37					
<ul> <li>William F. McClellan Highway, E.B., from the East Boston Expressway at 398 Bennington Street to the Boston and Revere Boundary Line.</li> <li>Note; this highway, is under the care, control and custody of the MassDOT.</li> </ul>	1	10	1	0	02128	Chestnut Street to 86 Mt. Vernon Street. <b>Willow Street,</b> W.R., from 32 Farmington Road to approximately 358 feet southeast of 1780 Centre Street. Public way, from 32 Farmington Road to 1785 Centre Street.	5	3	8	1	02108
1 - 21, 2 - 22 23 - 275, 24 - 306	1 1	10 11	1 1	9 9	02128 02128	Private way, from 1780 Centre Street to					
279 - 381, 310 - 412 383 - 483, 414 - 514	1 1	13 14	1 1	9 9	02128 02128	approximately 358 feet southeasterly. 1 - 123, 2 - 168 127 - 271, 176 - 280	20 20	18 20	6 6	6 6	02132 02132
William J. Day Boulevard, Dor., S.B., from Castle Island to Kosciuszko Circle. Note; this is a park road, under the care, control and curtody of the D.C.P.	6/7	1/0	2	3	02125	Willow Terrace, W.R., Public way, from 128 Willow Street to approximately 240 feet southwesterly.		18	6	6	02132
control and custody of the D.C.R.	6/7	1/9	2	3	02125				~	~	

Street	Wd	Prec	Dist	PWI	D Zip	Street	Wd	Prec	Dist	PWI	D Zip
Willowdean Avenue, W.R., Public way, from 8 Parklawn Road to 360 Veterans of Foreign Wars Parkway.	20	19	6	6	02132	Winchester Terrace, W.R., Public way, from 29 Westchester Road to approximately 290 feet northeasterly.	19	2	6	2	02130
Willow Pond Road, W.R., from opposite 220 Jamaicaway to the Boston and Brookline						Windermere Road, Dor., Public way, from 102 Cushing Avenue to 107 Stoughton Street.	13	6	3	3	02125
Boundary Line. <b>Note;</b> this is a park road, under the care, control and custody of the D.C.R.						Windham Road, H.P., W.R., Public way, from 260 Austin Street to 85 Dale Street.	18	22	5	8	02136
Northeasterly side. Southwesterly side.	10 10	8 9	8 6	2 2	02132 02132	Windom Street, Bri., Public way, from 159 Cambridge Street to approximately 95 feet northwest of 60 Hopedale Street.	22	1	9	4	02134
Willowwood Street, Dor., Public way, from 355 Norfolk Street to 166 Woodrow Avenue. 1 - 31	14	12	4	7	02124	Windsor Street, Rox., Public way, from 675 Shawmut Avenue between Hammond Street	22	1	-	·	02131
2 - 104, 35 - 105 Wilmington Avenue, Dor., Public way, from	14	13	4	7	02124	and Melnea Cass Boulevard to near 46 Warwick Street. <b>Winfield Street</b> , S.B., Public way, from 460	9	3	7	1	02120
14 Gallivan Boulevard to opposite 18 Ogden Street. 1 - 103, 2 - 96	17	12	3	7	02124	East Eighth Street, 5.5., Fusher way, from 400 East Eighth Street to 431 East Seventh Street. *Wingate Road, H.P., Private way, from 224	7	3	2	5	02127
100 - 174, 111 - 183 Wilmore Street, Dor., Public way, from 1326	17	4	3	7	02124	Neponset Valley Parkway to approximately 314 feet northeasterly.	18	20	5	8	02136
Blue Hill Avenue to 569 Norfolk Street. *Wilmot Street, W.R., Private way, from near	18	2	4	7	02126	Winship Place, Bri., Private way, from 32 Winship Street to southeasterly.	22	3	9	4	02135
<ul><li>917 American Legion Highway to 50 Navarre Street.</li><li>Wilna Court, W.R., Public way, from 72</li></ul>	18	8	5	2	02136	Winship Street, Bri., Public way, from 66 Chestnut Hill Avenue to 288 Washington Street.					
Willow Street to approximately 193 feet southwesterly.	20	18	6	6	02132	1 - 59, 2 - 58 60 - 64, 61 - 63	22 21	3 13	9 9	4 4	02135 02135
<b>Wilrose Street,</b> Dor., Public way, from 17 Puritan Avenue to approximately 80 feet northwest of Westwood Street at the M.B.T.A. Railroad.						Winslow Street, H.P., from 1421 River Street to northwest of 145 Child Street. Public way, from 1421 River Street to 144 Child Street.					
Odd Even	14 15	1 1	4 3	3 3	02121 02121	Private way, from 145 Child Street to northwesterly.	18	12	5	8	02136
Wilson Park, Bri., Public way, from 1686 Commonwealth Avenue to 1688 Commonwealth Avenue.	21	12	9	4	02135	Winslow Street, Rox., Public way, from between 194 and 208 Dudley Street to opposite 80 Zeigler Street.	8	4	7	10	02119
Wilson Square, Bri. Note; see George A. Wilson Square.						Winslow Square, Rox. Note; see Commodore Winslow Square.					
<b>*Wilson Street,</b> W.R., Private way, from Austin Street to between 50 and 56 Lorne Street.	14	9	4	7	02124	Winston Road, Dor., Public way, from 138 Lucerne Street to between and opposite 20 and 50 Willowwood Street. Odd	14	12	4	7	02124
Wilton Street, Bri., Public way, from 40 Braintree Street to 391 Cambridge Street.	22	2	9	4	02134	Even <b>*Winter Place,</b> B.P., Private way, from 24	14	13	4	, 7	02124
Wilton Street, H.P., Public way, from 1448 Hyde Park Avenue to approximately 452 feet southeasterly at the Neponset River						Winter Street, B.P., Public way, from 129	3	8	2	1	02108
southeasterly at the Neponset River Reservation. *Wilton Terrace, Bri., Private way, from	18	18	5	8	02136	Tremont Street to 435 Washington Street. Odd Even	3 3	6 8	1 2	1 1	02108 02108
Wilton Street at 40 Braintree Street to southwesterly.	22	2	9	4	02134	Winter Street, Dor., Public way, from 34 Adams Street to 409 Bowdoin Street.	15	4	3	3	02103
Wiltshire Road, Bri., Public way, from 145 Chestnut Hill Avenue to 172 Foster Street. Note; the portion of Wiltshire Road, from 172 Foster Street to a point approximately 100 feet northwest of 3 Portina Road, is						Winter Street, H.P., Public way, from 9 Glenwood Avenue to Reservation Road between Hyde Park Avenue and the Neponset River.		18	5	8	02136
unconstructed, but is, part of the public way. Winborough Street, H.P., Public way, from	22	9	9	4	02135	Winthrop Lane, B.P., Public way, from 80 Arch Street to 20 Winthrop Square at	2	ŕ	1		02110
<ul><li>105 Taunton Avenue to 23 Tileston Street.</li><li>Winchester Street, B.P., Public way, from</li></ul>	18	5	5	8	02126	Devonshire Street and Otis Street. Winthrop Square, B.P., at the junction of Devonshire Street Otic Street and Winthrop	3	6	1	1	02110
between 108 and 122 Arlington Street to between 79 and 95 Broadway.	5	1	2	1	02116	Devonshire Street, Otis Street and Winthrop Lane.	3	6	1	1	02110

Street	Wd	Prec	Dist	PWI	) Zip	Street	Wd	Prec	Dist	PW	D Zip
Winthrop Street, Chsn., Public way, from 55 Main Street to 1 and 50 Monument Square. 1 - 37, 2 - 14 18 - 74, 59 - 69	2 2	1 3	1 1	1 1	02129 02129	Woodard Road, W.R., Public way, from between and opposite 55 and 71 Emmonsdale Road to 727 West Roxbury Parkway. 1 - 47, 2 - 126 53 - 125	20 20	10 14	6 6	6 6	02132 02132
Winthrop Street, Dor., Rox., Public way, from between and opposite 14 and 28 Brook Avenue to 108 Warren Street.						Woodbine Street, Rox., Public way, from 183 Blue Hill Avenue to 324 Warren Street.	20	4	7	10	02132
1 - 69, 2 - 24 40 - 70 72 - 158, 73 - 159	12 8 8	1 4 7	7 7 7	10 10 3/10	02119 02119 02119	Woodbole Avenue, Dor., Public way, from 112 Standard Street to near 17 Woodgate Street.	18	1	4	7	02126
169 - 193, 170 - 194 <b>Winthrop Street, E.B.</b> , Public way, from 34	8	5			02119	<b>Woodbourne Road,</b> W.R., Public way, from 12 Eastland Road to 30 Eastland Road.	19	7	6	2	02130
Maverick Square to opposite 32 Paris Street. Winthrop Street, H.P., Public way, from 14	1	3	1	9	02128	<b>Woodbrier Road,</b> W.R., Public way, from 2284 Centre Street to approximately 592 feet southeasterly.	20	5	6	6	02132
Central Avenue to approximately 200 feet southwesterly and after an interval, from Harvard Avenue to approximately 100 feet southwesterly. Odd	18	13	5	8	02136	Woodcliff Street, Dor., Rox., Public way, from 244 Blue Hill Avenue to approximately 214 feet southeast of 130 Howard Avenue. 1 - 71, 2 - 56	13	1	7	3	02125
Even	18	18	5	8	02136	58 - 78	13	4	, 7	3	02125
Winton Street, W.R., Public way, from 485 Beech Street to approximately 639 feet southwesterly.	18	11	5	6	02131	Wooddale Avenue, Dor., Public way, from 128 Delhi Street to 159 West Selden Street.	18	2	4	7	02126
Wirt Street, Bri., Public way, from opposite 29 Henshaw Street to 307 Washington Street.	22	3	9	4	02135	Woodfield Street, Dor., Public way, from 598 Gallivan Boulevard to 122 Minot Street.	16	9	3	7	02122
Wise Street, Rox., Public way, from 278 Centre Street to Roys Street.	10	7	6	10	02130	Woodford Street, Dor., Public way, from opposite 14 Magnolia Street to 25 Magnolia Street.	13	2	7	3	02125
Wistar Place, Chsn., Private way, from 42 Elm Street to northwesterly.	2	5	1	1	02129	Woodgate Street, Dor., Public way, from 1033 Morton Street to 107 Standard Street.	18	1	4	7	02126
Withington Street, Dor., Public way, from 44 Norfolk Street to 29 Torrey Street.	17	8	4	7	02124	Woodglen Road, H.P., Public way, from 225 Garfield Avenue to 118 Washington Street.	18	17	5	8	02136
Wolcott Court, H.P., Public way, from 1800 Hyde Park Avenue and 200 Neponset Valley Parkway at Wolcott Square to approximately 126 feet northeast of 8 Wolcott Street.	18	20	5	8	02136	Woodhaven Street, Dor., Public way, from 1505 Blue Hill Avenue to Cummins Highway between Brockton Street and Regis Road. 1 - 75	18	3	5	7	02126
Wolcott Square, H.P., at the junction of Hyde Park Avenue, Neponset Valley Parkway, Prescott Street and Wolcott Square.	18	20	5	8	02136	2 - 126, 79 - 123 <b>*Woodland Place,</b> H.P., Private way, from 65 Maple Street to southwesterly.	18 18	21 18	5 5	7 8	02126 02136
Wolcott Street, Dor., Public way, from 39 Columbia Road to between 73 and 76 Erie						<ul><li>Woodland Road, W.R., Public way, from 39 Moss Hill Road to opposite 345 Pond Street.</li></ul>	18	2	6	°	02130
Street.	14	6	4	3	02121	Woodlawn Street, W.R., Public way, from 16					
<ul><li>Wolcott Street, H.P., from 12 Wolcott Court to southeasterly.</li><li>Public way, from 12 Wolcott Court to approximately 423 feet southeasterly.</li></ul>						Hyde Park Avenue to approximately 1,067 feet southeasterly at the Forest Hills Cemetery.	11	8	6	2	02130
Private way, from the end of the public way to southeasterly.	18	20	5	8	02136	<b>Woodledge Street</b> , Dor., Public way, from 19 Cunningham Street to approximately 237 feet northerly.					
Wolfe Street, W.R., Public way, from 177 Dent Street to 614 La Grange Street.	20	12	6	6	02132	Odd Even	13 13	1 4	7 7	3 3	02125 02125
Wollaston Terrace, Dor., Public way, from 33 Jones Avenue to 112 Woodrow Avenue. Odd Even	14 14	13 10	4 4	7 7	02124 02124	Woodley Avenue, W.R., from 76 De Soto Road to 5016 Washington Street. Public way, from 5016 Washington Street to approximately 430 feet southeasterly.					
Wood Avenue, Dor., H.P., Public way, from 531 Cummins Highwy to 853 River Street.	10		_	0	00106	*Private way, from the end of the public way to 76 De Soto Road.	20	3	6	6	02132
1 - 111, 2 - 122 115 - 135 124 - 330	18 18 18	6 8 6	5 5 5	8 8 8	02126 02126 02136	Woodman Street, W.R., Public way, from 28 Custer Street to opposite 24 Jamaica Street.	11	9	6	2	02130
137 - 221 227 - 329	18 18	8 15	5 5	8 8	02136 02136	Woodmere Street, Dor., Public way, from 999 Morton Street to 31 Woodbole Avenue.	18	1	4	7	02126
Wood Street, Chsn., Public way, from 58 High Street to between 169 and 185 Main Street.	2	1	1	1	02129	<b>Woodmont Street,</b> Bri., Public way, from 35 Brooks Street to approximately 450 feet northwesterly.	22	11	9	4	02135

Street	Wd	Prec	Dist	PWI	D Zip	Street	Wd	Prec	Dist	PWI	) Zip
Woodrow Avenue, Dor., Public way, from 1132 Blue Hill Avenue to 129 Norfolk Street at New England Avenue. 1 - 23 2 - 18 20 - 112, 25 - 157 118 - 166 163 - 255, 170 - 262	17 17 14 14 14	5 7 10 13 12	4 4 4 4 4	7 7 7 7 7	02124 02124 02124 02124 02124 02124	<ul> <li>World Trade Center Avenue, S.B., from Commonwealth Pier at the World Trade Center, above Seaport Boulevard to Summer Street, opposite the Boston Convention Center near D Street.</li> <li>Note; this avenue, is under the care, control and custody of the M.P.A.</li> <li>Note; this avenue, was formerly called</li> </ul>					
<b>Woodruff Way</b> , Dor., Public way, from 66 Woodbole Avenue to approximately 900 feet southeast of near 121 Woodbole Avenue.	18	1	4	7	02126	Viaduct. <b>Worley Street,</b> W.R., from 22 Brook Farm Road to opposite 6 Dwinell Street. Public and the strength of Decise II Street to	6	1	2	5	02110
<b>*Woods Place,</b> Chsn., Private way, from 16 North Mead Street to northwesterly.	2	7	1	1	02129	Public way, from opposite 6 Dwinell Street to 710 Veterans of Foreign Wars Parkway. *Private way, from 715 Veterans of Foreign					
Woodside Avenue, W.R., Public way, from 75 Forest Hills Street to 3316 Washington Street. Odd	11	7	6	2	02130	Wars Parkway to 22 Brook Farm Road. <b>*Wormwood Street,</b> S.B., Private way, from 251 A Street to southeasterly.	20 6	17 1	6 2	6 5	02132 02210
Even	11	6	6	2	02130	Worrell Street, Dor., Public way, from 22	0	1	2	5	02210
<b>Woodstock Avenue,</b> Bri., Public way, from 225 Kelton Street to 295 Summit Avenue.	21	8	9	4	02146	Pope's Hill Street to 29 Tilesboro Street.	16	5	3	7	02122
Woodville Park, Rox., Public way, from 46 Dennis Street to approximately 320 feet	0	F	7	2	02110	<b>Worthington Street,</b> Rox., Public way, from 660 Huntington Avenue to 1605 Tremont Street.					
southeasterly. Woodville Street, Rox., Public way, from 108	8	5	7	3	02119	1 - 35, 2 - 34 40 - 52, 41 - 47	10 10	2 1	8 8	10 10	02120 02120
Blue Hill Avenue to 69 West Cottage Street. 1 - 25 2 - 46, 29 - 49	8 8	5 7	7 7	3 3	02119 02119	Wren Street, W.R., Public way, from 50 Robin Street to 14 Rutledge Street. 1 - 169, 80 - 168	20	14	6	6	02132
<b>*Woodville Terrace,</b> Rox., Private way, from 13 Woodville Street to southeasterly.	8	5	7	3	02119	2 - 78 170 - 228, 171 - 277	20 20	11 10	6 6	6 6	02132 02132
<b>Woodward Avenue,</b> Rox., Public way, from 430 Dudley Street to 105 George Street.	8	5	7	3	02119	Wrentham Street, Dor., Public way, from 597 Adams Street to 1856 Dorchester Avenue.	16	6	3	7	02124
<b>*Woodward Place,</b> S.B., Private way, from 9 Woodward Street to southeasterly.	7	6	2	5	02127	<b>*Wright Street,</b> W.R., Private way, from 70 Hawthorne Street to approximately 223 feet northeasterly and after an interval, from a					
Woodward Street, S.B., Public way, from 510 Dorchester Avenue to 361 Dorchester Street. Odd	7	6	2 2	5	02127	point approximately 102 feet southeast of 59 Sycamore Street to 59 Sycamore Street.	19	10	5	6	02131
Even	7	5	2	5	02127	<b>*Wright's Court,</b> S.B., Private way, from 279 Athens Street to 354 West Broadway.	6	3	2	5	02127
<b>Woodward Park Street,</b> Dor., Public way, from opposite 28 Folsom Street to 58 Howard Ave.	13	2	7	3	02125	Wycliff Avenue, W.R., Public way, from 202 Baker Street to opposite 91 Gardner Street.	20	5	6	6	02132
Woodworth Street, Dor., Public way, from 57 Redfield Street to opposite 59 Walnut Street.	16	10	3	7	02122	*Wyman Place, Rox., Private way, from 284 Centre Street to 13 Chestnut Avenue. Note; this place, runs parallel, with Chestnut					
<b>Woolsey Square,</b> W.R., Public way, from near 13 Gordon Street to near 131 Green Street.	19	6	6	2	02130	Avenue.	10	7	7	2	02130
Woolson Street, Dor., Public way, from near 1222 Blue Hill Avenue to 465 Norfolk Street.	14	5	4	7	02126	Wyman Street, Rox., Public way, from 340 Centre Street to 137 Lamartine Street. 1 - 87, 2 - 90	10	9	6	2	02130
Worcester Square, B.P., Public way, from 797 Harrison Avenue to 1672 Washington Street.	8	2	2	1	02118	91 - 101, 92 - 100 Wyola Place, Dor., Public way, from 247	19	4	6	2	02130
<b>Worcester Street,</b> B.P., Public way, from 534 Columbus Avenue to 1679 Washington Street.	0	2	7	1	02119	Columbia Road to Vaughan Avenue. <b>Wyoming Street,</b> Rox., Public way, from 120	14	1	4	3	02121
1 - 101, 2 - 100 105 - 159, 106 - 158	9 4	2 4	7 7	1 1	02118 02118	Humboldt Avenue to 493 Warren Street.	12	2	7	10	02121
<b>Wordsworth Street,</b> E.B., Public way, from opposite 167 Coleridge Street to opposite 150 William F. McClellan Highway.						Wyvern Street, W.R., Public way, from between 348 and 362 Hyde Park Avenue to 62 Neponset Avenue.	19	12	6	2	02131
<b>Note;</b> the portion of Wordsworth Street, from between 158 and 175 Wordsworth Street, is called the Charles Ernest Andrews Footbridge.						*Yale Terrace, W.R., Private way, from Forest Hills Avenue to 113 Morton Street. 1 - 39, 2 - 60 45 - 55	11 19	8 7	5 6	2 2	02130 02130
1 - 111, 2 - 110 112 - 186, 113 - 189	1 1	11 12	1 1	9 9	02128 02128	Yarmouth Street, B.P., Public way, from Carleton Street to 357 Columbus Avenue.	4	2	2	1	02116

Street	Wd	Prec	Dist	PW	D Zip	Street	Wd	Prec	Dist	PW	D Zip
<b>York Street,</b> Dor., Public way, from 112 Glenway Street to 61 Greenwood Street.	14	2	4	3	02121	*Zamora Court, W.R., Private way, from 28 Zamora Street to approximately 190 feet	10	0		2	00100
<b>Yorktown Street,</b> W.R., Public way, from opposite 562 La Grange Street to opposite 58 Potomac Street.	20	12	6	6	02132	southwesterly. Zamora Street, W.R., Public way, from 14 Castleton Street to 59 Perkins Street.	10 10	9 9	6 6	2 2	02130 02130
*Young's Road, Dor., Private way, from 20 Regis Road to northwesterly at the M.B.T.A. Railroad.	18	21	5	7	02126	<b>Zeigler Street,</b> Rox., Public way, from 43 Dearborn Street to 38 Warren Street. 1 - 31, 2 - 34 35 - 139, 36 - 144	9 8	5 4	7 7	10 10	02119 02119
<ul> <li>*Yuill Circle, H.P., Private way, from 206 Neponset Valley Parkway to 214 Neponset Valley Parkway.</li> <li>Yuletide Road, Dor., H.P., Public way, from</li> </ul>	19	20	5	8	02136	Zeller Street, W.R., Public way, from 95 Selwyn Street to approximately 764 feet northwesterly.	20	1	5	6	02131
201 Hebron Street to 20 Seminole Street.	18	6	5	8	02126	Zwiercan Way, S.B. Note; see Al Zwiercan Way.					